## History of Idaho / by Leonard J. Arrington.

Arrington, Leonard J. Moscow [Idaho] : University of Idaho Press ; 1994.

http://hdl.handle.net/2027/mdp.39015032840459



# www.hathitrust.org

#### Creative Commons Attribution-NonCommercial-ShareAlike

http://www.hathitrust.org/access\_use#cc-by-nc-sa

This work is protected by copyright law (which includes certain exceptions to the rights of the copyright holder that users may make, such as fair use where applicable under U.S. law), but made available under a Creative Commons Attribution-NonCommercial-ShareAlike license. You must attribute this work in the manner specified by the author or licensor (but not in any way that suggests that they endorse you or your use of the work). This work may be copied, distributed, displayed, and performed - and derivative works based upon it - but for non-commercial purposes only. If you alter, transform, or build upon this work, you may distribute the resulting work only under the same or similar license to this one. For details, see the full license deed at http://creativecommons.org/licenses/by-nc-sa/3.0/.

Digitized by Google







Digitized by Google



Generated on 2013-11-19 17:39 GMT / http://hdl.handle.net/2027/mdp.39015032840459 Creative Commons Attribution-NonCommercial-ShareAlike / http://www.hathitrust.org/access\_use#cc-by-nc-sa


.

Digitized by Google

Digitized by Google

# HISTORY OF IDAHO

Digitized by Google



Digitized by Google

History Idaho

Volume 1

ΒY

LEONARD J. ARRINGTON

UNIVERSITY OF IDAHO PRESS MOSCOW

IDAHO STATE HISTORICAL SOCIETY BOISE

1994

Digitized by Google

9rud F 746 .A751 1994 v.1

Most of the illustrations used in this history are from the archival collection of the Idaho State Historical Society's Library and Archives in Boise (denoted ISHS) and the Special Collections of the University of Idaho Library in Moscow (denoted UIL). The Clarence Bisbee photos at ISHS are particularly valuable in illustrating the way of life of pioneer settlers in south-central Idaho. Photos from the Archives of The Church of Jesus Christ of Latter-day Saints in Salt Lake City are denoted LDS Church Archives. Those from the Utah State Historical Society Library in Salt Lake City are denoted USHS. Other sources are given in full. Where applicable, the identifying numbers of the photographs are supplied.

Frontispiece: Little Redfish Lake, Idaho. Photo by David Stoecklein.

Copyright © 1994 University of Idaho Press Printed in the United States of America All rights reserved

The *History of Idaho* is published by the Idaho State Historical Society and the University of Idaho Press. The research, writing, and publication were funded by an appropriation from the Second Regular Session of the Idaho

Centennial Legislature.

Maps by Allan Jokisaari

Cover: Rand McNally's Indexed Atlas of the World [Idaho], © 1895. Courtesy of Special Collections, University of Idaho Library, Moscow, Idaho. 97 96 95 94 93 5 4 3 2 1

Library of Congress Cataloging-in-Publication Data

Arrington, Leonard J. History of Idaho / by Leonard J. Arrington.

p. cm. Includes bibliographical references and index. ISBN 0-89301-164-9 1. Idaho—History. I. Title. F746.A75 1994 979.6—dc20 92-36968 CIP

Digitized by Google

#### TO MY PARENTS

N. W. and Edna Corn Arrington Pioneer Settlers in Twin Falls County and to Merle Wells Superb Idaho State Historian

Digitized by Google

Digitized by Google

# CONTENTS

# Volume 1

FOREWORD

xi

PREFACE AND ACKNOWLEDGMENTS xv

CHAPTER ONE Idaho's Natural Setting: The Geology and the Beauty 1

CHAPTER TWO Idaho's Earliest Residents: The Big-Game Hunters 23

> **CHAPTER THREE** Idaho's Native Americans 37

Digitized by Google

CHAPTER FOUR The First Explorers: Lewis and Clark 65

CHAPTER FIVE Fur Traders and Early Explorers

87

CHAPTER SIX The Missionaries

121

CHAPTER SEVEN Emigrant Trails 141

CHAPTER EIGHT The Salmon River Mission 165

CHAPTER NINE The Gold Rush in the Early 1860s 183

CHAPTER TEN The Creation of Idaho Territory 209

CHAPTER ELEVEN Quartz Mines, Stamp Mills, and Chinese Miners 231

CHAPTER TWELVE Early Latter-day Saint Settlers: Mormon Farm Villages 259

Digitized by Google

#### CONTENTS

CHAPTER THIRTEEN Economic and Political Trials and Indian Conflicts 285

> CHAPTER FOURTEEN Railways and New Settlements

> > 313

CHAPTER FIFTEEN The Lead-Silver Mining Rush of the 1880s 345

CHAPTER SIXTEEN Sectional and Factional Contention 367

CHAPTER SEVENTEEN Idaho's Nineteenth-Century Towns and Villages 385

> CHAPTER EIGHTEEN Statehood 419

CHAPTER NINETEEN Depression, Silver Politics, and Violence 449

CHAPTER TWENTY The Amazing Growth of Agriculture and Forest Industries 471

> NOTES 513 INDEX 533

Digitized by Google

ix

MAPS
Idaho
3
Early Indian Groups 42
Lewis and Clark in Idaho 69
Historic Trails 154
Idaho Mines 185
Idaho Territory 212
Indian Battles 301
Railroads 317
Irrigated Farmland 483

Digitized by Google

## FOREWORD

IN RESPONSE to widespread public interest in events surrounding Idaho's statehood centennial celebration in 1990, a group of leaders in the Idaho legislature called upon the state's most distinguished senior historian—Leonard Arrington, a native of Twin Falls with over half a century of scholarly experience—to prepare a definitive and complete history of Idaho for its citizens.

Such an undertaking would have been nearly impossible until relatively recently. Nothing approaching an adequate investigation of many fascinating aspects of Idaho's history had provided information essential to a true survey of that history. While many more scholarly accounts of specific topics still need to be written, enough has now been published to enable a competent historian to undertake the assignment given by the legislature.

Leonard Arrington is far more than competent to complete this ambitious project. Trained in both history and economics,

xi



and a specialist in western history, he has himself previously investigated a remarkably wide spectrum of Idaho's heritage. His interests encompass—among others—mining, religious, social, and business history. Such broad interests have made possible an equally broadly based interpretation of Idaho's long history before statehood as well as the century we have recently celebrated.

Arrington's own experience encompasses nearly three quarters of Idaho statehood, which gives him an especially valuable perspective. Historians who study their own time take special care to employ proper scholarly methods that they would use in studying any era; but they can also understand and articulate concepts and assumptions that their contemporary citizens take for granted. Later generations of scholars may introduce new varieties of analysis and can use information that becomes available in subsequent years, but they also encounter problems as they try to comprehend the context of bygone eras. In this study, Arrington provides a contemporary understanding of our institutions that will serve future generations as well as present readers.

Many thousands of pages could be filled with a complete account of Idaho's past. Complex issues and situations could be explained in lengthy chapters that could create more confusion than enlightenment. Arrington's study offers a healthy balance between oversimplification and excessive detail. In it, an Idahoan who was raised on an irrigated tract typical of southern Idaho's Snake River Plain and who is a graduate of the state university in northern Idaho does justice to both sections of his native state. His understanding of life throughout the state is a significant contribution to this book's merit.

In the next decades, a substantial—and, happily, growing number of Idaho historians will continue to explore many important aspects of Idaho's history. Their future work will support

Original from UNIVERSITY OF MICHIGAN

xii

later enterprises of this kind, as their past research and writing have supported Arrington's work. Idahoans are fortunate to have this excellent appraisal of their state's achievement to initiate a new era in its rich heritage.

Merle W. Wells Boise, Idaho August 1992

Digitized by Google

Digitized by Google

# PREFACE AND ACKNOWLEDGMENTS

IN MANY WAYS Idaho is four states. The northern section is part of the Inland Empire centered on Spokane, Washington, only sixteen miles from the Idaho border. Southwestern Idaho, focused on Boise, the state capital, includes an agricultural and industrial area reaching into eastern Oregon. Southeastern Idaho is usually regarded as part of the Mormon culture region centered in Salt Lake City, Utah, one hundred miles south of the Idaho border. South-central Idaho owes no particular allegiance to any of the other three or to any outside cultural center; its residents are independent farmers and business people who help hold the state together and strengthen its unity.

The state's economic and cultural diversity is partly a product of its contrasting geography. The north touches the borders of Canada, and the south includes the northern edge of Utah's temperate Cache Valley. In the southwest corner an arid plain edges the Nevada desert, while in the east the famed Tetons in the high Rockies dominate the landscape. The central west is in

xv



the Columbia Plateau region, the southeast in the Basin and Range region. Part of the state harvests crops under ample rainfall; other sections record less than five inches of moisture a year. In altitude the state reaches fingers of the Rockies that include the towering Bitterroot Mountains and Continental Divide along the Montana border and plummets to Lewiston, a little over one hundred miles to the west, only 738 feet above sea level. Parts of the state rest at times under eight feet of snow; others lie bare all winter.

Idaho contrasts its huge semiarid plains with an enormous body of running water. Caves hold cavities of boiling water and massive mountains with towering trees are covered with snow in winter. With its basalt benches, deep canyons, lofty mountain peaks, immense forests, and vast stretches of sagebrush plain, Idaho is the last remaining wilderness state in the "lower 48." The state is dotted with thousands of small irrigated farms; the major metropolitan region includes 205,000 persons, a fifth of the population.

For many years the United States could not make up its mind about this large inland area. It was included in the British Northwest until 1820, when it became part of the Oregon Country. In 1848 it was recognized as a piece of Oregon Territory, and in 1853 the northern half was inserted in newly created Washington Territory. When Oregon became a state in 1859, the entire area and parts of western Wyoming and Montana were absorbed in Washington Territory. But in 1863, when the difficulties of transportation made it impossible to govern the region from Olympia, Idaho was declared a separate territory that included all of present-day Montana and nearly all of present-day Wyoming. Not until 1868 did Idaho Territory emerge with its present state boundaries.

This land of spectacular diversity and brilliant contrasts has occupied a strategic position in the interior Northwest. All direct lines of communication from the northern plains to Pacific Northwest ports cross Idaho. The Snake River Plain has furnished transportation routes for Pacific-bound travelers in a region filled with mountain barriers. Idaho has fostered cultural interchange between peoples of the Great Basin desert to the south and the forest and plateau inhabitants of the Columbia Basin to the north and west, between British fur traders from the north and the American trappers headquartered in St. Louis whom they confronted. Mormon farmers moving out of Utah into Idaho encountered non-Mormon miners and stockmen who were originally from Texas, Missouri, and Nebraska. Idaho has always had a cultural diversity rivaling the area's geographical differences.

Nevertheless, the peoples of Idaho have adjusted to these divers tugs and pulls, and a resolute citizen loyalty to the state has emerged. Idahoans enjoy their historical uniqueness. Revelations of the theft of the entire territorial treasury, of the abandonment of the territory by all of the executive branch, of the fact that even the name of the state was invented—all of these and the other distinctive stories of Idaho history are taken in stride. Indeed, Idahoans take pride in their singularity—their unique blend of conservatism and progressivism, their free-wheeling democracy, and their deep commitment to traditional values. The motto of Idaho is "Esto Perpetua"—may it be forever. As one who was born, reared, and educated in Idaho and knows from experience the attachment native Idahoans have to their state, I have been glad for this opportunity of reviewing its history.

During Idaho's Centennial Year the Idaho Legislature passed a measure approved by Governor Cecil Andrus commissioning me to write a centennial history. Senator Laird Noh of Twin Falls County, sponsor of the bill, has been especially helpful in assisting with the arrangements to complete the history.

As specified by legislators with whom I have talked, I have written this book for the general reader. In this spirit I have restricted reference notes to quotations and the sources of information for which there is some controversy. For the benefit of serious students, I have listed the monographic literature as well as the principal sources relied upon for each chapter. For some chapters I have depended rather heavily on one or two sources, clearly evident in my statement on sources. Because of the need to keep the book to a manageable length, I have had to omit many fascinating aspects of Idaho history. Where there has been little previous research, I am perhaps more silent than I ought to be. I regret that many occurrences important to some readers have been more scantily treated than I would have liked. I have not included everyone's grandfather or grandmother, nor every community, nor every happening to satisfy all.

Fortunately, most of the surviving primary documents relating to Idaho history—the early newspapers, diaries, letters, memoirs, and personal histories—have already been intensively studied. Several informative *Stories of Idaho* have been written for students in Idaho schools; professors and students at the state's colleges and universities have written theses, dissertations, and papers on many aspects of our history; and hundreds of well-researched articles have appeared in *Idaho Yesterdays*, *Pacific Northwest Quarterly*, and other publications. I have made use of all of these, and I have acknowledged those that were particularly helpful in the list of sources for each chapter. This volume owes much to the work of other scholars.

In addition to such early historians as H. H. Bancroft, John Hailey, William J. McConnell, Hiram T. French, Cornelius J. Brosnan (a professor at the University of Idaho when I was a student there), James H. Hawley, Byron Defenbach, and Thomas C. Donaldson, I am indebted to many contemporary historians. Merle Wells, long-time Idaho State Historian and friend, made available copies of materials he has written and suggested outlines and bibliographical material. He has read the entire

#### PREFACE

manuscript, chapter by chapter, and made helpful comments. So have Davis Bitton, my friend of many years and an Idahoborn historian now at the University of Utah, and Heidi Swinton, a Salt Lake City researcher, editor, and friend. Their help has been indispensable. Jack Peterson, formerly director of the Idaho Mining Association and a former student of mine, has helped with some of the chapters. Carlos Schwantes, a brilliant young historian at the University of Idaho, has been generous in furnishing me bibliographical and other materials he has written and has contributed comments on the manuscript. F. Ross Peterson, also a former student, native of Montpelier, and author of Idaho's bicentennial history, shared the many insights that came from his study of Idaho history. His expert help on the last chapter is particularly appreciated. Clark Spence, raised in Glenns Ferry and distinguished professor of western history at the University of Illinois, and Richard W. Etulain, graduate of the Northwest Nazarene College, former professor of history at Idaho State University, and now director of the Center for the American West at the University of New Mexico, have both read the manuscript and made valuable suggestions. Dean Robert Sims, Gwynn (Glenn) Barrett, and Hugh Lovin at Boise State University; Ron Hatzenbuehler at Idaho State University; Larry Coates at Ricks College; Louis Clements in Rexburg; Jeff Simmonds and his staff at Utah State University; and my brother Ken Arrington of Twin Falls have all been helpful, and I thank them. None of them, however, should be held responsible for anything I have written or for my own inadequacies.

The Idaho State Historical Society has handled the administrative chores connected with this project with dispatch. I am grateful to David Crowder, former director, and Ken Swanson, acting director, for their encouragement and help. I am especially indebted to Judith Austin, editor, for her careful and constructive editing. She has saved me from egregious errors. I also thank the University of Idaho Press and its director, Peggy Pace, for their excellence in design, production, and marketing, and Doug Easton for his indexing. The Society and Press and other readers have given me confidence in referring to Idaho's diverse people in ways that are both politically correct and historically authentic. One will find here tribal names, Indian, Native American, and early American, and also Negro, black, Afro-American, and African American. I hope readers will be patient with my attempts to show respect and yet be historically responsible.

Not everybody may agree, but throughout the book I have regarded as Idahoans persons who were born here, even if they moved away when young; people who were born elsewhere but came to Idaho; people who have lived here for extensive periods even though they may have been born elsewhere and moved away after a sojourn here. It may not be fitting to say "Once an Idahoan always an Idahoan," but I am confident that readers of this history will be interested in their compatriots who have shared life in the Gem State, even for a brief period.

My greatest indebtedness is to my precious wife, Harriet, who volunteered to suspend her own research and writing projects for a year and one-half in order to enter my manually typewritten drafts into her computer, thus providing up-to-date working chapters at each stage of the preparation of the final manuscript. Her cooperation was essential in completing the project ahead of schedule.

Leonard J. Arrington Twin Falls, Idaho 3 July 1991

Creative Commons Attribution-NonCommercial-ShareAlike / http://www.hathitrust.org/access\_use#cc-by-nc-sa Generated on 2013-11-19 17:39 GMT / http://hdl.handle.net/2027/mdp.39015032840459

Digitized by Google

# CHAPTER ONE

# Idaho's Natural Setting: The Geology and the Beauty

o Ernest Hemingway, Pulitzer Prize-winning author and seasonal resident of Ketchum for twenty-five years, Idaho was "unspoiled." Looking back on a high switchback on the snaky Old Summit road above the River of No Return, Hemingway said softly, "You'd have to come from a test tube and think like a machine not to engrave all of this in your head so that you never lose it."<sup>1</sup>

He thought it had an "indescribably different look about it, a bit of Spain in this hemisphere." In a 1959 letter to a friend he applauded his setting.

You would love the high open valleys—beautiful streams with trout and some with salmon in the spring. There are duck and geese along all the streams and yesterday we hunted along small streams in the lava rock with watercress in them. The duck jumping so high and fast. Very nice people live here in the valleys. The farmers and the ranchers.

1



Hemingway loved the warm sun of summer and the high mountain meadows, the trails through the timber and the sudden clear blue of the lakes. He loved the hills when the snow came. Best of all he loved the fall. No wonder that he wrote a tribute at the death of an Idaho hunting pal that appropriately is carved on his own stone memorial, in a lovely grove of aspen and willow overlooking Trail Creek near Sun Valley:

Best of all he loved the fall The leaves yellow on the cottonwoods Leaves floating on the trout streams And above the hills The high blue windless skies ... now he will be a part of them Forever.

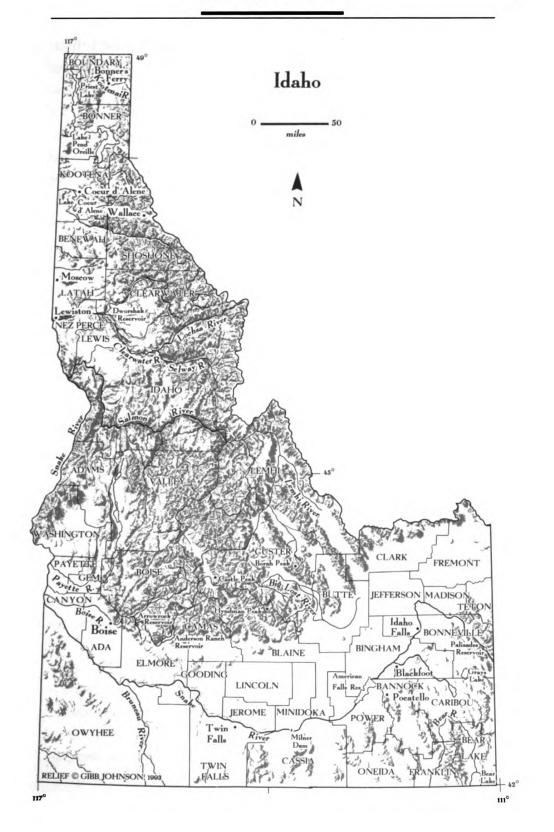
His was the Idaho of today formed by millions of years of geologic activity. Comparable in size to Great Britain, Idaho has about one million residents spread across the state in moderatesized communities. It is a harsh but beautiful land that has molded the lives of its people. Steep mountains cut by racing rivers, lava beds and lakes—two thousand of them with names and thousands more without—vast forests and fertile farms in the river valleys are all part of Idaho today.

#### GEOLOGIC HISTORY

For millions of years, much of ancient Idaho was part of a seaway that rose and fell with alterations in the earth's atmosphere. Small sponge-like creatures floated over the sandy flats, and worms crawled through the mud near the shores. Shelled creatures began to emerge, and their shells eventually formed the limestone in our landscape.

More than 220 million years ago, the inner heat broke through the earth's surface and the Seven Devils Volcanoes in

2



Digitized by Google

Original from UNIVERSITY OF MICHIGAN 3

western Idaho arose—peaks in a semicircle that reached thousands of feet into the sky. The surrounding seas (not our present seas) swarmed with animals—corals, sponges, sea anemones, armored shellfish, mollusks, lumpy sea urchins, starfish, and trilobites. Low mossy plants offered nutriment, and tall fern-like trees matured with no growth rings, suggesting there were no winters and no droughts. In the forests, over time, innumerable insects came to live. The luscious plants and swarming bugs were tempting fare to evolving amphibians on the ancient shores west of Sun Valley.

Most of the area was above sea level. For perhaps 100 million years, it was a land of hills, low mountains, and wide lowlands. Mountains had risen in the west and cut off much of the rainfall, but forests still grew, streams still eroded the hills, and sand and silt were dumped into the basins. A stark contrast is today's landscape, as more than half the state looms up 5,000 to 10,000 feet.

About 100 million years ago heat began to rise from within the earth's core and throughout most of western Idaho the older rocks melted, becoming the granite that forms the state's mountains and wilderness. Many of Idaho's ore deposits were born at this time. Hot fluids carried gold and silver, lead and zinc, and many other metals that were deposited in cracks to form veins as the fluids cooled.<sup>2</sup> But streams destroyed most of these primitive Rocky Mountains, and soon (by geologic time) only low hills rose above valleys filled with the debris from the mountains. Much of Idaho was gradually flooded by a sea that spread in from the Arctic Ocean and the Gulf of Mexico.

About 75 million years ago the earth's crust was squeezed, accumulated strata folded into colossal wrinkles, the lands rose on a grand scale, and towering new chains of mountains arose. Forests of sequoia and cypress and thickets of cedar and juniper grew. Grasses and lilies evolved, and broadleaved trees became common.

Digitized by Google

Dinosaurs exercised supremacy. Although no dinosaur fossils have been located in Idaho, they flourished in every environment represented in the region, from desert to swamp. Pterodactyls glided over the lakes, the immense Diplodocus moved halfsubmerged in the weedy sloughs, and the savage carnivore, Tyrannosaurus, ranged through the valleys terrorizing everything in its path.

About 70 million years ago mammals appeared and the scenery began to be sculptured to its present form. The mountains were still very high, but frost and streams wasted them away and the debris spread again in the valleys. The climate became almost tropical. At first the mammals were miniature: horses were smaller than hunting dogs, camels the size of jackrabbits, and rhinos about as big as sheep. Tree-living animals populated the forests and ate fruits, nuts, insects, and birds' eggs. Beavers and muskrats lived in the wetlands, and bears dominated the cool regions. Flying squirrels glided through the air, and seals, dolphins, and whales swam in the oceans west of Idaho.

This idyllic era was interrupted several times when volcanoes erupted. The earth trembled, and molten lava spread over eastern Idaho and the Yellowstone country. Forests were buried. Then something happened to cool the climate of the whole world. The fig and breadfruit trees that once had flourished in the warm climate disappeared. Grasses took over the plains, while evergreens, poplar, and alder grew on the silts. As the coolness continued, the mammals declined. No longer did the elephant-sized Uintatherium roam Idaho, nor the giant peccary eat the acorns. One sort of mammal prospered, though—the primates, small forest-dwellers, with improved vision and minds.

About a million years ago the climate of Idaho—and the rest of the world—became much cooler. Several times ice gathered in the mountains; glaciers formed, moved sluggishly down the valleys, and then melted away. The glaciers transported and dumped massive boulders and bodies of gravel, sand, and clay that were eroded from the steep mountain valleys. In the wetter times the streams spread gravel down the valleys and far out onto the plains. Lakes formed where lavas dammed streams, and then more lava spilled out and displaced the lakes.<sup>3</sup>

Particularly impressive creatures in Idaho during the ice age were the mammoths and mastodons, huge, hairy elephant-like mammals with rigid molars. Judging by the number of their teeth found in the bottomlands, herds of them grazed in Idaho's wet bottoms, using their trunks to pluck bunches of tall grass and stuff it in their mouths. They were joined by giant bison and sloths.

In northern Idaho, the ice may have been four or five thousand feet thick in the area around Sandpoint. The Sawtooths cradled vast snowfields. Because of heavy rains and snow the streams of Idaho carried enormous amounts of water, and large lakes formed in the closed basins. They spilled out to cause two spectacular floods, the Spokane Floods and the Lake Bonneville Flood, within the past 20,000 years.

The Spokane Floods-there were actually several as the ice advanced and retreated-were caused by an immense glacial dam that blocked Clark Fork Valley, where the mouth of the river opens into Lake Pend Oreille. This ice dam towered several thousand feet above the valley floor. Massive Lake Missoula behind the dam covered about 3,000 square miles in western Montana, with a small projection into present-day northeastern Idaho. The lake did not extend farther into Idaho because Idaho's two-thousand-foot Cabinet Gorge was so close to the Montana boundary. Eventually, as water from thawing glaciers, rain, and melting snow of nearby mountains flowed into the lake, the water began to overflow the glacial block. The glacier, weakened by spilling water, collapsed and the immense body of water rushed pell-mell toward the Columbia Plateau. From there it flowed west and southwest across the Rathdrum Prairie, down the Spokane Valley to the Columbia Gorge, and on to the Pacific Ocean. The volume of water was more than existing river valleys could handle. It ripped apart existing channels and cut into the basalt bedrock. Some of it splashed back up the Snake River in a mighty surge above Lewiston. The powerful current carved canyons and moved land mass, blocking river valleys to create Lake Coeur d'Alene and Priest Lake in Idaho and Liberty Lake in northern Washington. Geologists have found evidence of seven separate cycles of lake formation, ice-dam failure, and flooding.

The other large flood was that from ancient Lake Bonneville, a deep fresh-water lake unrelated to ice dams. During the wet glacial stage, it covered more than 20,000 square miles of land in northern and central Utah, eastern Nevada, and southern Idaho. The lake was deep; today's downtown Salt Lake City was under 1,200 feet of water. Prehistoric residents of Idaho, Utah, and Nevada may have camped on its shores; ancient utensils have been found on the slopes of the high mountain peaks that towered above the lake.

About 14,500 B.C., Lake Bonneville overflowed its banks at Red Rock Pass south of Pocatello. Billions of gallons of water in the top 300 feet of the lake rushed with unbelievable force northward and down Marsh Creek and Portneuf River canyons, tumbled into the Snake River at Pocatello, roared across the Snake River Plain toward Oregon, tore away soil and basalt above the level of Shoshone Falls, and created the deep canyons in the northern part of Magic Valley, extending on westward. Eugene Walker points out: "The rushing waters moved boulders as big as cottages and dropped them helter-skelter where the current slackened. Small boulders were rolled far downstream and became well-rounded, like large melons."<sup>4</sup>

As Lake Bonneville drained, and then dried up to the level of the present-day Great Salt Lake, the flow in the Snake River slowly receded to modern levels, leaving high, abrupt walls of rock on each side of the dwindling river. Among the first to profit from the canyon were cliff swallows that made their nests in rock crevices of the walls and eagles that bred on the surviving pinnacles of rock adjacent to the stream. Prehistoric hunters made homes in caves and rock shelters near the edge of the surviving river, living primarily on Snake River fish—including sturgeon and salmon that came up from the ocean to spawn.

A description of Idaho's natural environment requires a catalogue-like treatment that seems to be unavoidable. It is, however, essential to an understanding of the state and its history.

## IDAHO'S NATURAL ENVIRONMENT

The winds, waters, and volcanoes that Idaho inherited from its ancient past fashioned a diverse terrain of mountains, canyons, rivers, lakes, and sagebrush deserts. Much of Idaho is remote country where mountain ranges are tangled into mazes and where rivers run every way but east. Meriwether Lewis and William Clark in 1805–6 first mapped the region while searching for a Northwest passage—a usable all-water route from the Atlantic to the Pacific. They thought they had found such a passageway, only to be disappointed.

Idaho falls into three distinct natural regions: the north and northeast belong to the Rocky Mountain region, the south and southwest to the Columbia Plateau, and the southeast to the Great Basin. Most of Idaho's mountain ranges are a central part of the Rockies that extend from Alaska to Mexico, and Idaho has more mountain ranges than does any other Rocky Mountain state. In the north are the Bitterroot, Clearwater, Coeur d'Alene, and Palouse. The Bitterroot Range, the longest mountain range in Idaho, forms almost all of the Idaho-Montana border. Its deep canyons and snowy peaks seemed impassable to explorers and trappers until they found the Lolo Pass, used for generations by the Nez Perce. The land is a traditional wilderness area where bighorn sheep, mountain goats, elk, and deer roam. The adjacent Clearwater Mountains are well watered and rarely exceed 8,000 feet, offering plentiful timber and abundant minerals.

The highest mountains in Idaho are found in the Lost River Range of central Idaho. Except for a few passes they have an elevation of more than 10,000 feet and include Idaho's two tallest peaks: Mount Borah (12,622), which was once three miles under water (coral limestone can be found on the top), and Leatherman Peak (12,230). Diamond Peak in the Lemhi Range at 12,197 is not far behind. Mount Hyndman (12,078), Idaho's next tallest named peak, is near Hailey.

Central Idaho's Salmon River Mountains, the most important range after the Bitterroots, contain the large Idaho Primitive Area and the Bighorn Crags, one of the most rugged mountainous areas in the nation. The range also contains Castle Peak (11,830 feet) and the White Cloud peaks. The other large range in Central Idaho is the Sawtooths, just south of the Salmon River Range. To the east of the Salmon River and south of the Bitterroots are the Beaverhead Mountains, forming the southern part of the boundary with Montana. On the western edge of the region lie the Seven Devils, near the Oregon border; the Smoky and Boise ranges lie south of the Sawtooths; the White Knob, south of the Lost River.

The isolated Owyhee Mountains of southwestern Idaho include 11,000 square miles of high desert, lava, and sandstone. In southeastern Idaho are, from north to south, the Henry's Lake, Centennial, Big Hole, Snake River, Caribou, and Blackfoot ranges and, from east to west at the bottom end of the state, the Bear River, Portneuf, Malad, Blue Springs, Deep Creek, and Sublette ranges.

Nearly all of Idaho's extensive mountain land belongs to the federal government and is maintained in its primitive condition. Over 10 million acres of this Forest Service land are still without roads, more than in any other state except Alaska. Because these mountains are rich in forest and mineral resources, they are the subject of endless debate between persons who want their resources used to build the economy and those who want their beauty left undisturbed.

## IDAHO'S MAJOR RIVERS AND LAKES

Because so much of the state is mountainous-one person has counted eighty-one separately named ranges—the state has many rivers, creeks, and lakes. Several major river systems cross the state and two large rivers are contained completely within it. The single most unifying geographical feature is the Snake River, which has its source in the mountains of Yellowstone National Park and meanders west to the Oregon border and then north through Hells Canyon, is joined by the Salmon, and then rolls on to Lewiston, where the Clearwater enters, and heads west to join the Columbia River. The river is more than 1,000 miles long and drains more than 100,000 square miles of country. By the time it empties into the Columbia it carries 40 million acre-feet of water and has dropped more than 7,000 feet in elevation. The five major cities of Idaho are located on the Snake or its tributaries. A dozen or more dams have been constructed along its course to provide irrigation water and hydroelectric power for thousands of farms and homes and most of Idaho's industries. Two-thirds of the population of Idaho live in the fertile Snake River Valley. Because of the fall in elevation the Snake has deep canyon gorges and several important waterfalls, including the spectacular Shoshone Falls, 212 feet high-52 feet higher than Niagara-near the present-day city of Twin Falls. Snake River water that is captured in reservoirs or flows on to the ocean comes, not from rainfall, but from the snow that accumulates on the vast peaks of Idaho's mountains. The fragile environment of the semiarid Snake River Plain is revealed by

shifting sand dunes near St. Anthony, Bruneau, and Weiser.

The untamed and imposing Salmon River—"River of No Return"—winds 425 miles through the mountains of central Idaho, its canyon gorge deeper than the Grand Canyon of the Colorado. It flows through the Sawtooth Wilderness Area and finally joins the Snake about fifty miles south of Lewiston. A spawning stream for Pacific salmon, it is one of the longest and most rugged rivers lying wholly within one state.

A second major river system lying entirely within the state is the Clearwater of northern Idaho, which is fed by streams from the Bitterroots. Not as wild as the Salmon, the Clearwater was used as a passageway by explorers and trappers, and later by miners and loggers.

Far to the south is the Bear River, 300 miles long, which originates in Utah's Uinta Mountains, winds back and forth north to Wyoming, back to Utah, back to Wyoming, and then enters Idaho. It moves north (staying south of the tributaries of the Snake) and then back southwest, to where it enters Utah and deposits its water in the Great Salt Lake. Early trappers found beaver along the Bear. The Oregon and California trails entered Idaho with the Bear River and followed it for a considerable distance.

Major rivers in northern Idaho include the Kootenai and Pend Oreille, which flow into the Columbia; the Clark Fork, which flows into Lake Pend Oreille; and the Saint Maries, Saint Joe (St. Joe), and Coeur d'Alene, which flow into Coeur d'Alene Lake. The Spokane River carries the waters of Coeur d'Alene Lake to the Columbia. The Boise, Payette, and Weiser flow into the Snake in southwestern Idaho as it forms the Oregon border, and there are many shorter tributaries of the Snake in southern Idaho.

Idaho has more than 2,000 lakes, most of them in high alpine valleys. The largest in the state is Lake Pend Oreille, in the northern Panhandle, with a surface area of 180 square miles. Farther north is Priest Lake, early a heavily used trapper area. A few miles south of Pend Oreille are Hayden Lake and Coeur d'Alene Lake, both popular resort areas. Surrounded by forested mountains, all of these lakes are in spectacular settings.

Payette Lake in central Idaho north of Boise is a source of summer recreation. Farther east, in the Sawtooth National Recreation Area, Redfish, Stanley, and Alturas lakes fulfill the same role. In northeastern Idaho, only fifteen miles from Yellowstone, is Henry's Lake, a favorite trapper hangout and troutfishing lake. Farther south is turquoise Bear Lake, half in Idaho and half in Utah. Some of the state's large lakes are man-made reservoirs: Palisades Lake, near the Wyoming line; American Falls Reservoir on the Snake; and Blackfoot, Anderson Ranch, Arrowrock, Lucky Peak, Cascade, and Dworshak Dam reservoirs, all used for fishing and recreation and in some cases for hydropower generation.

#### THE NATURAL WONDERS OF IDAHO

Idaho is an outdoor paradise. It possesses glacial valleys, unusual landforms, mysterious caves, and magnificent scenery. Hells Canyon, through which the Snake River flows on the Oregon border, is the deepest canyon in North America—at one spot it is 7,900 feet from the top to the river below—and one of the narrowest. Historical novels have been set in the canyon, and it is frequently the focus of environmental disputes.

Craters of the Moon, a National Monument for whom some are seeking National Park status, is a lava bed where astronauts trained before going to the moon for the first time. The monument covers 47,210 acres in Central Idaho.

Two sites in south-central Idaho are called City of Rocks. The one at Gooding is made up of shale and sandstone formations that resemble a beautifully colored city; that in Cassia County is the result of erosion of the granite rock, some of the oldest on the continent. Pioneer travelers often thought they were coming to a prehistoric city as they approached one of these landmarks.

Three ice caves demonstrate nature's mysteries. Shoshone Ice Cave is under a lava field; its floor, ceiling, and walls are covered with ice. Crystal Ice Cave, near Paris, has many large rooms that honeycomb the center of the Bear River Range. Crystal Falls Cave, near St. Anthony, has a frozen "river" running along part of its length.

Two of Idaho's rivers are "lost": the Big Lost and Little Lost flow into chasms, caves, and lakes buried in the porous lava fields northeast of Arco and are believed to flow underground through tiny openings in lava beds for about 150 miles until they empty into the Snake River at Thousand Springs, near Hagerman. The flow of this underground river or aquifer is only about one mile a year, so the water now emerging at Thousand Springs disappeared during the period of the fur trade in about 1840. Few springtime sights are as beautiful as the Thousand Springs gushing from the canyon cliff.

Important to Idaho's history was the existence up to the time of agricultural settlement in the 1870s of three vast prairies that produced immense quantities of camas. A blue-flowered lily with a sweet bulb that, when harvested in the fall, was ground into a meal-like flour, camas was a staple in the diet of Native Americans for thousands of years. The rolling plain of Camas Prairie between Grangeville in Idaho County and Winchester in Lewis County encompassed about 200,000 acres from the Snake River on the west to the Clearwater on the north and east. Camas is no longer a critical source of food for most Native Americans, but its name appears throughout the countryside as a reminder of its historic significance. The area now produces grain and peas and livestock fodder. Big Camas Prairie in Camas County near Fairfield (not as large as Camas Prairie in Idaho County) and Camas Meadow on Camas Creek in Clark County were also locations of great amounts of camas. At each



of these locations, and elsewhere as well, large bands of natives gathered to dig camas bulbs in what was regarded as communal territory. In full bloom, the camas created a striking blueflowered landscape.

The Clearwater Plateau of northern Idaho, incorporating the productive Palouse Hills, Nez Perce Prairie, and Camas Prairie, is today among the finest farming (and lumbering) sections of Idaho and the Pacific Northwest.

With its many mountains and its broad areas of sagebrush plain, Idaho has a wide diversity of climate, vegetation, and wildlife. Some mountains get fifty inches of snow each winter; some arid lands in the south get no snow and less than five inches of rainfall a year. Prevailing westerly winds bring moisture and mild weather from the Pacific Ocean to northern Idaho, but there is little moisture left for the Columbia Plateau and Snake River Plain to the south where winters are mild with sparse snowfall and the summers are dry. In the eastern portions of the state the Continental Divide protects the mountain valleys so the weather does not get as cold as on the eastern slopes of the Rockies, but there is heavy snow. Wind blows steadily from west to east along the Snake River Basin. Many mountain valleys, like the popular resort of Sun Valley, enjoy a great deal of sunshine. In some areas of foothills and high plateaus of southern Idaho, grain is grown; at lower elevations farmers plant Idaho's luscious potatoes and many other crops.

### MOST TIMBERED STATE IN THE ROCKIES

Idaho's northern forests are covered with Douglas fir, white pine, and mountain hemlock. Lodgepole pine is one of the most common evergreens and was used by Indians for their lodges as well as for buildings at Yellowstone Park. Farther up the mountain slopes are Engelmann fir and spruce. Farther down the mountains are mountain mahogany (also called Pacific yew),

Digitized by Google

#### NATURAL SETTING

maples, quaking aspen, ash, willow, birch, cottonwood, and alder. Idaho's western white pine, the state tree, and its cousin, ponderosa pine, are known to tower 200 feet. Mountain undergrowth includes rhododendron, beargrass, and woodbrush. Central Idaho's hills bear bitterbrush, serviceberry, and buckrush as well as syringa, the state flower, and a native variety of mock orange whose stems were used by Indians for bows, arrows, tobacco pipes, and woven cradles. Its leaves were crushed for soap. Semidesert areas in the south have sagebrush and many hardy grasses—fescue, bunch grass, wheatgrass, and bluegrass.

Idaho lies along the flyway of migrating waterfowl, and during spring and fall many birds pass through its skies. Of the 500 species of birds in the state, the mountain bluebird—the state bird—is one of the most colorful. Juncos, nutcrackers, and thrushes also abound in the north and in high altitudes. The sage grouse ("sage hen"), largest grouse in North America, has been plentiful, along with blue grouse, spruce grouse, and sharptail grouse. Ring-necked pheasants have populated the valleys and plains, as have partridges and several varieties of quail. The Canada goose nests in the state, along with mallards, wood duck, baldpate, spoonbill, American pintail, and merganser, canvasback, and ruddy duck.

Because of the lakes, rivers, and reservoirs, many sea and water birds—cormorants, blue herons, white egrets, pelicans, and tundra swans, for which Swan Valley was named—nest here. Island Park and Harriman State Park are the year-round home of the trumpeter swan, of which there are about 400 in Idaho.

Many fishermen regard Idaho as a fisherman's paradise. Bull trout and rainbow trout are common in the higher streams. Sturgeon, the largest freshwater fish in the world, have been common in the Snake River. Now protected by law, this prehistoric fish, if caught, must be returned to the river. Idaho has always had many salmon (some varieties of which are now endangered as are steelhead, varieties of trout and sculpin, whitefish, and cisco).

The largest rodent is the beaver, once numbering in the millions but now below 50,000 animals with a carefully controlled harvest; other furbearing mammals include mink, badgers, martin, fisher, bobcats, lynx, red fox, and desert fox.

Idaho's natural wilderness area holds perhaps the finest biggame population of the United States, with thousands of American elk, moose, white-tailed deer, black-tailed deer, and mule deer. The fast-running pronghorn antelope can be seen along highways; mountain goats are rarely seen but are abundant on the headwaters of the Big Lost and Little Lost rivers and in the Owyhee County desert. Mountain lions plague stockmen and also live on porcupines, raccoons, squirrels, beaver, rabbits, and deer. The Rocky Mountain Bighorn sheep is noted for its heavy curved horns that decorate many "dens" in the state. Idaho always had many grizzly, black, brown, and cinnamon bears. The voice of the coyote can be heard throughout the state as can the howl of the grey wolf. These shrewd animals are responsible for much aboriginal and early American folklore.

Just catching a glimpse of some of the wild animals is a treat for tourists and residents. Ernest Hemingway and his wife encountered a black bear on the road to Yellowstone and stopped to chat with the "beast" standing coyly by the side of the road. Mary reported the event in *How It Was*:

"How you doin' boy? They treatin' you right?"

Six or seven yards away the bear looked the other direction.

"All that posing for pictures. Gets to be a bore, eh boy?"

The bear looked back at us, his eyes sleepy in the sunshine.

"With no compensation. That's tough. You fellows ought to get together. Charge ten shillings a shot. Or a goat's leg."

I

The bear ambled off.

"Very uncommunicative bear," said Ernest.

Mary Hemingway called Idaho "Papa's country." Indeed, Idaho residents love the diversity of the land, the unique nature of its features, the habitat it provides for wildlife—those vanishing and those plentiful. All seem to have found a place of their own in a country as diverse as they come—carefully crafted by millions of years of geologic activity.

#### CHAPTER ONE: SOURCES

Particularly helpful in writing this chapter were: F. Ross Peterson, Idaho: A Bicentennial History (New York: W. W. Norton & Co., 1976), 1-19; Vardis Fisher, Idaho: A Guide in Word and Picture (Caldwell: Caxton Printers, 1937), 73-162; Bill Gulick, Snake River Country (Caldwell: Caxton Printers, 1971); Robert O. Beatty, Idaho (Caldwell: Caxton Printers, 1975); Donald W. Meinig, The Great Columbia Plain: A Historical Geography, 1805-1910 (Seattle: University of Washington Press, 1968); Don Moser, The Snake River Country (New York: Time-Life Books, 1974); and a pair of articles by Herman J. Deutsch, "Geographic Setting for the Recent History of the Inland Empire," Pacific Northwest Quarterly 49 (October 1958):150-65; and ibid. 50 (January 1959):14-25. I have also studied Climates of the States: Idaho (Washington, D.C.: Government Printing Office, 1960), a publication of the U.S. Weather Bureau.

Other helpful Idaho histories include Byron Defenbach, Idaho: The Place and Its People, 3 vols. (Chicago: American Historical Society, 1933) 1:2-40; Cornelius J. Brosnan, History of the State of Idaho, rev. ed. (New York: Charles Scribner's Sons, 1948), 10-22; Merrill D. Beal and Merle W. Wells, History of Idaho, 3 vols. (New York: Lewis Historical Publishing Co., 1959) 1:1-28; and Earl H. Swanson, Jr., "The Snake River Plain," Idaho Yesterdays 18 (Summer 1974):2-11.

For the Geologic History section I have used Clyde P. Ross and J. Donald Forrester, *Outline of the Geology of Idaho* (Moscow: Idaho Bureau of Mines and Geology, 1958); Eugene H. Walker, "The Geo-


17

logic History of the Snake River Country of Idaho," *Idaho Yesterdays* 7 (Summer 1963):18-31; and Richard E. Ross and David Brauner, "The Northwest as a Prehistoric Region," in William G. Robbins, Robert J. Frank, and Richard E. Ross, eds., *Regionalism and the Pacific Northwest* (Corvallis: Oregon State University Press, 1983), 99-108.


Sources on Ernest Hemingway and Idaho include: Matthew J. Bruccoli, Conversations with Hemingway (Jackson: University of Mississippi Press, 1986), 63-64; Mary Walsh Hemingway, How It Was (New York: Alfred A. Knopf, 1976), esp. 521-30; and Lloyd Arnold, High on the Wild with Hemingway (New York: Grosset & Dunlap, 1968), 160-62.

Digitized by Google

### NATURAL SETTING




 Shoshone Falls, 212 feet high, was a spectacular sight for overland emigrants passing through south-central Idaho. UIL 6-116-1A.
 Idaho Falls on the Snake River in eastern Idaho was the location of ferries and eventually became the site of a railroad roundhouse. ISHS 69-4.73.



3. Craters of the Moon National Monument is a reminder that volcanoes have been active in parts of Idaho in the past few thousand years. UIL 6-69-4.

4. Thousand Springs near Hagerman were created by the emergence of water from Lost River and Little Lost River that disappears in eastern Idaho and flows slowly underground to emerge at this point. PHOTOGRAPH BY MILDRED DOLE DOWNING, UIL 6-27-1B.

### NATURAL SETTING



5.

5. Balanced Rock, west of Buhl. Two enterprising businessmen arranged for a drop on this rock in the 1930s, and a *Life* photographer took pictures of them eating breakfast on the top. ISHS 73-221.58.

Digitized by Google

Digitized by Google

# CHAPTER TWO

# Idaho's Earliest Residents: The Big-Game Hunters

BOUT 15,000 years ago the first humans moved into Idaho. Some of them may have come from the northfrom present-day Alberta and British Columbia; some from the west-from present-day Washington and Oregon; some from the east-from present-day Montana and Wyoming; and some from the south-from present-day Nevada and Utah. Archaeologists suppose that the earliest migrants to the New World came from northeastern Asia by way of Beringia, the ancient broad plain between Siberia and Alaska, around 28,000 years ago. That the oceans were several hundred feet below their present level would have simplified the crossing. Beringia would have been a relatively level grassland sixty miles across and a thousand miles wide. Families might have been pursuing browsing animals—mammoths, mastodons, giant ground sloths, musk oxen, moose, bison, elk, and caribou. Over the millennia they would have moved south, through what is now Canada into what is now the United States, and on down into Mexico and

23

Digitized by Google

Central and South America. Some archaeologists believe they have found evidence of humans in Central and South America at least 20,000 years ago.

The weather was cold. Glaciers stretched down the mountains and into the valleys of western Canada, but an ice-free corridor ran east of the Rocky Mountains down through the Saskatchewan River Valley. The migrants might also have moved south through the mountain valleys of the Fraser River Valley in British Columbia. The going was not easy; between 20,000 and 18,000 years ago the ice was at its maximum, reaching south of the Great Lakes and covering most of Montana.

A second migration from Asia followed between 20,000 and 12,000 years ago, after the glaciers had melted and created great lakes no longer in existence: Lake Bonneville in Utah, Lake Lahontan in Nevada, and Lake Missoula in Montana. A third migration of Aleuts and Eskimos occurred about 6,000 B.C.<sup>1</sup>

These people had brown skin and may have come before "races," as we know them, developed, but they bore many resemblances to the Mongoloids of Siberia. They were hunters, fishermen, and collectors. Out of select stones, wood, and imperishable bones, they made axes, knives, scrapers, and large lanceolate (shaped like the head of a lance) projectile points, and they chased big-game animals into bogs where they killed them. They conversed, knew how to use fire, roasted meats, and made robes out of the hides of the great-horned bison. They cooperated in hunting, painted pictures and sometimes chiseled designs on the rocks, made beads and other ornaments, participated in religious rites, and buried their dead with respect and ceremony. They probably told ancestral legends and repeated traditional religious stories in the evenings. The camps of these people have been found lining the banks of streams that no longer exist in areas once frequented by native American horses, camels, and other animals long since extinct in North America.

#### EARLIEST RESIDENTS

The so-called Pleistocene ice age, which began about a million years ago, continued during this period of migration. There were, in fact, four periods when ice gathered and then melted. In southern Idaho ice covered all the highlands that were more than 7,500 feet high, and the Sawtooths were blanketed with snowfields. As the glaciers ebbed and flowed, plants, animals, and prehistoric peoples moved northward and southward. Groups of these people were in Idaho when the ice tongues in the Sawtooths were building the moraines that hem in Redfish Lake. Some of them in southern Idaho may have witnessed the Bonneville Flood of around 14,000 B.C., and some in northern Idaho may have seen one of the Spokane Floods as late as two thousand years after. Some may have witnessed the eruption of Glacier Peak in the Cascade Range about 12,000 B.C. Others west of the Bitterroot Mountains were present during volcanic eruptions that created the mass of basalt which makes up the Craters of the Moon. Present estimates suggest that volcanic activity began about 15,000 years ago and went through eight or more periods of eruption that produced about forty flows from twenty-five different vents-the most recent as recently as 2,000 years ago. Witnesses surely expressed wonder at the craters of fire and the burning rock.

The earliest known campsite of Idaho's original Big-Game Hunters was discovered by Ruth Gruhn and other Idaho archaeologists in Wilson Butte Cave, near Dietrich. Carbon dating suggests that remains found at the bottom of this cave—bones of Idaho's primitive horse, an extinct Idaho camel, and a sloth date from 13,000 B.C. One of the instruments found near the bottom of the camp detritus was a spear point that is dated 12,500 B.C. These points, presumably secured to spears to kill ancient beasts, were glassy rock shaped by percussion flaking on both faces of the rock, the tip long and steeply tapered. This "find" is one of the earliest conclusive evidences of ancient human habitation in the United States.

As these people looked out of their caves, they would have

seen shaggy, long-tusked mastodons grazing in herds in the wet bottomland, perhaps not far from a lake. Occasionally their children might have wondered at the rare spectacle of a surviving Emperor Mammoth, fourteen feet high, or a large bison, known as Bison antiquus. They might have awakened to hear the monstrous scream of an angry mastodon and laughed at the attempt of a lumbering twenty-foot sloth to escape a giant sabertoothed tiger. They were surely captivated watching Idaho's small horses racing over the grassy prairie. We have no knowledge that they ever attempted to ride or domesticate any animal. However, archaeologists believe these people used dogs in hunting sheep and other animals.

When the continental ice retreated about 12,000 years ago and the weather warmed, the grassland expanded and bison, deer, and mountain sheep and goats became more prevalent. The result was that many peoples established "home territories" in Idaho. The many archaeological digs in recent years have provided abundant evidence of human occupation in the Snake River Plain, the Lower Salmon River region, the mountain valleys in central and eastern Idaho, and the desert area in southwestern Idaho in the years after the end of the ice age, and more particularly after 10,000 B.C. The finds also suggest interchange between peoples from different areas—between the Snake River Plain and the Great Plains east of the Rockies, between the Snake River Plain and the Great Basin farther south, and between southwestern and northern Idaho and what is now eastern Oregon and Washington.

Archaeologists have distinguished three different periods in the prehistory of Idaho's peoples: Early Big-Game Hunting, 15,000-6,000 B.C.; Archaic, 6,000 B.C. to A.D. 500; and Late Period, A.D. 500 to 1805.<sup>2</sup> The peoples of these three periods might be called the Big-Game Hunters, the Migratory Hunters and Gatherers, and the immediate ancestors of the Kutenai, Nez Perce, Coeur d'Alene, Pend Oreille, Shoshoni, Bannock, and Northern Paiute who lived here when the first white men arrived in 1805. During each period there were some cultural differences among the peoples along the Snake River Plain, those in the high mountain valleys next to Montana and Wyoming, those in western and northern Idaho, and those to the south of the Snake River Plain. Nevertheless, one can give some general impressions of those in Idaho in each of the three time periods.

The Big-Game Hunters, following migrating game, favored springs and waterholes where mammoths, mastodons, bison, horses, camels, bears, rabbits, and other animals went to drink. They may well have collected seeds, wild vegetable foods, fruit, and camas roots to balance their diet. They were inventive and made exquisite tools and weapons of fine-grained rock (obsidian, flint, quartz) and worked with wood and leather. Archaeologists have found some of their stone knives, scrapers, and projectile points. They did not use the bow and arrow; those were introduced only two thousand years ago.

Big-Game Hunters led a migratory life within a loosely defined homeland, moving about to take advantage of seasonal food resources. An extended family or "tribe" had a home base, but one or two families usually moved about together to forage. They lived in caves, rock shelters, and flimsily built dwellings. They did not engage in agriculture, nor did they have pottery too fragile and bulky for families constantly on the move. Horns and gourds were used as containers.

Archaeologists tell us that, over the years, the tools and methods of Big-Game Hunters were refined through several stages. Sharing skills with Plains peoples between 12,000 and 9,000 years ago, they made and used Clovis projectile points, mounted and hafted on long lances or spears of remarkable beauty and craftsmanship. A large cache of these was found in the 1960s at the Simon site near Fairfield, Idaho. Clovis points were widely used in attacking the large game that was gradually disappearing. About 9,000 years ago these evolved into Folsom

points, even more expertly made—the finest product of the toolmaker's art—and presumably more suited to the smaller animals that remained, particularly bison and mountain sheep. However, archaeologist Susanne Miller and others have found fragments of these points in association with extinct elephanttype remains on the eastern end of the Snake River Plain. Many bison were obtained not by means of spearing but by bison drives, in which rock and brush were piled to create a path drawing animals to a steep slope over which they plunged to their deaths. Such a "jump" has been found near Challis. The fine workmanship of these bison hunters is also indicated in their decorative work on hide and wood, their use of bone and antler for projectile points, and in general their well-developed bone and antler technology.

In a third phase, the Big-Game Hunters used Plano projectile points. Many of these have been found in southern Idaho, a few dating back as far as nine thousand years. Their users had a more diverse culture than did those who preceded them. Apparently, without the herds of camel and horse, and with bison found largely in vast grassland areas, the people foraged and hunted to provide food, clothing, shelter, and medicine.

The Archaic Period peoples (6,000 B.C. to A.D. 500) were also migratory hunters and gatherers. In the early stages of their culture the earth experienced a warming trend called the altithermal. The climate of Idaho became much warmer and drier than it is now, and it remained warm for perhaps two thousand years. As ice disappeared from the mountains, vegetation and animals moved up the slopes and northward, and descendants of the Big-Game Hunters and other groups from farther south followed. Water from the melting glaciers caused the Salmon River to grow in depth, volume, and velocity. Taking advantage of the rivers and lakes, the people caught salmon and steelhead trout with harpoons (the fish migrated up the Columbia and thence up the Snake and its tributaries to spawn). Whole bands of natives came to depend on this important source of protein for their major food, and they also used river mussels extensively. Many followed a seasonal pattern: fishing in the waters under Shoshone Falls, moving north to the headwaters of the Salmon, and then returning to the Snake River Plain. Those who went farther north moved into the Palouse Country and fished in the Columbia, the Clearwater, and other streams. They interacted with several other Northwest groups.

The people of the Archaic Period also depended heavily on camas bulbs for storage and winter consumption. Attendance at large fish runs and use of blue-flowering camas roots continued until the frontier era, and this lifestyle was noted by early explorers, trappers, and overlanders.

As the climate continued warm and the glaciers had melted, less water flowed in the rivers and there was space for suitable habitats along the canyon floors. Some groups remained in mountain retreats, others adopted a river-based culture. They fished and, at the same time, killed elk, deer, antelope, sheep, and ground squirrels. Temporary winter camps were established along the Salmon. Archaeologists have discovered large, circular pit houses built one to three feet deep, with poles lashed together at the top and with benches, for winter use. The few of those that have been uncovered are the oldest houses in Idaho. Finely woven mats made out of tule or cattail were attached to the poles as "walls." A thick layer of grass was put on the mats around the base of the structure, with dirt on the grass as insulation. The house was heated by a fire in the center of the floor. Some scraps of basketry have also been found in a cave across the border in Oregon, which suggest that these people did fine twine weaving. In this cave were dozens of pairs of partly burned sandals made-well made-of shredded sagebrush bark that, together with some bits of wood, horn, and bone, were carbon-dated to 9,000 years ago.

Each extended family was a self-sufficient unit, although it

Digitized by Google

might occasionally trade with other groups. Women were in charge of butchering meat, cooking, and collecting plant roots, seeds, and berries. Some of them made pots and hopper mortars. Men were responsible for hunting and fashioned knives, awls, scrapers, and chipped stone projectile points used in the search. Although families sometimes settled near each other, joined in buffalo hunts and rabbit drives, and participated in group dances and sacred observances, there were no villages, "nations," or "communities." They did not grow maize or develop any agricultural capability.

Archaic hunters were expert in the use of the atlatl, a wooden throwing-stick or spear-thrower with a handle at one end and a groove at the other that provided extra mechanical advantage by adding length to the hunter's arm. This launch-pad handle increased the throwing distance, the velocity, and the accuracy of the spear. Lanceolate spear points, modifications of the Plano, were side-notched or stemmed-indented. Archaic hunters who lived in northern and western Idaho made long, thin spearpoints that are sometimes referred to as Cascade Points. Archaeologists have found that these peoples had a distinctive burial pattern: burial offerings included bifacially worked blades, large corner-notched and side-notched points, and other tools as well as religious symbols.

The Late Period inhabitants of Idaho, the ancestors of the Indian peoples that Lewis and Clark and other explorers met in 1805 and succeeding years, were still more diverse than earlier peoples. Most of them were descendants of the Archaic peoples, keeping alive the hunting, fishing, and food-gathering practices of their nomadic ancestors. From them grew the Shoshonean culture that was to dominate much of south Idaho's civilization from the fifteenth century until Idaho's permanent white settlement began in 1860.

To the Shoshoni people that descended from Big-Game Hunters was added the gradual in-migration of persons reared in a

Digitized by Google

Desert culture (archaeologists refer to them as the Northern Fremont peoples). The Desert Culture developed during the Archaic Period among the descendants of peoples who had moved southward during the Great Migration from Siberia and who either stopped in the Great Basin or, having moved into the Southwest, had returned or been driven back into the Great Basin. The nature of the culture was made clear with the examination of Danger Cave in western Nevada in the 1950s by archaeologists from the University of Utah. As described by Jesse Jennings, the effective social unit was small—an extended family of perhaps twenty-five or thirty. The band moved from place to place in search of seasonal plant and animal resources. Its members had little material wealth and gathered with others only for pine-nut harvests and animal drives.

The hallmarks of Desert Culture, wrote Jennings, were the basket and the flat milling stone. Its members were expert in making the most of small seed and berry harvesting and cookery. They were also expert in using plant fibers. Some of their cordage was as fine as today's machine-twisted thread and was used in mats, nets, baskets, and twine. They had characteristic, if somewhat crude and simple, projectile points and also made scrapers, drills, bone tools, and bark sandals. They collected pine nuts, made clothing of rabbit skins, and fashioned rattles out of the dew-claws of deer. They made pottery, and about the time the Late period commenced they began to use bows and arrows. About 1650 A.D. they obtained horses.

As the altithermal continued—perhaps as early as 5,000 B.C., when there was widespread drought—many of these people moved into the Snake River Plain and occupied the caves and territories that had been abandoned by the Big-Game Hunters. Their remains have been found in many locations in southern and western Idaho. Here the migrants found deer in place of the small mammals they had been accustomed to killing. Here, instead of pinenuts, they gathered camas roots; they also joined in fishing for salmon and steelhead. Among their camping sites archaeologists have found ornaments, molded clay objects, and figurines: further indications that they may have had a religious practice of visiting an established sacred site, perhaps to have personal visions and reassurance of a god's protecting care.

In many respects the Shoshonean and Northern Fremont cultures continued up to the nineteenth century. The culture of the Big-Game Hunters developed into the Archaic, and the Archaic into the Northern Shoshoni that explorers, emigrants, missionaries, and settlers encountered on the eastern Snake River in 1850. The Cascade group of the Archaic and late Archaic may be the ancestors of the Nez Perce of the early nineteenth century. The Northern Fremont eventually evolved into the Western Shoshoni and Northern Paiute of the modern era.

We do not know much about the inner motivations of these prehistoric people—their hopes and fears, their dream life, their personal aspirations. We can be reasonably sure that they tried to live with nature, not change it. They respected and tried to find meaning in the movement of the sun, the moon, and the stars, in lightning, thunder, and the wind. We do not know what they made of birth, of death, of the lunar flow of women's blood. We suppose that they laughed and played jokes on each other, and we know that they felt an intimate kinship with fellow creatures. We have also found cairns, tipi rings, and other indications that they had religious dances and ceremonials. They believed in the power of magic and had a strong sense of pride in their own small hunting groups.

The earliest residents of Idaho, over a period of more than 15,000 years, achieved remarkably successful adaptation to the frequent and often extreme natural and human changes in their environment. They provided a sound foundation, culturally and materially, for the Idaho Indians of historic times.

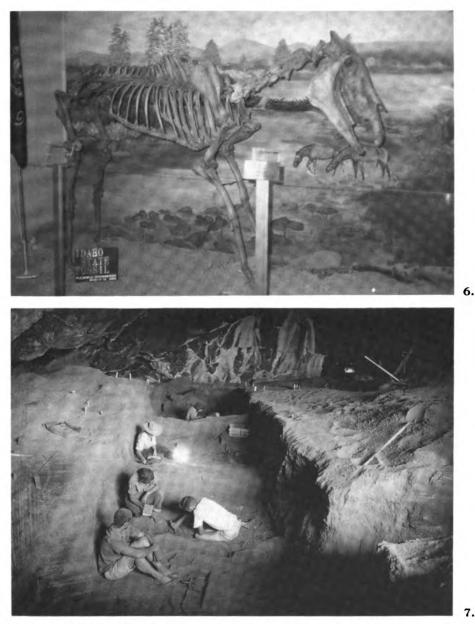
#### CHAPTER TWO: SOURCES

Helpful sources on early humans in America include Earl H. Swanson, Warwick Bray, and Ian Farrington, The Ancient Americas (New York: Peter Bedrick Books, 1975, 1989); Brian M. Fagan, The Great Journey: The Peopling of Ancient America (London: Thames and Hudson, 1987); Richard Shutler, Jr., ed., Early Man in the New World (Beverly Hills: Sage Publications, 1983); Jesse D. Jennings, ed., Ancient North Americans (San Francisco: W. H. Freeman, 1983); L. S. Cressman, Prehistory of the Far West: Homes of Vanished Peoples (Salt Lake City: University of Utah Press, 1977); Jesse D. Jennings and Edward Norbeck, eds., Prehistoric Man in the New World (Chicago: University of Chicago Press, 1962); H. M. Wormington, Ancient Man in North America, 4th ed. (Denver: Denver Museum of Natural History, 1957); Julian Steward, Basin-Plateau Aboriginal Socio-Political Groups, Bureau of American Ethnology Bulletin No. 120 (Washington, D.C.: Smithsonian Institution, 1938); Roger C. Owen, James J. F. Deetz, and Anthony D. Fisher, eds., The North American Indians: A Sourcebook (New York: The Macmillan Co., 1967); Jesse D. Jennings, Prehistory of North America, 2d ed. (New York: McGraw-Hill Book Co., 1974); C. Vance Haynes, "Elephant Hunting in North America," Scientific American 214 (1966):104-12; P. S. Martin, "The Discovery of America," Science 179 (1973): 969-74; and George Frison, Prehistoric Hunters of the High Plains (New York: Academic Press, 1978).

Sources that deal specifically with early humans in Idaho include Sven Liljeblad, "Indian Peoples of Idaho," in Beal and Wells, *History* of Idaho, 1:33-38; Earl H. Swanson, "Folsom Man in Idaho," Idaho Yesterdays 5 (Spring 1961):26-30; Earl H. Swanson, "Prehistoric Environments in Southeastern Idaho," Idaho Yesterdays 11 (Winter 1967-68):20-22; Ruth Gruhn, The Archeology of Wilson Butte Cave, South-Central Idaho, Occasional Papers of the Idaho State University Museum No. 6 (Pocatello, 1961); Our Cultural Heritage (Cottonwood, Idaho: Idaho State Office, U.S. Bureau of Land Management, 1987); Earl H. Swanson, Jr., "The Snake River Plain," Idaho Yesterdays 18 (Summer 1974):2-11; B. Robert Butler, A Guide to Understanding Idaho Archaeology: The Upper Snake and Salmon River Country, 3d ed. (Pocatello: The Idaho Museum of Natural History, 1978); B. Robert Butler, "Prehistory of the Snake and Salmon River Area," in Warren L. D'Azevedo, ed., Handbook of North American Indians: Great Basin (Washington, D.C.: Smithsonian Institution, 1986), 127–34; Mark G. Plew, An Introduction to the Archaeology of Southern Idaho (Boise: Boise State University, 1986), a Hemingway Western Studies Center Publication; Earl H. Swanson, Jr., "Idaho Yesteryears," Idaho Yesterdays 9 (Spring 1965): 19–24; Earl H. Swanson, Jr., Birch Creek: Human Ecology in the Cool Desert of the Northern Rocky Mountains 9,000 B.C. to A.D. 1850 (Pocatello: Idaho State University Press, 1972); and Eugene Walker, "The Geologic History of the Snake River Country of Idaho," Idaho Yesterdays 7 (Summer 1963): 18–31.

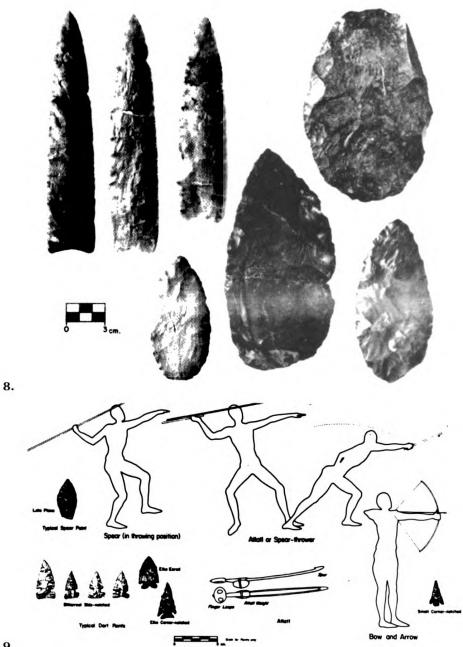
Digitized by Google

#### EARLIEST RESIDENTS



6. In prehistoric times Idaho was the location of elephants, mastodons, sabre-toothed tigers, giant bears, and ancient horses. This fossil skeleton of a prehistoric horse (*equus Idahoensis*), dated about 1,000,000 B.C., was found in the Hagerman Valley. HAGERMAN VAL-LEY HISTORICAL SOCIETY.

7. At Wilson Butte Cave, near Eden in south-central Idaho, archaeologists found artifacts used by prehistoric hunters that date back to 14,000 B.C. ISHS 66-1.5.



9.

8. Among the artifacts uncovered at the Simon Site Clovis cache near Fairfield were these Clovis spear points that date to 10,000 B.C. UTAH STATE UNIVERSITY SPECIAL COLLECTIONS.

9. Successive forms of prehistoric weaponry in Idaho and nearby states. UTAH STATE UNIVERSITY SPECIAL COLLECTIONS.

# CHAPTER THREE

# Idaho's Native Americans

HEN the first white men came to Idaho in 1805, the number of Indian aborigines within the modern state varied from 6,000 to 10,000. Because Idaho's boundaries do not conform to the general patterns of Indian residence and migration, it would have been difficult to decide which roving bands or groups to assign to Idaho. Sven Liljeblad has estimated that about 3,000 Shoshoni-Bannock and about 3,000 Nez Perce could be assigned to Idaho. About 700 Coeur d'Alene and about 300 Pend d'Oreille (or Kalispel) might also be counted as Idaho Indians. Another 200 or more Kutenai and perhaps some Northern Paiute were also in Idaho some of the time. Each of these groups lived in and roamed over the country that included parts of Idaho and nearby states.<sup>1</sup>

The Kutenai were the northernmost and smallest of the groups. Most of them now live on the Flathead Reservation in Montana or north of the Canadian border, although one small band still lives near Bonners Ferry. Linguistically unrelated to

37



any of the other Idaho Indians, they lived in a well-watered region with open valleys, small lakes, a mild climate, and abundant fish and game. The Pend d'Oreille were part of the Kalispel group that occupied a vast forested and mountainous area south of the Kutenai and extending into Montana, Washington, and Canada. The territory of the Coeur d'Alene, who were related to the Flatheads of Montana and the Spokanes of Washington, encompassed about four million acres centering on Lake Coeur d'Alene and reaching into Montana and Washington. Now most live near Plummer. The Nez Perce were a populous group inhabiting a large territory between the Bitterroot Range and the Blue Mountains of Oregon. Today, while some of them live on the Colville Reservation in Washington, most live in the lower Clearwater Valley. They were renowned horsemen and had large herds of horses and elaborate horse trappings made of rawhide, horse hair, bone, and antler, which they decorated with dyes, skins, porcupine quills, and beads. While these northern aboriginal people were banded together in groups, they were not supervised by formal "chiefs."

Horses were introduced to America by the Spaniards, and they reached Idaho peoples from New Mexico about the middle of the eighteenth century—forcing the Indians to adapt quickly to a procession of changes. Like their eastern neighbors, Idaho's Native Americans began to alter their lifestyles and patterns of dress and to develop the organization that went with hunting buffalo on horseback. This included living in tipis and traveling from one camp site to another using the travois—a carrier to transport belongings suspended from poles and dragged behind dogs or a horse; "jerking" meat for preservation; wearing ornamented clothing made from skins and fancy feather headdresses; and performing ceremonial dances. Eventually each of the bands came to be organized under a trusted leader to facilitate cooperation in finding food and protecting each other in hostile territory. At first, the political and social structure still

Digitized by Google

in its early stages, the "chiefs" were not autocratic. Individual Indians could move freely from one band to another.<sup>2</sup>

Living conditions among the Kutenai, Pend d'Oreille, Coeur d'Alene, and Nez Perce were quite similar. In the summer they caught salmon, plentiful in most rivers, and dried and stored them for winter. They also caught steelhead, white fish, mountain trout, and sturgeon. They migrated to Montana to conduct communal bison hunts as well as killing bighorn sheep, Rocky Mountain goat, grizzly, black bear, moose, elk, deer, antelope, caribou, and such small game as beaver, squirrel, badger, and rabbits. They hunted grouse, ptarmigan, ducks, and geese. They dug for tuberous roots and bulbs—the blue-flowering camas lily, sego, bitterroot, wild onion, and the kouse or "biscuit root." They mashed and dried huckleberries, chokecherries, serviceberries, blackberries, wild rhubarb, and other fruits.

Permanent dwellings were semisubterranean, mat-covered longhouses. Clothing resembled the styles of the Plains Indians: men wore a long, fringed buckskin shirt with loose sleeves, and leggings, breechcloth, belt, and moccasins. Women wore an undecorated, fringed, long Plains skin frock and knee-length leggings, belts, moccasins, and headbands or caps. In winter both wore robes made from small animal furs. Hats were made from rawhide, fur, and willow withes. Distinguished warriors wore feathers.

These people were quite individualistic and maintained autonomous villages, each with elected headmen. Before the organization under chiefs, local leaders had little authority. In addition to a band leader and a war leader, each band might have a fishing leader, deer-hunting leader, and duck-hunting leader. After they adopted the horse, bands cooperated much more. On their migrations they traded tools, ornaments, and foods with other native groups in Washington, Canada, and Montana. The social pattern of the Nez Perce is representative of most other North Idaho Indians.<sup>3</sup> Family was a major focus in their life-style, and the opinions of relatives mattered. An expectant mother would receive advice from the older female relatives that ranged from an exercise program to personal hygiene including hot and cold baths and administration of medicinal herbs. An expectant mother was counseled not to observe, touch, or scorn deformed animals or persons for fear the child she was carrying would face a similar fate. Women avoided tying knots or participating in any activities that suggested difficulties encountered in the birthing process.

Typically babies were delivered in specially designated small houses. A Nez Perce woman was attended by a midwife or a shaman and her own mother or another older female member of the family. If problems arose a male shaman with obstetrical skills participated. Usually he would apply healing herbs, physical manipulation, and rituals drawing upon the power of tutelary or guardian spirits. Recognized as an intimate part of the child, the umbilical cord was saved in a special buckskin pouch affixed to the cradleboard. New babies and their mothers were honored with feasts and presents.

Cradleboards were home to the baby until it could walk. The mother strapped the cradleboard on her back or kept it near her all the time. Mothers nursed their infants often for several years and other women relatives assisted in feeding the baby if necessary until it was weaned; then softened vegetables and meats were introduced. A chewy gristle was used to keep the baby satisfied between meals. If a mother died, other family members cared for the baby.

Aboriginal parents and grandparents wished for large families. The children were treated very formally by their parents; the grandparents shared a more relaxed attitude and tended to treat the children as equals, while they also taught the basics of behavior and expectations. A young boy was schooled in fishing

#### NATIVE AMERICANS

and hunting, sweat-bathing, and horse-riding by his grandfather; a young girl was tutored in domestic skills by her grandmother. Children were educated by listening to hours of Indian tales told by grandparents as passed from generation to generation. Aunts, uncles, cousins, and other siblings also were actively engaged in the training of youth. Each morning all the children flocked to the bathing area for the daily regimen of proper exercise and hot and cold baths. There were stern lectures on proper conduct. Infants were rarely disciplined, but older children who misbehaved were often whipped, sometimes in groups. Northern Indian youth spent most of their time with siblings or cousins whom they viewed as brothers and sisters.

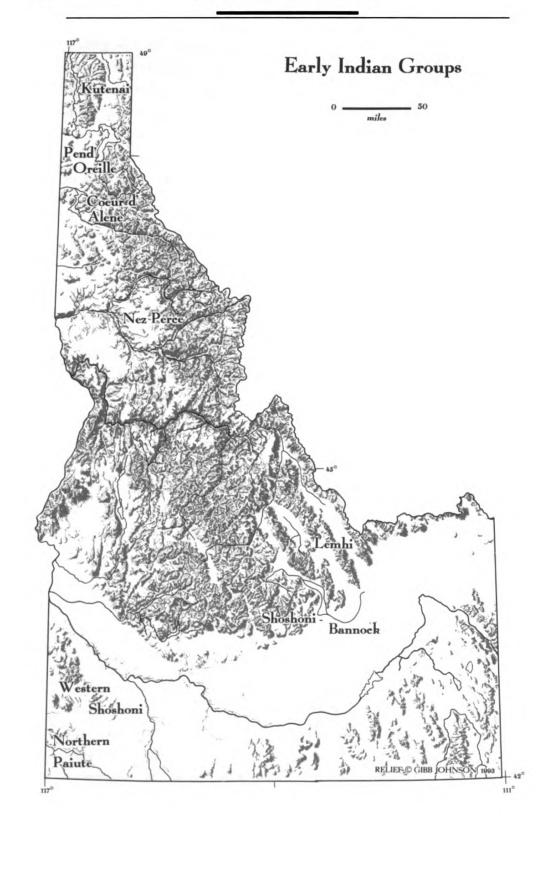
At a formal ceremony children were named after important family ancestors with the hope that the youth's development would thus be favorably influenced. Nicknames were common and sometimes names were changed to reflect a great accomplishment, a tutelary-spirit vision, or the refinement of a desirable personal trait.

By the age of three or four boys and girls were expected to contribute to the family's lifestyle. Sometimes strapped to a horse to keep from falling, they would accompany the family in various hunting, fishing, root-digging, and berry-picking duties where they would learn the process with toy bows, digging sticks, and other tools designed just for them. By the age of six, they were expected to make a meaningful contribution to the family's reserves. At special ceremonies the boys were honored for their first kill of game and the girls were recognized for their initial root digging and berry picking.

At this point, the children were individually lectured by one of their significant elders. Attention was again focused on morals, behavior, and attitudes. During adolescence youths actively sought visions from tutelary spirits to learn what their specialty or "power" would be in life. Some pursued a visionary experience many times before receiving a personal endowment or

Digitized by Google

Original from UNIVERSITY OF MICHIGAN 41



Digitized by Google

mission. If successful in receiving a vision, they were almost assured of a successful life as an adult. If no vision was received they could expect a lackluster existence.

Upon reaching puberty a Nez Perce girl faced an elaborate ceremony to mark her transition. At the first indication she would be isolated from the village in a special house and cared for by older female relatives. She was prompted to think good thoughts and engage in worthwhile activity since this period would establish a pattern for the rest of her life. She stayed indoors all day, venturing out only after dark and only for a short time. She had an elaborately carved instrument to scratch her body that was prepared for this event. She ate meals cooked over a special fire. At the end of her isolation, usually about a week, she returned to the community with new status—she was ready for marriage. New clothes, a more mature hairstyle, and gifts from friends accompanied her new role.

Marriage among the Kutenai, Pend d'Oreille, Coeur d'Alene, and Nez Perce was a serious step usually arranged by relatives. The main issue was the social standing of the families involved. Three levels of class structure defined relative wealth and social prestige. The lowest bracket was made up of slaves captured in war or traded for goods, who performed the servile jobs and had no voice in the operation of the family or the village. Children of slaves were treated much better than their parents. The middle class was the largest group and focused on work responsibilities, while the upper class was composed of strong leaders and their families. Their wealth was apparent and often measured in horses. Upper- and middle-class marriages were made usually within their own groups though slave women were sometimes taken as second wives. Slave men married within their class or sometimes into poor middle-class families.

If a young man was interested in a certain girl, his family reviewed his choice in light of her family's social standing. Genealogies were checked to make sure no family lines crossed, as marriage to relatives was not allowed. Marriages within families where one son had already taken a wife were commended since family ties were critically important.

An older female relative of the boy negotiated for the hand of the bride. If the girl's family was responsive to the overture, the relative moved in with them to observe the girl and the two families held occasional feasts. If the two seemed compatible, the couple began living together. If the union was harmonious a ceremony was planned with an elaborate exchange of gifts, first from the family of the groom and about six months later from the family of the bride. Gifts from the groom's relatives would include such items as horses, hunting and fishing tools, and buckskin. The bride's gifts would favor her role with materials like root bags, baskets, beads and beaded bags, and clothing.

With the second exchange of gifts the couple was considered legally married. Very few divorces occurred since the ties between the two families were as important as between the individuals. The couple normally moved in with the parents of the bride although they might later relocate with the family of the groom if conditions seemed better suited to their needs.

Among these bands age meant wisdom and often wealth. The senior males commanded respect and usually held the prominent leadership positions. A leader's death resulted in an official mourning period. A herald crier announced the death to the village and close female relatives immediately began wailing in a high-pitched lamentation. They were joined in their weeping by a larger group of friends and relatives around the corpse until the body was buried the following day. In preparation the body was bathed, dressed in ornate new clothes, and decorated with red face paint, and the hair was combed. Those who prepared the corpse underwent a ritual purification. The grave, usually dug on a high point overlooking the area, was marked with a wooden stake. Wrapped in a robe and surrounded by some of the deceased's precious possessions, the body was carried to the

#### NATIVE AMERICANS

grave by a horse-drawn travois. If the horse was a favorite of the departed, it sometimes was killed and left near the site. The shaman concluded the burial by performing rituals to prevent the ghost of the deceased from bothering the living.

At a feast following the ceremony the family distributed the remaining personal wealth according to the wishes of the deceased. Men received the horses, robes, necklaces, and war and hunting materials, while the women were given cooking implements, beaded bags, and robes.

During the extended period of mourning the spouse's hair was cut, old clothes worn, laughing and public appearances eliminated, and remarriage banned for one year. To assist in eliminating memory of the deceased, the spouse was prohibited use of the name and homes and furnishings, and sweat houses were often abandoned or destroyed. At the end of a year, relatives lifted the mourning period and the surviving spouse received new clothes and a new spouse, usually a kin to the deceased if one was available.

Southern Idaho Indians, most of whom now live at Fort Hall, differed from the northern groups both in language and in way of life. The two major southern groups were the Shoshoni and Northern Paiute. The name "Bannock" has been given to a people of Northern Paiute origin who also live at Fort Hall.<sup>4</sup> Moving north from Nevada and Utah into the Snake River Plain, perhaps in the sixteenth century, and related to the Northern Paiute of Oregon, Nevada, and the eastern portion of California, they were closely associated with the Shoshoni by 1805. In fact, by the time the white men arrived in Idaho the so-called Northern Shoshoni and Bannock were for the most part blended into one, most of them speaking both languages. They shared the same region for their villages, and there was some intermarriage between them.

Prior to the horse era these people congregated in their related families called patrilocal bands, referring to the tradition of the bride moving in with the husband's family. The experienced family heads were the acknowledged leaders. There was little political unity beyond bands, who were often referred to by their primary source of food such as "squirrel eaters," "sagebrush eaters," "mountain sheep eaters," "elk eaters," and "bison eaters." Wandering in search of food, the bands often fell into camps together. As they associated and shared caches of food they also intermarried.

The aboriginal territory of the Shoshoni-Bannock extended across most of southern Idaho into western Wyoming and down into Nevada and Utah. This area was very dry, although the higher areas on the northern and eastern periphery supported vegetation and animal life more abundantly, as did the borders of Snake River tributaries.

The Northern Paiute were part of a large language and cultural grouping that extended south from Oregon and Idaho into south-central Nevada and eastern California and even into northern Mexico. They exploited the same resource areas as the Shoshoni-Bannock, although much of their country was desert, with little water, alkaline soils, and very sparse fauna and flora. They had few mountains to relieve the heat and desiccation of the desert. One small Paiute band, separate from the Bannock, still lives at Duck Valley on the southern boundary of Idaho.

The cultures of the Shoshoni-Bannock and Northern Paiute reflected their differing environments from that of the northern Indians. The Idaho Shoshoni, for example, made more use of the flat grinding stone than did their northern neighbors, who, in turn, were more familiar with the mortar, suitable for pounding meat and bulbs. North Idaho groups excelled in housebuilding; their long gabled structures covered with mats were home to several families. In the south the conical grass hut was the traditional dwelling. Northern Indians excelled in basketmaking. The sophisticated designs on their beautiful soft bags were passed down through generations. The Shoshoni produced

more pottery. Shoshoni clothing was skimpy; a robe with woven strips of rabbit skins served as a coat. Southern people had few weapons for warfare, while their best bows were fashioned from the horns of mountain sheep.

The Shoshoni-Bannock fished for salmon below Shoshoni Falls and also found an abundance of roots in this area. Prior to the introduction of the horse these Indians lived on food supplies made up of insects from grasshoppers and crickets to ants and larvae, birds, and occasionally their eggs, seeds, nuts, and small game such as groundhog, jackrabbit, cottontail, porcupine, prairie dog, and badger.

The horse probably reached the Shoshoni-Bannock before it reached the northern Indians. By 1700 these people's lifestyles had been altered dramatically; the new mobility allowed them to hunt bison in southeastern Idaho and, as it reached extinction, to move east into the Great Plains. Hunting expanded to such large game as deer, antelope, bears of several varieties, and mountain sheep. They also dug camas and other roots in distant well-watered regions in south central Idaho as far as Smith Prairie and Camas Prairie on Wood River.

The integration of the horse into Shoshoni-Bannock life refocused much of the daily activity. In the spring, they divided into groups to gather foodstuffs; some sought large game and roots in the mountains while others returned to proven fishing grounds on the Snake River. This cycle continued until midsummer when parties assembled to search for bison in Wyoming and Montana. Also in midsummer intertribal gatherings were held in locations such as Weiser and Lemhi Valley where each group brought items to trade. The women gathered berries, roots, nuts, seeds, and insects from spring to early fall. Birds were most plentiful in summer but were stalked almost year round. Late fall was a time to prepare the foods for the winter, and caches of meat and plants were stored in protected areas where the Indians expected to linger during the winter months. Little

hunting or gathering was done during the bitter winter season.

Shoshoni-Bannock used fishing implements that were probably borrowed in design from their northern neighbors. Fish from small streams were scooped up in twined conical baskets. Fish weirs used on the larger Snake River were a community effort in construction and application. Deer hunts on the other hand were much more individualized, although communal nets were used for capturing antelope, rabbits, and some waterfowl. The groups used clubs to kill waterfowl or simply wrung their necks. Snares, decoys, blinds, and spring-pole traps were employed to capture birds and small game. Rodents were prodded out of their holes by a "skewer," a long thin pole that dug into the animal's skin. Sinew backed the bows made from both wood and horn. Obsidian was used for the tips of knives and arrows, and bone was used for salmon spears, awls, and other hand tools. Utensils were carved primarily from horns of bison and mountain sheep. Serving pieces like bowls, pots, and cups were usually fashioned out of soapstone.

The Shoshoni-Bannock collected and carried seeds in conical baskets. Foods prepared in twilled baskets covered in rawhide were transported in baskets of woven sagebrush and bark strengthened by straps of skin or vegetable fibers. Water was stored in a special basket lined with pitch. A loaf similar to bread was prepared from a ground mixture of sunflower seeds, lamb's quarter, and serviceberries. Seeds were pounded into a mash and roasted in willow trays; chokecherries were mashed and spread in the sun to dry. Camas and other tuberous roots were baked in earth ovens and shaped into loafs to dry in the sun. Meat was either broiled or sun-dried.

The Shoshoni-Bannock lived first in conical long-poled dwellings thatched with bundles of grass, bark, and tule before advancing to the conical skin lodge, the "tipi," adopted from the Great Plains Indians. Sunbreaks and windbreaks provided shelters while some lived in caves. Sweat houses and menstrual huts were common, as they were in northern Idaho.

# NATIVE AMERICANS

Indians wore few clothes for centuries, but by the time white explorers and settlers arrived the Shoshoni-Bannock were mounted on horseback and dressed in the typical buckskin attire. Men wore the long fringed shirt made from deer, antelope, or big-horn sheep, with fur caps and leggings that often displayed scalps. Women wore dresses from the same hides ornamented with porcupine quills and girdles of polished leather, and often specially woven basket-caps. Men, if facing warfare, shielded themselves with armor of laminated layers of glue, sand, and antelope skin.

The Shoshoni-Bannock were the major political force in southern Idaho. Despite the differences among these Idaho bands, they were unified in halting aggressions from the Plains. Joining with the Shoshoni in western Wyoming, they were able to repel encroachments by the Blackfeet and Crow, and they were also known to link up with the Nez Perce to oppose the Blackfeet.

Traditionally, the Northern Paiute did not ride horses. Indeed, the rare horse that ventured into their territory was killed for food. They lived off the land and exploited their bleak environment more intensively than any other group in Idaho. Since large game like deer, elk, antelope, and mountain sheep were scarce, they focused their efforts on small game animals like cottontail, jackrabbit, mink, gopher, kangaroo rat, mouse, muskrat, woodchuck, squirrel, raccoon, bobcat, badger, and beaver. They caught small minnows, a few trout, and suckers to augment their meager supply of salmon. Fowl such as doves, horned owls, quail, robins, woodpeckers, ruffed grouse, prairie chickens, sage hens, blackbirds, loons, ducks, and geese made up an important part of their diet. Insects used for food ranged from caterpillars and ants to crickets and grasshoppers. Seeds such as wada (a desert plant) and sunflowers were staples, as were tuberous roots like camas and the so-called Indian potato. Currants, chokecherries, huckleberries, and serviceberries added variety to their nutritional fare.



Original from UNIVERSITY OF MICHIGAN 49

In aboriginal times, the Northern Paiute spent most of their time searching for food. In early May the women started canvassing the countryside for edible roots while the men repaired salmon traps. At the end of the salmon run, the fishermen returned to family units and browsed the countryside for deer, sagehens, and seeds or roots. In midsummer the women gathered crickets, in early fall currants and huckleberries. Men turned to the mountains for deer and elk and joined together for rabbit and antelope campaigns. By November, they, like other Indians, were preparing for winter, depositing stores of food for the cold months to follow.

Deer were hunted with dogs who would herd them into traps by trails or springs. The hunters also used fire, scarecrows, and even deer costumes to lure their game. Antelope and mountain sheep were enticed into corrals of sagebrush-bark rope or stalked by individual hunters. Nets, clubs, and bows and arrows were used to kill rabbits and other small game. Ducks, geese, and mudhens or coots were taken in communal hunts, some with bare hands from cleverly designed blinds. Skewers snared small animals in holes and tunnels. Hook and line, dip nets, weirs, traps, baskets, harpoons, and even hands were employed to catch fish.

Tools to gather and prepare food were often simple, often ingenious. Simple bows of juniper and serviceberry were used. Sometimes the tips of arrows, made of obsidian, bone, or horn, were poisoned. Digging sticks were fashioned from mahogany or serviceberry wood. Grinding seeds, roots, and meat was done with stone pestles and mortars and thin, oval metates. Willow cups, made of coiled and twined sticks, were used with animal stomachs and basketry to serve as water canteens. Horn, bone, and stone scrapers were used in many ways; hammers and choppers were fashioned from bone awls and broken cobbles. Fire was made with the familiar fire drill.

Fish, game, and insects were dried for storage while small

#### NATIVE AMERICANS

animals were roasted for eating. As with the north Idaho Indians, meat was pulverized and mixed with fat. Spawn eggs were combined with seeds; marrow was scooped out of split long bones. Most foods were stone-boiled or broiled over the fire on forked sticks. To parch seeds, the Indians layered them in baskets hung over hot coals.

The Northern Paiute lived in frame structures of pine, poplar, or willow pole construction sheathed with tule mats, usually either domed or tripodal. In winter they added extra matting for additional protection. As with the Shoshoni-Bannock, their communities often included simple sun shades, sweat houses, and menstrual and birth huts.

Elderly Paiute females hovered over an expectant mother to see that her diet was low in fatty foods; a large baby was too hard to deliver. They prepared mostly roots and warmed water for her to eat and protected her from jolts or sudden cold spells. The babe was delivered in a special house with the assistance of midwives, also the practice of northern Indians. The father ritually bathed the child at birth and would often fast until the child's umbilical cord detached. Unlike the northern tradition, the cord was ceremonially buried to ensure that the child would grow up strong. At the time of the birth, the father took a cold bath and a rigorous run. He was forbidden to smoke, gamble, or sweat bathe for five days, and must not hunt or have any contact with the mother for a month. The new mother returned to the family and home three or four weeks after delivery, freshly bathed and clothed in new attire. The father must dress in fresh clothes in honor of the occasion.

The care of the infant was entirely up to the women. A cradleboard was made for the new child which was essentially its environment for the first year. Only if the child grew up well would the cradleboard be reused for the next infant. At the end of the first year, the child graduated to a robe carried on his mother's back. Children were named by the mother's parents, usually at the time they were withdrawn from the cradleboard. Boys were usually named for their grandfathers and girls for their grandmothers. As with most Indian groups, the boys' and girls' activities were closely aligned with their roles as adults. The girls gathered roots and seeds and wood; boys learned the habits of small animals and hunted with relatives. Warfare was insignificant in the social system, in sharp contrast to the Shoshoni-Bannock, whose boys were encouraged to pursue honor in battle.

When the child could walk, he or she was cared for by siblings and grandparents who also lived with the family. Shoshoni-Bannock society was permissive with children, who were rarely whipped for fear of breaking their spirit. If a child struck his father, he was considered brave rather than disrespectful. A child's dreams were considered a foreshadowing of his or her eventual contribution to society. As a result, they were questioned carefully after a night's sleep, and some of the children were allowed to follow their dreams to the mountains for special visions.

While girls faced an abrupt transition as they reached adolescence, boys made gradual steps to manhood, beginning with public honor for their first kill and, in the case of Shoshoni-Bannock, advancing to hunting parties, raids into the Great Plains, and eventually an invitation to join a warrior society. Usually this training culminated with marriage at about age twenty.

The Shoshoni-Bannock girl's experience at puberty was similar to that of the northern and central Indians. But, unlike those aboriginal inhabitants, she did not face taboos of touching her body. Still, her time isolated in a special house was believed to have great significance to her adult personality.

Youth activity following puberty was dominated by courtship. There were many formal dances where boys and girls paired off with little adult supervision. A boy played a flute late at night to draw the girl outside her tent for a tryst. Family marriages were also common. When a young man announced his choice for a mate the negotiations were accomplished by an older family member of either sex. If the prestige and wealth of each family were considered mutually acceptable, the prospective groom awarded the father of the bride-to-be a gift of horses. At the marriage ceremony the father reciprocated. Among Shoshoni-Bannock the girl's family could also initiate marriage negotiations.

Marriage among both Shoshoni and Northern Paiute was extended beyond traditional Indian culture to permit polygyny, polyandry, and what Euro-Americans would describe as marriage of first cousins. Primarily, the arrangements were simply a result of few potential partners. Polyandry, the marriage of one woman to several husbands, was practiced by brothers and the children she bore called all the men father. With the arrival of the horse, these marriages declined since the circle of prospects was widened. Polygyny, the practice of multiple wives for one husband, continued despite the introduction of the horse; in fact, it may have increased because of the slave-raiding practices of the Shoshoni-Bannock. Men who were rich in horses often used their wealth to purchase additional wives, reducing the number of women of marriageable age for the young men to select. They were then forced to marry very young girls or women who were slaves. Because the Shoshoni-Bannock, like most other aboriginal Indians, did not live long lives-in part because of their precarious hunting and warrior activities—a dead brother's wife might be added to an existing family unit. The oldest surviving brother might well be married to all his brothers' surviving wives.

Most of the rituals of mourning employed by the northern Indians were also employed by the Shoshoni-Bannock. At burial, the corpse was placed with the head to the west and shamans performed rites to protect the surviving family members from the ghost. Among the Northern Paiutes, where harsh living conditions shortened life expectancy, the mourning family buried the body in a rock shelter, rocky slope, or mountain; they observed mourning periods similar to those of other aboriginals.

Class differences so prominent among the Nez Perce and Shoshoni-Bannock were not an issue to the bands of Northern Paiute. They were few in number and had such meager wealth that class distinction was impractical. Occasionally they were taken as slaves by Nez Perce, Cayuse, and Umatilla and traded throughout the Northwest, or captured by bands of Shoshoni-Bannock.

At the beginning of the nineteenth century white men moved overtly into the Indian territories of Idaho. The Blackfeet, brandishing firearms procured from Canadian trappers, were also systematically terrorizing the Indian camps, stealing horses, and destroying property. The Kutenai, Pend d'Oreille, Coeur d'Alene, Nez Perce, Shoshoni-Bannock, and Northern Paiute frantically traded for guns to protect themselves and occasionally used them against each other. However, years of fairly satisfying relations between Indians and whites were mutually advantageous to the fur traders and natives. Some trappers married Indian women and adopted Indian ways of life. Trading furs to the trappers, the Indians obtained not only guns but knives, tools, traps, fish hooks, kettles, cloth, glass beads, tobacco, and-to later dismay-whiskey. The Hudson's Bay Company, which monopolized the fur industry, eventually eliminated the liquor trafficking.

The Indians of north Idaho were visited by Protestant and Catholic missionaries in the 1830s and 1840s, and thousands of white migrants moved across southern Idaho in the next twenty years on their way to Oregon and California. Except for the Jesuit Coeur d'Alene mission, a post at Fort Hall, and a mountain man or two, no white settlers lived in Idaho for any length of time until 1855. Through the 1860s the aboriginal culture con-

Digitized by Google

tinued to thrive. Living with the advantage of horses and manufactured tools in their primitive environment, the Indians could not have predicted the enormous upheaval ahead for them and their families.

The "Indian summer" then suddenly ended with gold rushes and white settlements. Irrigated farms, white men raising stock, telegraph lines, and railroads intruded on the life natives had known for centuries. Bewildered by the white demand for ownership of land signified by pieces of paper, and pushed from their traditional hunting and fishing grounds, the Indians responded with bows and arrows and gunfire. A tragic sequence of provocations and wars resulted in the inevitable internment of Indians on reservation lands. Governed by vacillating national policies that were administered by insensitive political appointees, the Idaho Indian people suffered the indignities imposed to control "savages."

Little remains of a varied but productive culture that nurtured Indian bands for hundreds, even thousands, of years. When Idaho Indians gave up their lands, they also gave up the only life they knew. They have sought in recent years to respond to the challenge of finding a bridge between the past and the present.<sup>5</sup>

## CHAPTER THREE: SOURCES

The finest sources on Idaho Indians in historic times are Deward E. Walker, Jr., Indians of Idaho (Moscow: University Press of Idaho, 1978); Sven Liljeblad, Indian Peoples of Idaho (Pocatello: Idaho State College, 1957); Patricia K. Ourada, ed., Indian Peoples of Idaho (Boise: Boise State University Press, 1975); Sven Liljeblad, The Idaho Indians in Transition, 1805–1960 (Pocatello: Idaho State University Museum, 1972); and Deward E. Walker, Jr., Myths of Idaho Indians (Moscow: University Press of Idaho, 1980). In addition to these there are chapters in most Idaho histories, including Beal and

Digitized by Google

Original from UNIVERSITY OF MICHIGAN 55

Wells, History of Idaho, 1:29–59 (written by Sven Liljeblad); Defenbach, Idaho: The Place and Its People, 1:41–78; Brosnan, History of the State of Idaho, 23–34; James H. Hawley, History of Idaho: The Gem of the Mountains, 4 vols. (Chicago: S. J. Clarke Publishing Co., 1920), 1:31–50; Thomas Donaldson, Idaho of Yesterday (Caldwell: Caxton Printers, 1941), 276–335; and Floyd R. Barber and Dan W. Martin, Idaho in the Pacific Northwest (Caldwell: Caxton Printers, 1956), 111–18.


Several books on Indians in the Northwest and Great Basin treat Idaho Indians. They include Robert H. Ruby and John A. Brown, Indians of the Pacific Northwest: A History (Norman: University of Oklahoma Press, 1981); Robert F. and Yolanda Murphy, "Northern Shoshone and Bannock," in Warren L. D'Azevedo, ed., Handbook of North American Indians: Great Basin; John R. Swanton, The Indian Tribes of North America (Washington, D.C.: Government Printing Office, 1953); Francis Haines, Indians of the Great Basin and Plateau (New York: G. P. Putnam's Sons, 1970); and Omer Stewart, Indians of the Great Basin: A Critical Bibliography (Bloomington: Indiana University Press, 1982).

Histories of particular Indian nations include: Paul E. Baker, The Forgotten Kutenai (Boise: Mountain States Press, 1955); Century of Survival: A Brief History of the Kootenai Tribe of Idaho (Bonners Ferry: Kootenai Tribe, 1990); John Fahey, The Kalispel Indians (Norman: University of Oklahoma Press, 1986); Francis Haines, The Nez Perces: Tribesmen of the Columbia Plateau (Norman: University of Oklahoma Press, 1955); Alvin M. Josephy, Jr., The Nez Perce Indians and the Opening of the Northwest, abridged edition (Lincoln: University of Nebraska Press, 1979); Edward Dorn, The Shoshoneans: The People of the Basin Plateau (New York: William Morrow Co., 1966); Virginia Cole Trenholm and Maurine Carley, The Shoshonis: Sentinels of the Rockies (Norman: University of Oklahoma Press, 1964); Brigham D. Madsen, The Bannock of Idaho (Caldwell: Caxton Printers, 1958); Brigham D. Madsen, The Lemhi: Sacajawea's People (Caldwell: Caxton Printers, 1979); Brigham D. Madsen, The Northern Shoshoni (Caldwell: Caxton Printers, 1980); Hank Corless, The Weiser Indians: Shoshoni Peacemakers (Salt Lake City: University of Utah Press, 1990).

Helpful scholarly articles include: Alvin M. Josephy, Jr., "Origins of the Nez Perce People," *Idaho Yesterdays*, 6 (Spring 1962):2–13; Albert W. Thompson, "Coeur d'Alene: The Names Applied to Tribe and Lake," *Idaho Yesterdays* 21 (Winter 1978):11–15; J. C. Yerbury, "Kootenay Linguistics: An Unsolved Mystery," *Idaho Yesterdays* 22 (Spring 1978):11–15; Clifford M. Drury, "Lawyer, Head Chief of the Nez Perce 1848–1875," *Idaho Yesterdays* 22 (Winter 1979):2–12; Omer C. Stewart, "The Shoshoni: Their History and Social Organization," *Idaho Yesterdays* 9 (Fall 1965):2–5, 28; and Haruo Aoki, "What Does Chopunnish Mean?" [origin of the name Nez Perce], *Idaho Yesterdays* 10 (Winter 1966–67):10–11.

Although not specifically focused on Idaho Indians, the life of other Indian women is discussed in Gretchen M. Bataille and Kathleen Mullen Sands, *American Indian Women: Telling Their Lives* (Lincoln: University of Nebraska Press, 1984); and John Upton Terrell and Donna M. Terrell, *Indian Women of the Western Morning: Their Life in Early America* (New York: The Dial Press, 1974).

Digitized by Google



10.


11.

10. Native American camps like this one on the Snake River, near Lewiston, featured tipis in a circle with a large tent in the center. UIL 6-24-7B.

11. This 1904 photo shows five Coeur d'Alene women mounted for a horse race. ISHS 1875-K.

Original from UNIVERSITY OF MICHIGAN

58




12. Kutenai in Hope, Idaho. ISHS 79-128.37/A.



13.

Digitized by Google

# NATIVE AMERICANS



15.

13. This proud young Nez Perce chief wears a feather headdress indicating his rank; a decorated tomahawk and ermine skins on his arm symbolize prowess. C. J. BROSNAN COLLECTION, UIL 6-24-1AB. 14. Sophie and James Reuben, shown in regalia with their horses, were Nez Perce Indians. ISHS 656.

15. A 1904 scene of a Nez Perce tribal powwow. ISHS 1875-L.

Digitized by Google

Original from UNIVERSITY OF MICHIGAN 61



16.

16. Ah-Yah-Toe-Tuhn, a Nez Perce woman, is gathering camas, the root of which she dried and ground into a meal. ISHS 3793.11.



17.

17. W. H. Jackson photographed these three Shoshoni women and baby on a cradleboard in Indian Dick's lodge on October 10, 1878. USHS.



18. Shoshoni Indians, mounted and on foot, about 1878. USHS.

# CHAPTER FOUR

# The First Explorers: Lewis and Clark

N 1801 newly elected President Thomas Jefferson, always fascinated with western North America, began planning an expedition to explore the West. He employed twenty-six-year-old Meriwether Lewis as a private secretary, intending to prepare him to lead the expedition. Born on his family's plantation in Albemarle County, Virginia, Lewis had enlisted in the state militia at the age of twenty and soon advanced to the rank of captain. Most of his service was on the then western frontier beyond the Alleghenies, where he acquired experience with the wilderness and with aborigines. At Jefferson's urging Lewis was given special scientific and technical training from the faculty of the University of Pennsylvania; he collected equipment and supplies and studied maps of the West.

When the enterprise was secretly approved by Congress in January 1803 and Lewis was designated commander, he invited William Clark to join him as co-leader. Clark, who was also born on a Virginia plantation, was the younger brother of George

65



Rogers Clark, hero of the American Revolution in the West. Four years older than Lewis, William Clark had been commissioned a lieutenant in the army in 1792, had fought under General Anthony Wayne in the battle of Fallen Timbers, and had been an acquaintance of Lewis in a campaign in 1795–96. He was a mapmaker, had experience fighting Indians, and was a skillful negotiator with them. Clark eagerly accepted the assignment and was henceforth treated as a captain. The two men acted as equals on the journey.

The expedition was charged with exploring the Missouri River to its source in the Rocky Mountains and then proceeding down the nearest westward-flowing stream to the Pacific. The explorers would not only prepare the way for the extension of the American fur trade to the tribes throughout the area, but also advance geographical knowledge of the continent. Reflecting Jefferson's interest in natural science, the party was to gather information about plants, animals, fossils, soils, and geology and to report on the Indian cultures the explorers encountered.

Twenty-eight-year-old Lewis left for the West on July 5, 1803, two months after the United States had gained possession of much of that region by the Louisiana Purchase. He picked up Clark and several recruits at Louisville, Kentucky, and then ascended the Mississippi to Camp Wood River, Illinois. The party remained at the junction with the Missouri River not far from St. Louis throughout the winter of 1803-4, recruiting and training their men, gathering supplies and equipment, and collecting information from traders and boatmen familiar with the Missouri. In addition to Lewis and Clark the permanent exploring party in April 1804 included twenty-seven unmarried soldiers, a half-Indian hunter and interpreter named George Drouilliard (often anglicized to Drewyer), and Clark's black slave, York. In addition, a corporal, five privates, and several French boatmen were to accompany the expedition the first season and then return with its records and scientific specimens.

The "Corps of Discovery" began its journey on May 21, 1804. By October the group had reached the villages of the Mandan and Minnetaree Indians near the mouth of the Knife River in North Dakota. They built a log fort and remained there for the winter. Now numbering thirty-three persons, they resumed their journey on April 7, 1805. They took with them as an interpreter Toussaint Charbonneau, his young Shoshoni wife, Sacagawea, and her baby, Jean Baptiste, born two months earlier.<sup>1</sup>

On June 13, 1805, the expedition reached the Great Falls of the Missouri, where the river tumbled downward almost 100 feet. After a month portaging their goods around the obstacle the explorers headed through wild mountain country to Three Forks, northeast of present Bozeman in southwestern Montana. They named the streams that joined to form the Missouri the Jefferson, Madison (after James Madison, Jefferson's Secretary of State), and Gallatin (after Albert Gallatin, Jefferson's Secretary of the Treasury). Lewis and Clark chose to follow the northernmost of the streams, the Jefferson, which Sacagawea claimed would take them to her Shoshoni people; she had been captured by the Minnetarees at Three Forks and knew the approximate direction and distance to her homeland. Following the Jefferson and its tributaries, the Corps came to what the Shoshoni called Beaver Valley, where a prominent cliff bears a strong resemblance to a beaver. Thirty miles farther they reached the head of the valley, Beaverhead (the site of Dillon, Montana); the stream is also named the Beaverhead.

At this point, on August 9, 1805, Lewis and three companions left the main expedition. Not hindered by boats or baggage, they reached the headwaters of the Missouri near Armstead, just a few feet below Lemhi Pass. On August 12 they stood on the summit of the Continental Divide. It was the first time the eyes of a white man had beheld any part of the state of Idaho—the last of the fifty states to be seen by a Euro-American. It was also an event that the United States could use in claiming the right of

Digitized by Google

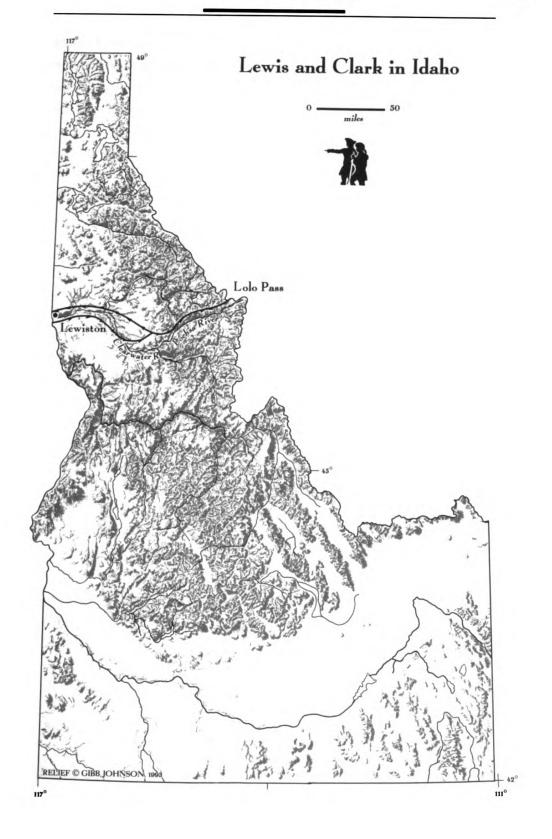
discovery to the "lower" part of Oregon Country, which was not part of the Louisiana Purchase. On this historic day, Drouilliard crossed the divide into present-day Idaho. Significantly, the nation's flag was erected on Idaho soil on that first day of its recorded history.<sup>2</sup>

Did Lewis appreciate the drama of this accomplishment? He did. Here are the words in his journal of August 12:

The road took us to the most distant fountain of the waters of the mighty Missouri in search of which we have spent so many toilsome days and restless nights. Thus far I had accomplished one of those great objects on which my mind has been unalterably fixed for many years. Judge then of the pleasure I felt in allaying my thirst with this pure and ice-cold water which issues from the base of a low mountain or hill of a gentle ascent for one-half a mile. The mountains are high on either hand, [but] leave this gap at the head of this rivulet through which the road passes. Here I halted a few minutes and rested myself.... After refreshing ourselves, we proceeded on to the top of the dividing ridge [Continental Divide] from which I discovered immense ranges of high mountains still to the west of us [in Idaho] with their tops partially covered with snow. I now descended the mountain about three-fourths of a mile, which I found much steeper than on the opposite side, to a handsome bold running creek of cold clear water. Here I first tasted the water of the great Columbia river.<sup>3</sup>

The spot where Lewis and his partners crossed the divide is now known as Lemhi Pass and in itself is not impressive. With an elevation of 7,373 feet, Lemhi Pass is a ridge only slightly lower than the ground on either side. To the east is the arid country of Montana; to the west, across the Lemhi River some twenty miles distant, is the northern projection of Idaho's Lemhi Range.

Lewis determined that the western slope of the divide was



Digitized by Google Original from UNIVERSITY OF MICHIGAN Original from

69

very steep. The creek below the men, later named Agency Creek after the Lemhi Indian Agency, was 3,900 feet below the pass. Sure that this creek eventually ran into the Columbia and on to the Pacific Ocean, Lewis and his associates followed the stream for a short distance, then crossed hills and hollows into the ravine formed by Pattee Creek, where they camped on the night of August 12.

The next day the men took the Indian trail west and that afternoon spied an Indian on horseback; frightened, the rider quickly fled. As the whites rounded a hill, they came upon three "Snake" (Shoshoni) women. One started to run; an older woman and girl about twelve, sure that they would be killed, sat on the ground with bowed heads. Captain Lewis tried to reassure the old woman, who called back the one trying to escape. Lewis then painted the cheeks of all three with vermillion rouge, a sign of peace, and gave them gifts of beads and awls and a small mirror. The captain was able to convey to them that he wished them to lead his party to their camp. They walked about two miles, where they met about sixty mounted men. The women informed the warriors of Lewis's peaceful intentions and exhibited the gifts they had received. There were more presents, embraces, and smoking, and the whole party traveled about four miles farther to the Indian camp in "a pretty little meadow" on the bank of the Lemhi River-a tributary of the Salmon-about seventeen miles south of present-day Salmon City. (The river, valley, and pass were later given the name Lemhi by Mormons, who settled the region in 1855.) Lewis noted the Shoshoni custom of removing their moccasins before they would receive or smoke the pipe, indicative, he wrote, "of a sacred obligation of sincerity in their profession of friendship... as much as to say that they wish they may always go barefoot if they are not sincere; a pretty heavy penalty if they are to march through the plains of their country."4

The "Snakes," as Lewis and Clark referred to them, were



actually Shoshoni. Half-starved, they were in wretched condition. In the days before horses they had held their own against the Blackfeet and Minnetarees, but when the Blackfeet had obtained guns from English traders the Shoshoni had been driven in terror into their mountain retreat where hunting was poor. As their leader, Cameahwait ("He who does not walk"), told Lewis, they had been compelled to hide themselves "in these mountains and live on roots and berries as the bear do."<sup>5</sup> Lewis and his party were the first white men the band of about five hundred had ever seen, and all eyes were fixed upon them every minute. The men were fed cakes of serviceberries and chokecherries, which was all the food the Shoshoni had.

Lewis worked to persuade Cameahwait to accompany him back over the divide with sufficient horses to supply the main party for the return expedition over the pass. The suspicious Shoshoni would agree, then change their minds. Four days later, on August 16, Lewis reached the Beaverhead (Armstead), expecting to find Clark and the twenty-eight men in the main company. However, Clark, weary and ill, was still struggling with his canoes up the winding Beaverhead Creek. Lewis sent out a search party to find him.

The next day, August 17, was a happy reunion. As the stillfatigued, red-haired Clark was walking with Charbonneau in advance of the canoes, Sacagawea, who was ahead of the leader, suddenly rushed forward "to dance and show every mark of the most extravagant joy, turning round to him and pointing to several Indians, sucking her fingers at the same time" to indicate that among these people she had been suckled as a baby.<sup>6</sup> Coming toward them were several Shoshoni who had come with Lewis, and the expedition's half-breed hunter, Drouilliard, this time in Indian costume. Sacagawea recognized her people by their dress and manner of wearing their hair.

As the group drew closer to the Beaverhead camp, a Shoshoni woman made her way through the crowd toward Sacagawea. The two recognized each other as childhood companions who had been taken prisoners three or four years earlier at Three Forks by the Minnetarees. The young Shoshoni woman had later escaped and returned to her homeland while Sacagawea had been passed on to the Hidatsa and then to Charbonneau. As the chronicle says: "They [the two young women] embraced with the most tender affection." There followed a salmon and berry feast, the solemn removal of moccasins, and the passing of the peace pipe.

In the ensuing council meeting, Lewis and Clark sent for Sacagawea so she could interpret. She had only begun the translation when she recognized the "chief," Cameahwait, as her brother (or cousin).<sup>7</sup>

She instantly jumped up and ran and embraced him, throwing over him her blanket and weeping profusely. The chief was himself moved, though not in the same degree. After some conversation between them she resumed her seat, and attempted to interpret for us, but...she was frequently interrupted by her tears. After the council was finished [she] learned that all her family were dead except two brothers, one of whom was absent, and a son of her eldest sister, a small boy, who was immediately adopted by her.<sup>8</sup>

Sacagawea was born of a Shoshoni leader's wife in the Bitterroot Mountains not far from Salmon, Idaho. At about age twelve, during a Shoshoni hunt into Montana for buffalo, she and her friend were captured by a party of Minnetaree Indians. They traded her to the Hidatsa Indians, and she was purchased or won from them on a wager by Toussaint Charbonneau, a French-Canadian living with the Hidatsa. Charbonneau, who was a fur trader with the North West and American Fur companies, took her to wife. When Lewis and Clark met him, Charbonneau had three Indian wives, of whom the youngest was Sacagawea. Her

Digitized by Google

Hidatsa captors named her Sakagawea, meaning Bird Woman. The babe she carried on her back throughout the journey, her first child, was named Jean Baptiste Charbonneau, but Sacagawea called him Pomp or Pompey, a term of endearment expressing hope that he might become a head person or leader. Captain Clark acknowledged the importance of this sixteen-year-old woman to the expedition in his journals: "The wife of Shabono [Charbonneau] our interpreter we find reconciles all the Indians as to our friendly intentions—a woman with a party of men is a token of peace."

Sacagawea's most significant contribution was establishing friendly relations with the Shoshoni, from whom the party had to secure horses and guides to continue the journey on to the Columbia. The Americans argued that they would provide ample compensation and that the result of their mission would be to open commerce with peoples to the east and west that would be mutually beneficial.<sup>10</sup>

While that request was being negotiated at Beaverhead, Clark and eleven men left on August 18 to accompany the Shoshoni back to Idaho. The party confirmed that the Lemhi flowed into a larger stream, the Salmon. Continuing on, they found the Salmon was not a good route. The mountains on each side were "eternally covered with snow." The river tumbled into steep canyons that could not readily be navigated by boat; perpendicular and jutting rocks hemmed in the river, so that a company could not pass along the shore. Clark sent Lewis a note that the Salmon was not passable; another route should be chosen. After conversations with the Shoshoni, Lewis came to the same conclusion. Both men independently selected the Nez Perce route over the Lolo Trail, 140 miles to the north, which the Shoshoni had advised against.<sup>11</sup>

With Sacagawea's urging, Cameahwait and his band agreed to provide the horses necessary for the northern passage. Lewis and the main party returned to Idaho on August 26 to catch up with Clark and head for the Lolo Trail. The Lemhi Shoshoni headed east on their annual fall hunting trip. Sacagawea tearfully bade her people goodbye and accompanied her husband and the explorers on toward the Pacific.

The expedition, now consisting of the original thirty-three plus six Shoshoni, headed west again. The captains had been able to secure twenty-nine horses. They followed the Lemhi Valley to the Salmon River, moved along the valley to Tower Creek, and worked their way up that bank for four miles to where they reached the valley of the North Fork of the Salmon. Over what one of their party called "the worst road ever traveled," they reached the summit of the Bitterroots on September 4 and left Idaho. They had found the going difficult: "High mountains closed the creek on each side and obliged us to take the steep sides of the mountains—so steep that the horses could scarcely keep from slipping down. Several slipped and injured themselves very much.... [we had] but little to eat."12 They went over Saddle Mountain, west of Lost Trail Pass to the headwaters of the Bitterroot River and then down the Bitterroot Valley into Montana. There they encountered a camp of four hundred Flatheads or Salish with five hundred horses on their way to join the Shoshoni in the buffalo grounds.

The Lewis and Clark expedition continued down the Bitterroot to the mouth of Lolo Creek, about ten miles southwest of present-day Missoula. Heading south and west up Lolo Creek, they crossed the Bitterroot range on the Lolo Trail, reentering Idaho on September 13. They were now about two hundred miles north and a little west of Lemhi Pass, on a trail used by the Nez Perce when they went east to hunt buffalo.

The Corps now experienced the worst privations and greatest hardships of the entire expedition. On September 14 they crossed a very high, steep mountain on a trail "excessively bad and thickly strewn with fallen timber and pine, spruce, fir, hackmatack, and tamarack. Steep and stony, our men and horses much fatigued."<sup>13</sup> The next day was just as bad: Proceeded on down the right side of Koos-koos-key River [Clearwater] over steep points, rocky and bushy as usual...ascend[ing] a mountain, winding in every direction to get up the steep ascents....Several horses slipped and rolled down steep hills, which hurt them very much. The one which carried my desk and small trunk turned over and rolled down a mountain forty yards and lodged against a tree, broke the desk....From this mountain [top] I could observe high rugged mountains in every direction as far as I could see.<sup>14</sup>

Here was an incident typical of those that delayed them:

Frazier's horse fell from this road in the evening and rolled with his load near a hundred yards into the creek. We all expected that the horse was killed but to our astonishment when the load was taken off him he arose to his feet and appeared to be but little injured. In twenty minutes he proceeded with his load. This was the most wonderful escape I ever witnessed. The hill down which he rolled was almost perpendicular and [was] broken by large irregular and broken rocks.<sup>15</sup>

Snow fell all day on September 16. They had difficulty finding their way. Delayed in the rugged Bitterroots, short of food, and at the mercy of a confused Indian guide, the expedition split, with Captain Clark taking six men to travel ahead.

After a week, Clark's party entered the open valley of the Clearwater to vistas of the Camas Prairie and Craig Mountain to the southwest. On September 20 they encountered three Indian boys, to whom they gave some small pieces of ribbon, and they soon approached the large Chopunnish (Nez Perce) encampment on Weippe Prairie. The "great chief" was away with a war party, leaving behind the women, who showed signs of fear but presented the expedition with buffalo meat, dried salmon, berries, and bread made of camas roots.

Anxious to establish good relations with the Nez Perce, Clark and a guide went down the creek to the Clearwater, where they found the camp of Twisted Hair, chief of the band. The camp was adjacent to the site of present-day Orofino. Clark gave the Nez Perce leader a presidential medal and smoked with him until after midnight.<sup>16</sup> Then the expedition reunited and journeyed four miles down the river, crossed the Orofino, and established Canoe Camp near the entrance of the North Fork and the site of modern Ahsahka.

The shift in diet from almost no food to the dried salmon and camas flour supplied by the Nez Perce gave the camp dysentery, and they were unable to work or travel. Clark's remedies were strong emetics, the medicine of the day—enough to debilitate those who were perfectly hardy and healthy. Observing this "American shaman" giving powerful medicine, the Indians also crowded around seeking help. Clark gave one Indian some liniment to rub on his knee and thigh for pain; the man recovered and extolled the virtues of the medicines. Near Kooskooske (Lewiston) Clark gave a gentle purgative to a man with a tumor on his thigh, cleaned and dressed the sore, and left him some Castile soap to wash the wound until it got well. "These two cures," wrote Clark, "raised my reputation and gave those natives an exalted opinion of my skill as a physician."<sup>17</sup>

Meanwhile, the men of the expedition settled down near the forks of the Clearwater on September 26 to cut and shape pine trees into dugouts and canoes. Twisted Hair furnished the captains with a white elk-skin map of the country and peoples ahead, showing the junction of the Clearwater and Snake some forty miles below. By October 6 the canoes were completed and the saddles and land equipment cached at Canoe Camp; the company left their horses to the care of the Nez Perces until their return the next spring. The next day they launched their five vessels on the Koos-koos-kie or Clearwater River. To the small stream entering from the north they gave the name of Colter Creek, in honor of John Colter, one of their party.

As the party proceeded down the river the canoes struck

rocks and encountered rapids and eddies that delayed their advance. Their Shoshoni guide and his son left them on October 9 in order to get back to Salmon before snow closed their trail. Reaching the junction of the Clearwater and the Snake, the expedition made camp below the site of Lewiston on the present border between Idaho and Washington. They then left Idaho and continued on to the Columbia. On November 18, 1805, they reached "that ocean, the object of all our labours, the reward of all our anxieties."<sup>18</sup> They built a camp on the south side of the Columbia—Fort Clatsop, above Astoria—and remained the winter.

Lewis and Clark decided the Pacific Ocean was badly named: "It roars like a repeated rolling thunder." They celebrated Christmas by exchanging gifts, firing salutes, shouting, and singing. Their festive dinner consisted of "poor elk, so much spoiled that we eat it through near necessity." They saw a whale, and Sacagawea successfully pleaded "that she had traveled a long way with us to see the great waters, and now that monstrous fish was also to be seen, she thought it very hard she could not be permitted to see either." The winter was dismal; Clark counted only six days of sunshine between January and the last week of March. The men replenished their salt supply by evaporating ocean water; hunted, despite a scarcity of game; and suffered from colds, food poisoning, and Indian thievery. Lewis and Clark gathered and recorded information about the surrounding country and its native inhabitants and planned the expedition's return route.<sup>19</sup>

On March 23, 1806, anxious to be on their way, members of the expedition left Fort Clatsop and followed their original route up the Columbia, then cut across toward the site of Lewiston. On May 5 they returned to the mouth of Colter Creek, now known as the Potlatch, on the site of Arrow Junction. The next day they crossed the Clearwater at a point thirteen miles above modern Potlatch and repossessed the horses they had left with Twisted Hair the previous fall. The horses had been well cared for. They traveled up to the Nez Perce prairie and proceeded southeasterly to Lawyer's Canyon, four miles above Kamiah, where they rested three days. Then they trekked down the canyon, crossed the Clearwater River, established Camp Chopunnish, and waited a month until the snow should melt sufficiently to make the Lolo Trail passable. Because they had established friendships with the Nez Perce the previous fall, their stay was pleasant. Some of the men ventured down to the Salmon River and the Snake River, partly to see the region but mainly to go fishing.

Clark was now faced by an insistent group of patients. A leading man below Lapwai presented him with "a very elegant gray mare" in return for a phial of eye water and a handkerchief. While Clark did not think of himself as possessing medical skills, he decided to "continue this deception" as a means of earning some provisions to replenish their severely depleted stores. He wrote that he gave them nothing that would injure them (the purgatives?), and in many cases his medical and surgical aid was helpful. On May 6, he wrote: "I was busily employed for several hours this morning in administering eyewater to a crowd of applicants. We once more obtained a plentiful meal, much to the comfort of all the party." Five days later he wrote: "Great numbers of Indians apply to us for medical aid, which we gave them cheerfully...scrofula, ulcers, rheumatism, sore eyes, and loss of the use of their limbs were the most common cases among them." Clark and the men also amused themselves "showing them the power of magnetism, the spy glass, compass, watch, air gun, and sundry other articles equally novel and incomprehensible to them."20 A generation later, these memories still alive, the Nez Perce would ask for missionaries to show them more of the white man's ways.

A group was ready to leave for the East on June 9, when the level of the Clearwater indicated that the melting snows would

Digitized by Google

make crossing the mountains possible. The party moved to Weippe Prairie, hoping they might be able to proceed. Against the advice of the Indians, they left five days later with sixty-six horses. That was a serious mistake; the next fifteen days were a nightmare. Snow twelve to fifteen feet deep made the trail hard to follow, and the air was cold and damp. If a horse slipped crossing the precipices, they would lose it forever. The group returned and waited. They set out again on June 24, this time with three Nez Perce guides. Despite the heavy snow on the mountains, the Indians proved to be "admirable pilots," and they made their way through.<sup>21</sup>

The party reached the Lolo Summit on June 29 and crossed the divide the next day, leaving Idaho and arriving at the hot springs on the Montana slope, where they delightedly bathed in the warm waters.

Lewis and Clark and company experienced many firsts in Idaho. They were the first white men to cross the Lemhi and Lolo passes and the Bitterroot Valley, and the first Euro-Americans to contact the Shoshoni and Nez Perce tribes in their Idaho homelands. They were the first geographers to examine portions of the Lemhi, Lochsa, Clearwater, and Salmon rivers; the first scientists to describe, in something approaching technical language, the grizzly bear, the prairie dog, the pronghorn antelope, the jackrabbit, the black-tailed deer, the mountain goat, and such creatures native to Idaho as the steelhead trout, Clark's nutcracker, and Stellar's jay; the first botanists to collect specimens of the mountain ash, lodgepole pine, and bluebunch wheatgrass. And they were the first non-Indians to feast on camas and huckleberries—both on the same day, September 20, 1805.<sup>22</sup>

They had lived with and established friendly relations with the "Snake" and Nez Perce Indians, an association that was important in the later settlement of Idaho. They had also prepared the way for the St. Louis fur trade to reach up the Missouri toward the Snake country, so important in the next stage of Idaho's development. And they had laid the foundation for the coming of missionaries in the 1830s.<sup>23</sup>

When the expedition reached the mouth of Lolo Creek on July 3, the explorers split. With nine men Lewis went north to Great Falls and then ventured along the Marias River as far as Cut Bank Creek in northern Montana before descending the Missouri. Clark and the rest of the company returned to Three Forks, north of Dillon, and then went down the Yellowstone River. The two groups reunited a few miles below the mouth of the Yellowstone on August 12 and then as a group hurried down the Missouri.

When Lewis and Clark reached the Mandan village near Bismarck, Dakota, Charbonneau and Sacagawea remained with their people. Sacagawea's history from that moment is not certain. The usually accepted view is that she accompanied Charbonneau to St. Louis about 1809, then two years later left her son with Clark and returned upriver with her husband. She fell victim of a "putrid fever" at Fort Manuel late in 1812.<sup>24</sup>

Sacagawea's son Jean Baptiste was educated by William Clark at a Catholic academy in St. Louis. When he was eighteen, he met Prince Paul of Wurttemberg, who was in the west on a scientific expedition, and lived at his castle near Stuttgart for several years. Baptiste later served with the American Fur Company, working with the Robidoux fur brigade in the Utah-Idaho region. He attended the great fur rendezvous of 1833 on the Green River. Several years later he accompanied Sir William Drummond Stewart, a Scottish nobleman, on a pleasure trip to the Rockies via South Pass to the Green River and then north into the Yellowstone country. When the Mexican War began he was guide for Colonel Philip St. George Cooke and his Mormon Battalion on its trek from Santa Fe to San Diego. In California he was alcalde (mayor) for the mission of San Luis

Rey, then went to the gold fields on the American River. In the 1860s he joined the miners' gold rush to Montana but died en route near Jordan Creek, just west of Idaho, probably of Rocky Mountain fever. Charbonneau lived well in two worlds, at home both in educated white circles and on the frontier among his native people.<sup>25</sup>

A second significant personality connected with the expedition was John Colter, one of the nine young men who enlisted for the expedition in 1803. Only a private, he was given dangerous and responsible assignments. When the expedition returned to the Mandan villages in 1806 he was released and joined two fur traders on their way up the Missouri. For four years he was a mountain man in the northern Rockies, during which time he had two narrow escapes from the Blackfoot Indians (including an 1808 encounter in which he ran naked in terror six miles over a thorn-covered plain to find a hiding place under a raft of driftwood). Having been witness to the thermal phenomena of the region, Colter is sometimes given credit for the discovery of Yellowstone National Park.<sup>26</sup>

Minus Sacagawea, Baptiste, and Colter, the party arrived at St. Louis on September 23, 1806, after twenty-eight months' absence. They had long since been given up for lost by nearly everyone except Thomas Jefferson. There was an appropriate celebration.

Lewis was appointed governor of Louisiana Territory and served for two years. In 1809, during a journey to Washington, D.C., he died under mysterious circumstances—probably suicide. Clark was appointed brigadier general of militia and superintendent of Indian affairs for Louisiana Territory, with headquarters in St. Louis. In 1813 he became governor of Missouri Territory, and for several years he was government negotiator for Indian treaties. He died in 1838. Clark's slave, York, returned to Virginia, where he lived to a "ripe, old age."

Lewis and Clark's Corps of Discovery had not found, as Jefferson had half expected, a waterway across the continent, but it had accumulated an enormous wealth of observations, valuable maps, and priceless animal, plant, and mineral specimens, and had left a record of decency and fair play in dealing with Indian peoples. Only one of the Corps had died, of "bilious colic" (ruptured appendix), three months after the expedition began. Dr. Samuel Mitchill, one of the men who had helped Lewis gather information before the expedition was launched, expressed the common feeling that the trip was "a rare performance. It does honour to our national enterprize."<sup>27</sup>

The 8,000-mile journey had opened up the trans-Mississippi West to the American people, and the Corps's experiences offered a fresh approach to American Indians and their way of life.<sup>28</sup> Not only had the explorers taken part in a romantic and stirring event, but they had kept daily journals of their discoveries, impressions, and activities, thus enabling subsequent generations to relive this national epic in words written by men who were both observant and thrilled by the story.<sup>29</sup> As Bernard DeVoto, that devoted student of the expedition, wrote, "It satisfied desire and it created desire: the desire of a westering nation."<sup>30</sup>

## CHAPTER FOUR: SOURCES

Several editions of the fascinating and comprehensive Lewis and Clark journals have been published. The first full publication was Reuben G. Thwaites, ed., Original Journals of the Lewis and Clark Expedition 1804–1806, 8 vols. (New York, 1904–5; reprinted in 7 vols., New York: Antiquarian Press, 1959). Important extracts from that original edition were published in Bernard DeVoto, The Journals of Lewis and Clark (Boston: Houghton Mifflin Co., 1953). A new edition of the journals in the process of publication is Gary E. Moulton, ed., The Journals of the Lewis and Clark Expedition, 7 vols. to date of

82

a projected 11 vols. (Lincoln: University of Nebraska Press, 1983–). The crossing of Idaho in 1805 is in volume 5.

Other informative sources include: Elliot Coues, The History of the Expedition Under the Command of Lewis and Clark (New York: Francis P. Harper, 1893); Bernard DeVoto, The Course of Empire (Boston: Houghton Mifflin Co., 1952); Donald Jackson, Among the Sleeping Giants (Urbana: University of Illinois Press, 1987); John Logan Allen, Passage Through the Garden: Lewis and Clark and the Image of the American Northwest (Urbana: University of Illinois Press, 1975); William H. Goetzmann, Exploration and Empire: The Explorer and Scientist in the Winning of the American West (New York: Alfred A. Knopf, 1966); William H. Goetzmann, New Lands, New Men: America and the Second Great Age of Discovery (New York: Viking Press, 1986); Donald Jackson, ed., Letters of the Lewis and Clark Expedition with Related Documents, 1783-1854, 2nd ed., 2 vols. (Urbana: University of Illinois Press, 1978); David F. Hawke, Those Tremendous Mountains: The Story of the Lewis and Clark Expedition (New York: W. W. Norton & Co., 1980); James P. Ronda, Lewis and Clark Among the Indians (Lincoln: University of Nebraska Press, 1984); Olin D. Wheeler, The Trail of Lewis and Clark, 1804-1806, 2 vols. (Hartford, 1870); John Bakeless, Lewis and Clark, Partners in Discovery (New York, 1947); Paul R. Cutright, Lewis and Clark: Pioneering Naturalists (Urbana: University of Illinois Press, 1969); John Bakeless, The Journals of Lewis and Clark (New York: New American Library, 1964); and a charmingly illustrated book for juveniles by an Idaho teacher: Ronald K. Fisher, West to the Pacific: The Story of the Lewis and Clark Expedition (Coeur d'Alene: Alpha Omega, 1989).

A splendid article summarizing these and other publications is Gary E. Moulton, "On Reading Lewis and Clark: The Last Twenty Years," *Montana: The Magazine of Western History* 38 (Summer 1988):28-39.

Western and Pacific Northwest histories that contain substantial accounts of Lewis and Clark include Dorothy O. Johansen and Charles M. Gates, *Empire of the Columbia*, 2d ed. (New York: Harper & Row, 1967), 72–81; Carlos A. Schwantes, *The Pacific Northwest:* An Interpretive History (Lincoln: University of Nebraska Press),



47-53; Ray Allen Billington, Westward Expansion: A History of the American Frontier, 2d ed. (New York: The Macmillan Co., 1960), 446-50; LeRoy R. Hafen and Carl Coke Rister, Western America: The Exploration, Settlement, and Development of the Region beyond the Mississippi, 2d ed. (Englewood Cliffs, N.J.: Prentice-Hall, 1950), 173-81; Thomas D. Clark, Frontier America: The Story of the Westward Movement, 2d ed. (New York: Charles Scribners Sons, 1969), 243-46; George W. Fuller, A History of the Pacific Northwest (New York: Alfred A. Knopf, 1931), 61-76; David Lavender, The Rockies (New York: Harper & Row, 1968), 40-49.

Histories of Idaho that have chapters or sections on Lewis and Clark include: Beal and Wells, *History of Idaho*, 1:60-77; Defenbach, *Idaho: The Place and Its People*, 1:80-96; Peterson, *Idaho: A Bicentennial History*, 24-32; Brosnan, *History of the State of Idaho*, 39-50. I have been particularly helped by the Beal and Wells chapter. See also Ralph S. Space, *The Lolo Trail* (Lewiston: Printcraft, 1970), and Roy E. Appleman, *Lewis and Clark: Historic Places Associated with Their Transcontinental Exploration* (Washington, D.C.: National Park Service, 1975).

Articles that focus on the experience of the expedition in Idaho include three by John J. Peebles: "Rugged Waters: Trails and Campsites of Lewis and Clark in the Salmon River Country," *Idaho Yesterdays* 8 (Summer 1964):2-17; "On the Lolo Trail: Route and Campsites of Lewis and Clark," *Idaho Yesterdays* 9 (Winter 1965-66): 2-15; and "The Return of Lewis and Clark," *Idaho Yesterdays* 10 (Summer 1966):16-27. The three Peebles articles were combined and published by the Idaho State Historical Society in 1966 under the title Lewis and Clark in Idaho.

Also informative are John E. Rees, "The Shoshoni Contribution to Lewis and Clark," *Idaho Yesterdays* 1 (Summer 1958):2-13; and Robert C. Carriker, "Following the Trail of the Captains: The Journals of the Lewis and Clark Expedition at Midpoint," *Idaho Yesterdays* 33 (Summer 1989):25-30.

On Sacagawea, the two principal sources are Harold P. Howard, Sacajawea (Norman: University of Oklahoma Press, 1971), and Grace

Digitized by Google


R. Hebard, Sacajawea: Guide of the Lewis and Clark Expedition (Glendale, Calif.: Arthur H. Clark Co., 1933, 1957). An assessment of the legend is provided in C. S. Kingston, "Sacajawea as Guide: The Evaluation of a Legend," *Pacific Northwest Quarterly* 35 (January 1944):3-18.

### (photos on next page)

19. Meriwether Lewis planned the great expedition to the Pacific and helped realize Thomas Jefferson's dream of a United States reaching from ocean to ocean. Lewis was probably the first white man to set foot on Idaho land. ISHS.

20. The able companion of Lewis, William Clark, helped conduct the great expedition to the Pacific Coast. He was later territorial governor of Missouri. ISHS.

21. A 1931 painting by M. L. Bailey shows the encampment of Lewis and Clark near Tolo Lake where the first United States flag was raised in Idaho in 1805. The Lemhi Mountains and Lemhi Pass are in the background. ISHS 2837.



21.

Digitized by Google

Original from UNIVERSITY OF MICHIGAN

20.

# CHAPTER FIVE

# Fur Traders and Early Explorers

UST two years after Lewis and Clark had left Idaho, one of the great geographers of all time, David Thompson, arrived and by 1809 had erected the first house used by white men in Idaho. He would be followed by explorer-trappers with such familiar names as Andrew Henry, Wilson Price Hunt, Donald Mackenzie, William H. Ashley, Jedediah Smith, Francois Payette, B. L. E. Bonneville, Nathaniel Wyeth, and Peter Skene Ogden.

David Thompson was born in England of Welsh parents. Orphaned at an early age, he was trained in mathematics at a charity school for poor children in London. At fourteen he was sent to Canada as an apprentice to the Hudson's Bay Company, a British colonizing and trading company chartered in 1670. The company gradually extended its domain westward until it covered 1.4 million square miles of North America—all the lands draining into Hudson's Bay, more than a third of present Canada. While still in his teens, Thompson began mapping the vast

87

Digitized by Google

Original from UNIVERSITY OF MICHIGAN regions west and southwest of his base on Hudson Bay. One of the first whites to deal with the Blackfeet and other Indians living in the borderlands between present-day Montana and Canada, he may have supplied some tribes with their first firearms.

In 1797 Thompson left the Hudson's Bay Company to work for its principal competitor, the North West Company. Organized in 1784 with headquarters in Montreal, the North West Company directed the exploration of much of western North America, including the Columbia River and Snake River country. In this employ Thompson crossed the Rocky Mountains via the Saskatchewan River, scouted the Columbia River from its source to its mouth, and established the first fur posts in Idaho and western Montana.

Thompson, whose ventures in the Pacific Northwest had been thwarted by the warlike Piegan (Blackfeet) Indians, was "released" by them after one group of them had been bested by Meriwether Lewis in 1806; their way of avenging defeat by Americans was to assist a Canadian competitor. Thompson established the first fur trading post on the Columbia, Kootenay (Kootenai) House in modern British Columbia, in July 1807. He spent the winter there and then moved south, instituting a trade with the Kutenai and Pend d'Oreille Indians at Bonners Ferry. He and his associates built a log structure on the eastern shore of Lake Pend d'Oreille near Hope, which, together with tents and a lodge, was called Kullyspell House after the Kalispel Indians. The earliest fort in the Pacific Northwest of the United States and the first white habitation in Idaho, the facility was built only three years after Lewis and Clark had traversed the Lolo Trail on their return east.

Thompson was more than a fur trader. He carefully surveyed and mapped the region. Indeed, he apparently switched from Hudson's Bay to the North West Company because the latter enthusiastically supported his exploratory activities. In Idaho, for example, he skirted along the shore of Lake Pend d'Oreille and came to a place that he noted as "A Point of Sand." It became Sandpoint. He crossed the Priest River and continued to what he called "Pointed Heart's Lake." It became Lake Coeur d'Alene. He drew the first map of northern Idaho. A pious man who always carried his Bible, Thompson was an ardent foe of the liquor traffic; he refused to carry alcohol into areas he visited or supply it to the Indians. However, he was happy to supply the Kutenai with rifles to defend themselves against the Blackfeet because the latter had been an obstacle in his development of the Columbia trade. He thought the Kutenai and Coeur d'Alene were industrious people who "pride themselves in their industry, and their skill in doing anything, and are as neat in their persons as circumstances will allow."<sup>1</sup>

After Thompson left to spend the winter at Saleesh (Salish) House, which he built in western Montana, Kullyspell House was left in charge of Finan McDonald, a native of Inverness, Scotland. Tall, athletic, and red-haired, he had been associated with Thompson in the Columbia venture and remained prominent in the Idaho fur trade until his return to Canada in 1826.

During the winter of 1809–10 Thompson, McDonald, and their associates gathered beaver skins, and in April they took out forty-six packs. (A pack or plew consisted of about eighty beaver skins, each worth from \$5 to \$10 depending on size and quality. They were pressed and bound by a large leather thong.) The furs went to Bonners Ferry and on to Montreal and London. Thompson was back briefly at Kullyspell House in 1811, but he soon tracked west past Spokane Falls and established a new post, Spokane House. He returned to north Idaho in the spring of 1812, but then left the area to develop other interests in Montreal. In the four years he was in north Idaho he had explored routes still used by transcontinental railways and highways, opened permanent communication with the East, formed friendly relationships with Indians, and established the fur trade as a reputable business. The second fur outpost pioneered in Idaho was Fort Henry, built beside Henry's Fork or the North Fork of the Snake River. Founder Andrew Henry, a native of Pennsylvania, had moved to Tennessee and then in 1808 to Missouri, where he was a lead miner. In 1809 he became a partner in the Missouri Fur Company organized at St. Louis by Manuel Lisa and others. Their 1809–10 expedition opened up the Three Forks of the Missouri to organized trapping. Impressed with the Lewis and Clark exploration, Lisa had employed John Colter, George Drouilliard, and others before Henry joined him. Henry built a fort at Three Forks, where he was attacked by Blackfeet and grizzly bears. Although Drouilliard and others were killed, Henry managed to send thirty packs of beaver skin down the Missouri to St. Louis.

Henry and his associates crossed a low pass in the Continental Divide into Idaho in 1810 and found what we call Henry's Lake. Impressed with the trapping prospects of the region, he decided to build a post and settled there for the winter. The fort was five miles downstream from St. Anthony on the bench on the west side of Henry's Fork (North Fork) and north of the Teton River. Henry's party struggled through a bitter cold winter. Had they asked the Shoshoni they could have been prepared: the Shoshoni name for the area was "Egin," meaning cold. When the severe winter forced most of the game southward, Henry's party had to subsist mainly on the flesh of their own horses. Nevertheless they were able to secure forty packs of beaver skin in 1810-11. In the spring of 1811 Henry abandoned the site and returned to Missouri. There he occupied himself with other opportunities until 1822, when he returned to the Rockies with William H. Ashley.

Meanwhile, in 1808 John Jacob Astor founded the American Fur Company to free himself from dependence on Canadian and British markets and suppliers and to enable him to trade in furs on the East Coast, in the Pacific Northwest, and in China. His company became the most powerful of the American fur enter-

90

#### FUR TRADERS

prises and made Astor a fortune. A stout and arrogant entrepreneur, Astor built Fort Astoria at the mouth of the Columbia following an expedition from St. Louis. In 1810 he organized the Pacific Fur Company to handle American Fur Company business on the Pacific Coast. After the fort was threatened by a British frigate during the War of 1812, Astor sold the Pacific Fur Company to the North West Company.

Chosen to lead the expedition to the West in 1810 was Wilson Price Hunt, a twenty-eight-year-old businessman from New Jersey who had established a store in St. Louis in 1804. Hunt, the hero of Washington Irving's book *Astoria* (1836) but not an experienced frontiersman, eventually assembled a party of sixtytwo men and one woman with two children. An indispensable member of Hunt's party was Pierre Dorion (or Dorian), son of a Frenchman (the first white settler in South Dakota) and an Indian woman, who brought his Iowa Indian wife (Marie Aiowe, or Iowa) and two young boys aged five and three. Dorion knew Indian sign language.

The company sailed up the Missouri in keelboats and spent the winter of 1810–11 with the Arikaras in South Dakota. There they met with John Colter and three mountaineers who had spent the winter at Fort Henry. Hunt's party went overland through Wyoming and entered Jackson Hole in September 1811, camping on the South Fork of the Snake River (which they called Mad River). French Canadian members of the company called the peaks on the west the Trois Tetons (Three Teats), and that name stuck. Crossing Teton Pass, the party arrived in the Teton Basin at modern Victor, Idaho, and occupied vacant cabins at Fort Henry in October.

Assuming they could float down the Snake to the Columbia, they abandoned their horses at Fort Henry (a monumental blunder) and launched fifteen heavily laden canoes fashioned from cottonwood trees in the area. They voyaged down to Idaho Falls, portaged around it, then on to American Falls for another portage. As they continued down the river they lost one man when a canoe hit a large rock in the rapids several miles west of where Milner Dam is located. "Much goods lost," they recorded. Continuing on to a spot in the Snake River's narrow gorge where a pool at the bottom of the high cascade of water churned so fiercely that it reminded them of a witch's brew, they named it Caldron Linn. They beached the remainder of their canoes and scouted the river chasm (from the bluff above) for thirty-five miles. Another attempt was made, another canoe and its goods were lost, and three other canoes were stuck in the rocks. On November 1, calling this stretch of water the Devil's Scuttle Hole, they abandoned their canoes, dug sixteen caches, and filled them with their remaining goods. Divided into three groups, each left to its own resourcefulness, they proceeded afoot to try different routes to the Columbia. One group returned to Fort Henry to get the horses but gave up before they got there and returned without the animals.

Determined to press on to the Columbia, Hunt and nineteen others, including the Dorions, moved ahead suffering from hunger, thirst, and cold. They were able to induce Indians they encountered to give them some salmon and dog meat. They spent one night in Hagerman Valley, another at the site of Glenn's Ferry, and another at Canyon Creek. Mistakenly they left the river to cross the barren sagebrush plain and would have died of thirst if it had not rained. They followed Donald Mackenzie to the Boise River and forded the Payette and Weiser rivers. There were further losses of goods. Guided by friendly Shoshoni, who furnished them horses, Hunt headed westward across Oregon, missing Hells Canyon and the Seven Devils. Crossing the Blue Mountains and the Grande Ronde Valley, the party navigated the Umatilla to the Columbia and finally reached Fort Astoria on February 15, 1812. A group of them returned by essentially the same route to report to Astor. Traveling as they did along the banks of the Snake, they were the first to cover much of what later became the Oregon Trail.

One group of these trappers, under the leadership of John Reed (sometimes Reid), returned to the Payette River Valley in 1813 to trap beaver. Among them were the Dorions. They put up a log house, and at the junction of the Snake and Boise rivers, near the site of Parma, they established another field post. Early in 1814, Reed and his party became victims of the first massacre by a band of Indians in Idaho history. The Indians killed everyone at the log house and everyone at a post farther down the river-a total of nine men, including Reed and Dorion. They took all the guns and ammunition and headed for the post at Parma, where Marie Dorion and her two boys were staying. Warned by a friendly Indian, she hurriedly gathered up buffalo robes and some buffalo meat and, with her boys, set out on the Hunt trail that led about 260 miles to Walla Walla. Knowing she could not go all the way, she traveled nine days to a lonely spot in the Blue Mountains, built a small hut of pine branches and moss, and lined it with horse skin, padded by snow, to keep out the cold. They remained for fifty-three days until spring, living on dried horsemeat. Setting out once more on the trail, the three crossed the Blue Mountains and found friendly Walla Wallas. After a rest, she told her tragic story to trappers.<sup>2</sup>

Another member of the Hunt Party was red-haired Donald Mackenzie, who had moved from the Highlands of Scotland to Montreal in 1800 and worked for the North West Company. In 1809 he transferred to John Jacob Astor's Pacific Fur Company. As a member of Wilson Price Hunt's expedition, he spent the fall of 1811 exploring above a long stretch of the Snake River from Weiser to Lewiston on his way to Astoria. Under the aegis of the North West Company, which he rejoined in 1816 four years after it took control of Astoria, Mackenzie organized the annual Snake Country expeditions that continued until 1832. This activity laid the foundations for the Snake Country fur trade.

A large man (312 pounds), a skillful trader, efficient admin-

istrator, and trusted Indian negotiator, Mackenzie took crews consisting of Indians, Owyhees (Hawaiians), and whites who produced fur in quantity far beyond expectations. After 1818, when the United States and England agreed to joint occupancy of the Oregon country and the area was open to the citizens of both countries, he operated out of Fort Nez Perce at the junction of the Snake and the Columbia.

In September 1818 Mackenzie set out with a stock of merchandise, 195 horses, 300 traps, and 55 men for the headwaters and many of the tributaries of the Snake River. They set up winter quarters from Boise River to Bear Lake. Alexander Ross, another Scotsman who had been with both Astor and North West and had helped Mackenzie establish Fort Nez Perce, described this Snake country of southwestern and southeastern Idaho in 1818 as follows:

Woods and valleys, rocks and plains, rivers and ravines, alternately met us; but altogether it is a delightful country. There animals of every class rove about undisturbed; wherever there was a little plain, the red deer [elk] were seen grazing in herds about the rivers; round every point were clusters of poplar and elder, and where there was a sapling, the ingenious and industrious beaver was at work. Otters sported in the eddies; the wolf and the fox were seen sauntering in quest of prey; now and then a few cypresses or stunted pines were met with on the rocky parts, and in their spreading tops the raccoon sat secure. In the woods, the martin and black fox were numerous; the badger sat quietly looking from his mound; and in the numberless ravines among bushes laden with fruits, the black, the brown, and the grizzly bear were seen. The mountain sheep, and goat white as snow, browsed on the rocks and ridges, and the big-horn species ran among the lofty cliffs. Eagles and vultures of uncommon size flew about the rivers.<sup>3</sup>

It was not a Garden of Eden. Along one stream (Camas Creek) Mackenzie's trappers became ill from eating the tails of beavers that had fed on certain plants. They named the stream Malade, or Malad, a French word for sick. The name stuck for the river and is still frequently used for the stream above its entry into Magic Reservoir.

Three Owyhees in the expedition were lost. The name, which is English, requires an explanation. When Captain James Cook discovered the Sandwich Islands in 1778, he asked the natives what they called themselves. They responded with a sound that he wrote down as "Owyhees" (later usually spelled "Hawaiians"). After stopping at the islands for food and water, English vessels that plied North American West Coast ports often brought Owyhees along as laborers, and each of Mackenzie's three Snake River expeditions included several. When Mackenzie reached southwestern Idaho, he directed three Owyhees to go south of later Fort Boise to trap in the unexplored watersheds of a large unnamed river. The three disappeared and were assumed killed by the Indians.<sup>4</sup> Those associated with the expedition named the river after them, and later the mountains and the county took the same name (and spelling). Other Owyhees were in the contingent in Old Fort Boise in the 1830s and 1840s.

Mackenzie had intended to establish a permanent base in Boise Valley, but he gave up that plan because of the difficulty of supply and Indian hostility. Many horses were stolen, some of his men were killed, and Mackenzie himself had many narrow escapes. But he persisted and tenaciously worked with Indian bands and their leaders. Much of the problem arose from the raids of Indian groups on each other—the Nez Perce on the Sheepeaters, and the Blackfeet on both Nez Perce and Sheepeaters.

Mackenzie's base during the winter of 1819–20 was Little Lost River. He held a grand council of the Snakes (Shoshoni) and secured their assurance of cooperation with his trapping projects, producing a mutually advantageous commerce. He was also able to establish an Indian truce that enabled the Snakes and British traders to maintain good relations throughout the remainder of the fur-trade period.

When Mackenzie's party of seventy trappers arrived at Fort Nez Perce with the season's return in June 1820, they were escorted by a band of four hundred Cayuse Indians from eastern Oregon and Washington. The procession was said to have been more than two miles in length, with 154 horses loaded with beaver.<sup>5</sup>

In 1821, under pressure from the British government, the North West and Hudson's Bay companies merged under the name of the latter, creating a monopoly of the British fur trade in North America. The next year Mackenzie left Idaho and the Northwest to manage Hudson's Bay operations around Winnipeg.

The monopoly was not to be without stiff competition. Americans at St. Louis organized the Rocky Mountain Fur Company in 1822, and the American Fur Company continued its own campaigns. Their encroachment on the British fur trade was substantial.

Finan McDonald led an 1823 Hudson's Bay expedition through the Snake River country. After venturing over to western Montana and then returning to Idaho over Lemhi Pass, Mc-Donald went on to Henry's Fork, the Blackfoot, and the Bear River. On the upper Lemhi, in eastern Idaho, he and his twenty-nine men were forced to fight a battle with a band of seventy-five marauding Piegans (Blackfeet) who ambushed them. By taking advantage of the natural terrain and by astute maneuvers McDonald and his men were able to defeat the attacking hostiles, losing only six men while the Blackfeet suffered sixty-eight casualties. Upon his return to Spokane House, McDonald declared, "I got safe home from the Snake Country ... and when that Country will see me again the beaver will have a gold skin."<sup>6</sup> Nevertheless, McDonald had broken the power of the Blackfeet in Idaho, opening up a new phase in Idaho's fur trade. St. Louis trappers were now able to penetrate the upper Missouri and Snake country. This victory was particularly significant in the history of Indian wars in Idaho.

Command of the annual Snake brigade was next given to Alexander Ross, who had directed the Hudson's Bay Flathead Post in western Montana in 1821 and led the Snake River expedition of 1824 into southern Idaho. That 1824 brigade, Hudson's Bay's largest expedition up the Snake, consisted of 140 persons-including 25 women and 64 children-and 392 horses. The company was a motley group that included two Americans, seventeen Canadians, five Red River métis (mixed French and Indian), twelve Iroquois, two Abanekees from lower Canada, two natives from Lake Nipissing in Ontario Province, one from Lake Huron, two Cree from Athabaska, one Chinook, two Spokane, two Kutenai, three Flathead, two Kalispel, one Palouse, and one Snake slave. Ross lamented that as many as two-thirds of them were "more expert at the bow and arrow than at the use of the beaver trap." Leader of the Iroquois was "Old Pierre" Tevanitagon, whose name was preserved during the years of the fur trade in Pierre's Hole under the Tetons in Idaho.

Ross and his party finally reached Idaho at Lemhi Pass on April 29, 1824. They were delighted: "Here birds are singing and spring smiles. All traps out for the first time since we left the fort."<sup>7</sup> The brigade trapped the Lemhi and Salmon rivers southward to the Lost and Wood rivers and then moved over to the Boise Valley, where they participated in a peace congress with the Cayuses and Snakes. They covered the Boise, Payette, and Weiser valleys after the conference and then returned to Walla Walla with 5,000 beaver pelts.

The expedition was profitable. But some of Ross's Iroquois trappers were attacked by Indians near Blackfoot and were in grave trouble when stumbled upon by Jedediah Smith and a small party of American trappers. In gratitude, the Iroquois invited the Americans to follow them to Ross's brigade. Fearful that Smith would use the visit to gain further knowledge about the country, Hudson's Bay executives in Vancouver decided that Ross had been too tolerant of a competitor and replaced him with Peter Skene Ogden in 1825. That meeting of British and American fur hunters and the completion of Ross's 1824 venture marked the beginning of a crucial battle for the fur empire in the Oregon Country. The clash between Ross's replacement for Hudson's Bay, Peter Skene Ogden, and America's mountain men for the occupation of the Oregon Country took place largely in Idaho—a disputed borderland in the competition for empire in the Pacific Northwest. Within ten years the British "monopoly" of Oregon fur country was at an end.

Peter Skene Ogden was a major explorer of the fur-trade period. Born in Quebec City, Canada, of American loyalist parents, Ogden grew up in Montreal. He entered the fur trade when he was twenty, worked briefly for John Jacob Astor's American Fur Company in the Great Lakes region, and then joined the North West Company. Sent to the Pacific Northwest in 1818, he was dropped by North West Company in 1821 but picked up by Hudson's Bay Company to run the Spokane House district. When he replaced Ross in the Snake Country fur brigade in the fall of 1824, Ogden was instructed to trap the interior so ruthlessly that there would be nothing left for American trappers and mountain men. His first expedition of 1824-25 took him from the Bitterroot River in western Montana south through eastern Idaho to the Bear River in northern Utah. His second expedition, 1825–26, took him south from the Columbia, east over the Blue Mountains, and down into the Snake River country. He made a magnificent catch of 2,188 beaver and other valuable furs that year, but there was a price to pay on this and nearly every trapping expedition: Ogden lost one of his trusty Frenchmen, "Portneuf," to hostiles along a stream and in a valley that has since borne the victim's name.<sup>8</sup> For three more years, 1827–30, Ogden directed expeditions to the Snake River country, competing with American trappers.

The contest for ascendancy involved two very different sorts of operation. Hudson's Bay Company brigades were regulated as part of a well-managed operation, while the American competitors consisted of many self-reliant frontier individualists who went where they pleased, so long as their resources held out and the Indians did not restrain them.

There were three leading American trappers. One, William Henry Ashley, organized the rendezvous system that fostered the rise of the mountain man, who played such an important role in western history. He had found a way to exploit the fur trade at minimal expense through the organization of fur brigades of free (unattached) trappers, the rendezvous system, and the use of horses instead of boats to penetrate the wilderness. Ashley and/ or his men also rediscovered the South Pass and opened the central overland trails to Oregon and California.

Born in Virginia, Ashley moved to Missouri shortly after the Louisiana Purchase. He was associated with Andrew Henry in the manufacture of gunpowder and lead during the war of 1812. A popular officer of the territorial and state militia, he held the title of general by 1822 and was elected Missouri's first lieutenant governor in 1821.

In 1822 Ashley and Andrew Henry advertised for a number of "enterprising young men" to undertake a fur-trading expedition to the upper Missouri. The famous party included young Jedediah Smith, Mike Fink, Jim Bridger, and a dozen others who were significant in the development of the western fur trade. Ashley and Henry succeeded in establishing a post, Fort Henry (later Fort Union), on the Yellowstone River but were resolutely opposed by the Arikara Indians, who wanted to control the river trade in that region. A second expedition the next year was wiped out by the Arikara. **99** 

Ashley then sent two parties overland from Fort Kiowa to the Rockies, avoiding the Missouri River route. Trappers were mounted on horseback and went forth in small parties that would be hard to spot. The first group, Andrew Henry's party, traveled across Nebraska and the Dakotas to Fort Henry on the Yellowstone. The second party, led by Jedediah Smith, went west to the Black Hills and into the Wind River region of Wyoming. In 1824, they rediscovered South Pass in western Wyoming (first discovered by returning Astorians), which made it possible to follow a relatively easy route along the Platte and Sweetwater rivers to the Rocky Mountain trapping grounds. No longer would parties have to follow the Missouri into hostile territory. It also meant that wagons might more easily travel a central route.

Both of Ashley's brigades came to Idaho in the fall of 1824. Jedediah Smith's group—six trappers, including William Sublette—reached the Portneuf about the end of September; the other group, under John Weber—Jim Bridger was one of them —did well that fall on the Bear River, north of Franklin. That fall also, Smith and his men discovered a group of Iroquois who had been robbed and left naked on the plains by hostile Bannock. They escorted the Iroquois back to Alexander Ross's Snake brigade on the Salmon and then to their Flathead base in Montana, reaching there the same day that Peter Skene Ogden arrived to save the Snake brigade from St. Louis competition.

Ashley, starting late in the fall of 1824, had to fight storms and snows to take supplies overland by pack trains and wagons to his trappers in the mountains. Arriving in April 1825, he divided his party into small groups to explore and trap. They agreed to rendezvous on the Green River in the summer. The first rendezvous or gathering was held twenty miles north of Henry's Fork on the Green. After a second rendezvous in 1827, Ashley sold out to Jedediah Smith, David E. Jackson, and William L. Sublette and then returned to St. Louis. The rendezvous attracted hundreds of white trappers and traders who brought furs; negotiated for supplies like salt, flour, tea, and coffee; picked up letters and newspapers, did business, and saw old friends. To these "wilderness fairs" came hundreds of Indians from many bands who brought furs, horses, dried meat, moccasins, and buckskin shirts to trade for kettles, guns, bright cloth, and beads. There was much buying and selling, haggling, bragging, feasting, and card-playing. Trade goods, even with the attendant risks of loss and high costs of transportation, sold at unconscionable prices: tobacco from one to three dollars a pound, blankets from twelve to sixteen dollars each, coats as high as forty dollars, sixpenny calicoes at fifty cents a yard, and beads for a dollar a bunch.<sup>9</sup>

The rendezvous were like medieval fairs. Along with the horseracing, wrestling, shooting matches, gambling, and carousing, some of a different temperament enjoyed the association and excitement but spent their evenings around the campfires reading from the Bible and English and French classics. Some regaled their acquaintances with tall tales, impromptu readings, and the singing of newly composed frontier ballads. There were Indian dances, Scottish reels, and exchanges of medicines.

Some historians have tended to overemphasize the corrosive effects of the wilderness on the mountain men. Picturesque wilderness trailblazers, half-civilized and half-savage, a brave and reckless breed, they have been described as men who, separated from the traditional patterns of civilized life, reverted toward the primitive.<sup>10</sup> The men discussed here do not fit this characterization. They seem to have been "astonishingly similar," to use William Goetzmann's phrase, to their civilized contemporaries. They were "expectant entrepreneurs" who worked tirelessly for the main chance and reveled in the promise of America.<sup>11</sup>

Associated with Ashley on his first and second expeditions,

Digitized by Google

and one of the partners who bought his interests, was Jedediah S. Smith. Born in Bainbridge, New York, Smith went to St. Louis as a teenager and soon teamed up with Ashley. His stated motives: "I started into the mountains with the determination of becoming a first-rate hunter, of making myself thoroughly acquainted with the character and habits of the Indians, of tracing out the sources of the Columbia River, and following it to its mouth, and of making the whole profitable to me."<sup>12</sup>

A "mild and Christian young man" who did not indulge in profanity, tobacco, or alcoholic liquor or forsake his mild and unassuming manner, Smith always took his religion with him. He was an able leader in Idaho's fur trade although he lived only thirty-two years, and he ranks with Lewis and Clark as one of America's truly great explorers. As Dale Morgan has written:

During his eight years in the West Jedediah Smith made the effective discovery of South Pass; he was the first man to reach California overland from the American frontier, the first to cross the Sierra Nevada, the first to travel the length and width of the Great Basin, the first to reach Oregon by a journey up the California coast. He saw more of the West than any man of his time, and was familiar with it from the Missouri River to the Pacific, from Mexico to Canada....Jedediah Smith is an authentic American hero....<sup>13</sup>

In his western travels Smith spent many weeks in Lemhi Valley, Teton Valley, Bear Lake Valley, and Cache Valley and in the Boise, Payette, Weiser region. He was one of Idaho's great explorers.

Another notable participant in the fur trade was François Payette, a French Canadian, who arrived at Astoria in 1812 and spent the next thirty-two years in the business. He began with the Pacific Fur Company, transferred to the North West Company when the Astor partners sold out, and finished his career

#### FUR TRADERS

with the Hudson's Bay Company. He was with the Snake expedition of 1818 under Donald Mackenzie, and at that time the Payette River was named for him. He was with Finan McDonald on the Snake Country expedition of 1823 and with the Snake brigade of 1824-25. Peter Skene Ogden had a high opinion of Payette and assigned him to take an advance party of thirteen trappers ahead of the Snake brigade to oppose Jedediah Smith and get a share of the beaver along the Blackfoot River. His party was attacked by Blackfoot Indians, one of his men was lost, and Payette barely escaped by swimming across the river, leaving his horse, traps, and clothes behind. Continuing with the regular group after his escape, Payette and two others, trapping out ahead of the party, came back with 110 beaver pelts. At ten shillings per beaver, the three had £55 for less than a month's actual trapping.<sup>14</sup> He accompanied the next year's expedition as an interpreter.

On one visit to his traps Payette and Baptiste the Iroquois encountered three Snake Indians who had stolen seven horses from fellow Hudson's Bay Company employee Thomas McKay. The two trappers took the horses and demanded payment in addition. Payette began beating the Indians with his whip; in the ensuing scuffle an Indian was killed and the two trappers were severely wounded. Payette soon recovered but lost another horse, gun, and blanket. He was back with the 1827–28 and 1828–29 expeditions as a "free" trapper. On several missions he was given important responsibilities by Ogden, the expedition leader, and he continued to work in eastern Washington, Oregon, and north and central Idaho. Finally he settled at Fort Boise, where he directed affairs until 1844.

One of the many visitors to Old Fort Boise was Thomas Jefferson Farnham, a lawyer in Peoria, Illinois. Inspired by a lecture on the Oregon country by Reverend Jason Lee, Farnham decided to make a trip across the continent. He stopped in Boise on September 13, 1839, and described Monsieur Payette:

Mr. Payette, the person in charge at Boisais, received us with every mark of kindness; gave our horses to the care of his servants, and introduced us immediately to the chairs, table and edibles of his apartments. He is a French Canadian; has been in the service of the Hudson's Bay Company more than twenty years, and holds the rank of clerk; is a merry, fat old gentleman of fifty, who, although in the wilderness all the best years of his life, has retained that manner of benevolence in trifles, in his mode of address, of seating you and serving you at table, of directing your attention continually to some little matter of interest, of making you speak the French language "parfaitment" whether you are able to do so or not, so strikingly agreeable in that mercurial people. The 14th and 15th were spent very pleasantly with this gentleman. During that time he feasted us with excellent bread, butter made from an American cow, obtained from some of the missionaries; with baked, boiled, fried and broiled salmon-and, at my request, with some of his adventures in the wilderness.<sup>15</sup>

Boiseans can be grateful to French-Canadian Payette for the popularization of the name of their city, meaning "wooded." Many early maps anglicized it to Wood River, but Payette's influence over many years caused the name Boise to prevail.

Partly because of the large number of American trappers in southern Idaho in 1824, 1825, and 1826, Britain agreed with the United States in 1827 to continue the Oregon boundary convention of 1818 for an indefinite period. Idaho and the Oregon country remained open for exploitation by both St. Louis and Hudson's Bay traders on terms of legal equality.

Both British and American trappers continued to ply the Snake and its tributaries in 1827, 1828, and 1829, sometimes with losses of men and equipment to hostile natives—both Snakes and Blackfeet. The double adversity of Indian depredations and competition, plus the exhaustion of the beaver supply, caused a decline in profits; previously, trappers had made good

## FUR TRADERS

money. Ogden's four expeditions had averaged over \$10,000 profit per year; William Sublette earned \$36,000 for the fur from the Bear Lake rendezvous—furs that cost him only \$9,000 there. By 1830 the six years of sharp competition in the Snake country fur trade had given neither Hudson's Bay nor the St. Louis mountain men a clear-cut victory.

During the early 1830s there were continued forays into Idaho by both British and American trappers. Both continued to have difficulties with Blackfeet and Bannock Indians as well as with each other.

In 1830 John Work took Ogden's place in managing the interests of Hudson's Bay in the Snake River area. Born in Donegal County, Ireland, with the surname of "Wark," Work anglicized his name about the time he joined the Hudson's Bay Company in 1814. He was sent to the Columbia River region in 1823 with a party of men that included Peter Skene Ogden. During the next seven years he was at Spokane House and Fort George (formerly Astoria), traded with the Flathead, explored British Columbia, and helped construct Fort Colville, the successor to Spokane House. (Fort Colville was near Kettle Falls, about seventy-five miles north of Spokane.) His instructions, like those given to Ogden, were to trap out the interior so completely that there would be nothing left for the Americans. His 1830 expedition, consisting of forty men, twenty-nine women, and fortyfive children, traveled east from Walla Walla to the Salmon River and then southwest to the Humboldt in Nevada. Detachments trapped the Weiser, Payette, and Boise country but found few beaver remaining. Work went on to southern Idaho's Camas Prairie (where he lost one Snake in his party), up the Lost River to the Salmon, then over to the Blackfoot and Portneuf for the winter. Still not harvesting many beaver, he went on in the spring to the Humboldt.

The 1831 expedition took Work and his party into western Montana and the headwaters of the Missouri. Several of his men were killed in an attack by three hundred Blackfeet, who claimed the territory. Work quickly retreated to the Salmon River to trap and trade with the Snakes. Since too few beaver remained to attract St. Louis trappers, Work took his 1832 brigade south to the Sacramento Valley in California. He was given other responsibilities along the coast and did not return again to Idaho.

In 1834 Hudson's Bay reorganized the Rocky Mountain fur trade by establishing permanent posts to replace the rendezvous system. Fort Hall and Fort Boise (on the Snake) were erected that year. Dissolution of the Rocky Mountain Fur Company at the conclusion of its 1834 rendezvous shifted the St. Louis trade entirely into the hands of the American Fur Company, which lasted only another four years. By 1838 the Hudson's Bay Company became the undisputed leader of the fur empire.

The first leader in the transition to Hudson's Bay control was Benjamin Louis Eulalie de Bonneville. Best remembered as the hero of Washington Irving's *The Adventures of Captain Bonneville* (1837), Captain Bonneville was born near Paris during the middle of the French Revolution. His father was a friend of Lafayette, Condorcet, and Thomas Paine. When Napoleon became emperor of France in 1803, the family migrated to America. Under an appointment arranged by Lafayette, Bonneville attended West Point. After graduation with honors, he served in various army garrisons in New England, then in posts in the West.

In 1830 he decided to lead his own expedition to the West and for that purpose was given a two-year leave of absence from the army (which was later extended). Leaving Fort Osage, Missouri, in 1832 with 110 men and twenty wagons, he went to the Green River country in southwestern Wyoming, where he planned to build Fort Bonneville. When experienced men in the region cautioned that the location was subject to severe winters, Bonneville relocated at the headwaters of the Salmon. His camp was on Carmen Creek, several miles north of where Salmon City now stands. His men trapped along the Snake River, and some of them established a camp near the future site of Fort Hall. He established close relationships with Nez Perce, Flatheads, and Bannocks, who were there hunting buffalo.

The next winter Bonneville set up camp on the Portneuf near present-day Pocatello. He moved between many sites in southeastern Idaho: Bear Lake, Bear River, Pierre's Hole (Teton Valley), and Soda Springs. The latter was his name for the phenomenon; apparently a band of trappers had come upon the spring and in a moment of revelry pronounced it Beer Springs. Here is Washington Irving's account, which describes an experience in the spring of 1834 when Bonneville's men were away from their camp on the Portneuf:

The most noted curiosity... of this singular region, is the *Beer Spring*, of which trappers give wonderful accounts. They are said to turn aside from their route through the country to drink of its waters, with as much eagerness as the Arab seeks some famous well of the desert...

Here the men all halted to have a regale [June 4, 1834]. In a few moments every spring had its jovial knot of hard drinkers, with tin cup in hand, indulging in mock carouse; quaffing, pledging, toasting, bandying jokes, singing drinking songs, and uttering peals of laughter, until it seemed as if their imaginations had given potency to the beverage, and cheated them into a fit of intoxication. Indeed, in the excitement of the moment, they were loud and extravagant in their commendations of "the mountain tap"; elevating it above every beverage produced from hops or malt. It was a singular and fantastic scene; suited to a region where everything is strange and peculiar:-These groups of trappers, and hunters, and Indians, with their wild costumes and wilder countenances; their boisterous gayety, and reckless air; quaffing and making merry round these sparkling fountains; while beside them lay their weapons, ready to be snatched up for instant service. Painters are fond of representing banditti at their rude and picturesque carousals; but here were groups, still more rude and picturesque; and it needed but a sudden onset of Blackfeet, and a quick transition from a fantastic revel to a furious melee, to have rendered this picture of a trapper's life complete.<sup>16</sup>

The company traveled over the desert plains north of the Snake River. As the story goes, when they came to Boise River, with its green forested banks, the Frenchmen shouted, "Les bois, les bois, voyez les bois," meaning, "The woods, the woods, see the woods!" But it appears that Boise River— Wooded River—was named by French Canadians in 1811 or 1812, and Ogden was using the French form, Boise, in 1825 or 1827.

Although Bonneville spent three years in the mountains, most of the time in Idaho, he was not able to compete successfully with more knowledgeable trappers. Food was a problem—the region had been hunted out by the Indians; snow and cold weather were obstacles; Blackfeet were always threatening. Historians Beal and Wells suggest that he accomplished little beyond experiencing the adventure later used to embellish Washington Irving's book.<sup>17</sup> Idaho has remembered Bonneville by naming the county in which Idaho Falls is located Bonneville County. The huge prehistoric lake that once covered some of southern Idaho and northern Utah was also named for him.

Another important figure in the fur trade during the middle 1830s was Nathaniel J. Wyeth. Born near Cambridge, Massachusetts, Wyeth spent most of his life in the Boston ice business. After conversations with his fellow townsman Hall Jackson Kelley, a Boston schoolteacher and journalist and booster of the Pacific Northwest, Wyeth arranged to have a ship sail around Cape Horn to the Columbia with a cargo that he hoped to market profitably in the Portland area. Meanwhile in 1832, he

Original from UNIVERSITY OF MICHIGAN led a group of men overland to Oregon, hunting and trapping on the way. He planned, when the ship's cargo was sold, to load the vessel with furs and return to Boston.

The overland trip was not a vacation. Seven men left him at Pierre's Hole.<sup>18</sup> The remaining eighteen continued with Wyeth to Hudson's Bay's Fort Vancouver, on the north bank of the Columbia. Upon their arrival they learned that their ship had been wrecked in the South Pacific, forcing Wyeth to return overland to Boston empty-handed. On his trip east in 1833 he made an agreement with Milton (brother of William) Sublette and others of the Rocky Mountain Fur Company to supply them with goods at the 1834 rendezvous. He also organized the Columbia River Fishing and Trading Company to send salmon and beaver skins to the East by ship around Cape Horn, rather than overland, and he trapped south of the Columbia. When he reached the 1834 rendezvous with \$3,000 worth of goods, the Rocky Mountain Fur people refused to buy them. (Another partner apparently had made other arrangements.) Furious, Wyeth told Thomas Fitzpatrick, "I will roll a stone into your garden that you will never be able to get out."19 Wyeth then built Fort Hall, on the Snake River eleven miles north of present-day Pocatello, hoping to dispose of his goods and conduct his own fur trade. Behind a stockade were cabins and a little garden, and an American flag flew over the fort. The place was named after Henry Hall, a wealthy Bostonian who had backed Wyeth's second trip. Rocky Mountain Fur did retire from the field, but Wyeth had competition from the new Hudson's Bay post at Fort Boise. In the winter of 1836-37 he sold Fort Hall to Hudson's Bay and returned to Boston.

After the rendezvous of 1834, on July 8 and 9, there was a curious get-together of Captain Bonneville, Nathaniel Wyeth, and Thomas McKay at Soda Springs. McKay, who was now in charge of the Hudson's Bay Snake River brigade (he was a stepson of John McLoughlin, chief factor or agent for the Hudson's Bay Company in Oregon Territory from 1824 to 1845), had with him Sir William Drummond Stuart (or Stewart) of Perthshire, Scotland. Bonneville entertained them royally. Wyeth struck up a friendship with McKay. Surviving correspondence suggests that the two men determined to establish posts to support trapping activities in Idaho—one in eastern Idaho (Fort Hall) and one in the west (Fort Boise). Hudson's Bay's stockholders rejected their expansionary joint enterprise, however. Wyeth may very well from the beginning have had in mind selling Fort Hall to McKay's company once it was well established. At any rate, that was what he did.

One of Wyeth's men was Jason Lee, a Methodist missionary who commenced a ministry at Fort Hall and later went with McKay, driving a herd of cattle across southern Idaho on his way to his permanent location in the Willamette Valley in Oregon. On July 27, at the request of McKay—whose crew was camped nearby during the fort's construction—Lee delivered a Sunday sermon at a cottonwood grove near Fort Hall to a congregation of Indians, trappers, and mountain men. The tall, bearded missionary, dressed in his ministerial garb, gave an exhortation based upon I Corinthians 10:21: "Whether therefore ye eat or drink, or whatsoever ye do, do all to the glory of God." As payment for the sermon, the first in Idaho, McKay presented the missionary with a sack of flour.<sup>20</sup>

Wyeth's description of the dedication ceremony for Fort Hall on August 5, 1834, recalls the excitement he and his men felt on the completion of the historic building:

We manufactured a magnificent flag from some unbleached sheeting and a little red flannel and a few blue patches, saluted it with damaged powder and wet it in villa[i]nous alcohol, and after all it makes, I do assure you, a very respectable appearance amid the dry and desolate regions of central America. Its Bastions stand a terror to the

Original from UNIVERSITY OF MICHIGAN skulking Indian and a beacon of saf[e]ty to the fugitive hunter. It is man[n]ed by 12 men and has constantly loade[d] in the Bastions 100 guns and rifles. These bastions command both the inside and the outside of the Fort.<sup>21</sup>

John K. Townsend, a Philadelphia naturalist and physician who also accompanied Wyeth across the continent, described the revelry that accompanied the christening:

At sunrise this morning, the "star spangled banner" was raised on the flag-staff at the fort, and a salute fired by the men, who, according to orders, assembled around it. All in camp were allowed the free and uncontrolled use of liquor, and, as usual, the consequence was a scene of rioting, noise, and fighting, during the whole day; some became so drunk that their senses fled them entirely, and they were therefore harmless; but by far the greater number were just sufficiently under the influence of the vile trash, to render them in their conduct disgusting and tiger-like. We had "gouging," biting, fisticuffing, and "stamping" in the most "scientific" perfection; some even fired guns and pistols at each other, but these weapons were mostly harmless in the unsteady hands which employed them. Such scenes I hope never to witness again; they are absolutely sickening, and cause us to look upon our species with abhorrence and loathing.<sup>22</sup>

Although Wyeth was disappointed in the failure of the fort to survive as a supply center for mountaineers and Indians who wished to trade, it became the focus for other activity. The very year of Wyeth's departure, in August 1836, Henry Harmon Spalding and Marcus Whitman were traveling westward with their wives to work with the Nez Perce and Cayuse Indians in north Idaho and eastern Oregon. They stopped at the fort, thus initiating a new role for both Fort Hall and Fort Boise as stations for emigrants on the Oregon Trail. Placed in the charge of Francis Ermatinger—a Hudson's Bay friend of Wyeth—in 1838, the two forts continued to operate until 1855-56.

Meanwhile, Thomas McKay left his returning company at Glenn's Ferry and went to the Boise region to spend the winter. Two earlier posts on the Boise River had failed, in 1814 and 1819, but McKay confidently built Fort Boise as a means of establishing a supply center close to his Snake River operations. McKay could stock his post with corn, pork, and flour from his Willamette Valley farm, and of course he was backed by the resources of his giant Hudson's Bay Company. His post proved its worth financially as well as practically, and his occupation of the area brought other developments. He planted a vegetable garden at the fort and had onions, peas, and corn on hand when the missionary party of Spalding and Whitman visited in August 1836.<sup>23</sup>

Mountain men continued to trade with Fort Hall-men like Jim Bridger, Osborne Russell, and Andrew Drips. But with the start of the Oregon Trail as the standard route for overlanders bound for the Northwest, the day of the mountain man began to fade. A rendezvous supplied by Andrew Drips on the Green River in 1840 was the last of the sixteen great Rocky Mountain fairs. When Robert Newell, William Craig, and Joe Meek drove a wagon from Fort Hall to Fort Boise, over the Blue Mountains, and then on to the lower Columbia in the fall of 1840, they demonstrated once and for all that the Oregon Trail was a practical wagon route. In the next few years hundreds of wagons followed. At the same time, the fur trade in Idaho had essentially reached its end. Beaver hats represented the past; instead, men began to wear silk hats. Most of Hudson's Bay's competition dropped out, and missionaries and passing overlanders, not fur trappers, dominated the history of Idaho from 1840 to 1860.

Considering the impressive exploratory and exploitative achievements of the Hudson's Bay and North West companies,

Digitized by Google

Original from UNIVERSITY OF MICHIGAN we are left with a large question: Why did the British lose the Columbia and all its empire south of the 49th parallel? The efforts of American missionaries, settlers, and statesmen are obvious explanations. But William Goetzmann suggests something more. Able men like Thompson, McDonald, Mackenzie, Ross, Ogden, and Work were marvelous explorers and frontiersmenthey deserve respect and gratitude. But they viewed themselves as employees of a gigantic self-governing monopoly that was a product of mercantile England. The Hudson's Bay Company was a commercial enterprise-its goal was the maximization of profit. Only secondarily was it interested in settlement and broad economic development. The British brigade leader was not searching for wagon routes, places for permanent settlement, opportunities for agricultural production or mineral or forest exploration. He was looking for beaver, something that would enhance dividends; when the beaver became scarce, the attraction of the Northwest diminished.

In the spring of 1829, the British governor in North America, George Simpson, questioned Jedediah Smith about the possibility of American migration to the Northwest for reasons of agriculture. Smith replied that he had discovered difficulties likely to deter Americans: the impassable sandy desert and the rugged mountains. The Englishman accepted this appraisal. But in an 1830 letter to John H. Eaton, American Secretary of War, Smith and his two partners, David E. Jackson and William L. Sublette, stated that it was possible for wagons and herds of cattle to go by way of South Pass and on to the Columbia over what was to become the Oregon Trail. They further described the Oregon country (that is, the Willamette Valley) as a fertile farming land. Clearly, they now envisioned the possibility of settlement, of frontier agriculture, mining, and lumbering-the development of a commonwealth, and not just the making of a profit for a great business enterprise.<sup>24</sup>

#### CHAPTER FIVE: SOURCES

Most histories of the American West have sections dealing with the early explorations and fur trade. The following were especially helpful: Ray Allen Billington, The Far Western Frontier, 1830-1860 (New York: Harper & Bros., 1956), 41-68; Dan Elbert Clark, The West in American History (New York: Thomas Y. Crowell Co., 1937), 422-41; William H. Goetzmann, Exploration and Empire: The Explorer and the Scientist in the Winning of the American West (New York: Alfred A. Knopf, 1966), 105-80; Hafen and Rister, Western America, 209-27; John A. Hawgood, America's Western Frontiers: The Exploration and Settlement of the Trans-Mississippi West (New York: Alfred A. Knopf, 1967), 93-128; and Robert V. Hine, The American West: An Interpretive History (Boston: Little, Brown & Co., 1973), 44-58. Particularly helpful have been the articles in Lamar, ed., Reader's Encyclopedia of the American West, most of which were written by Gordon B. Dodds.

Histories of the Northwest that include extensive sections on fur traders and explorers are: Fuller, History of the Pacific Northwest, 57-123; Johansen and Gates, Empire of the Columbia, 63-149; Schwantes, The Pacific Northwest, 47-66; Oscar O. Winther, The Great Northwest: A History, 2d ed. (New York: Alfred A. Knopf, 1955), 33-106; and Oscar O. Winther, The Old Oregon Country: A History of Frontier Trade, Transportation, and Travel (Lincoln: University of Nebraska Press, 1969 [1950]), 24-105.

Idaho histories that cover the fur trade and exploration in Idaho include: Beal and Wells, History of Idaho, 1:78-204; Brosnan, History of the State of Idaho, 51-89; Peterson, Idaho: A Bicentennial History, 32-47; Defenbach, Idaho: The Place and Its People, 1:41-190, 217-36; Hawley, History of Idaho, 1:51-75; Merrill D. Beal, A History of Southeastern Idaho: An Intimate Narrative of Peaceful Conquest by Empire Builders (Caldwell: Caxton Printer, 1942), 53-84. Among texts for younger students, there are excellent chapters in Jennie Brown Rawlins, Exploring Idaho's Past (Salt Lake City: Deseret Book Co., 1963), 35-60; Dwight William Jensen, Discovering Idaho: A History (Caldwell: Caxton Printers, 1977), 62-77; Bar-

Digitized by Google

Original from UNIVERSITY OF MICHIGAN ber and Martin, Idaho in the Pacific Northwest, 9-25; Virgil M. Young, The Story of Idaho, Centennial Edition (Moscow: University of Idaho Press, 1990), 72-91; Ronald K. Fisher, Beyond the Rockies: A Narrative History of Idaho, 2d ed. (Coeur d'Alene: Alpha Omega, 1989), 112-37; and Francis Haines, The Story of Idaho (Boise: Syms-York Co., 1942), 29-49.

Books and articles on Fort Hall and Fort Boise include: Jennie Broughton Brown, Fort Hall: On the Oregon Trail (Caldwell: Caxton Printers, 1934); Frank C. Robertson, Fort Hall: Gateway to the Oregon Country (New York: Hastings House, 1963); Annie Laurie Bird, Boise, the Peace Valley (Caldwell: Caxton Printers, 1934); [Merle Wells], "Fort Boise: From Imperial Outpost to Historic Site," Idaho Yesterdays 6 (Spring 1962):14–16, 33–39; [Merle Wells], "Fort Hall, 1834–1856," Idaho Yesterdays 12 (Summer 1968):18–31; Louis S. Grant, "Fort Hall Under the Hudson's Bay Company, 1837–1856," Oregon Historical Quarterly 41 (March 1940):34–39; Francis D. Haines, Jr., "François Payette, Master of Fort Boise," Pacific Northwest Quarterly 47 (April 1956):57–61; Richard G. Beidelman, "Nathaniel Wyeth's Fort Hall," Oregon Historical Quarterly 58 (September 1957):197–250.

Books on the fur trade and mountain men include: Harrison C. Dale, ed., The Ashley-Smith Explorations and the Discovery of a Central Route to the Pacific, 1822-1829 (Glendale, Calif.: Arthur H. Clark Co., 1918, 1941); H. M. Chittenden, The American Fur Trade of the Far West, 2 vols. (New York: Harper & Bros., 1902), later reissued by the University of Nebraska Press in 2 vols., 1986; E. E. Rich, The History of the Hudson's Bay Company, 1670-1870, vol. 2: 1763-1870 (London: The Hudson's Bay Record Society, 1959); John S. Galbraith, The Hudson's Bay Company as an Imperial Factor, 1821-1869 (Berkeley: University of California Press, 1957); Hafen, ed., The Mountain Men and the Fur Trade of the Far West; Paul C. Phillips, The Fur Trade, 2 vols. (Norman: University of Oklahoma Press, 1961): Frederick Merk, ed., Fur Trade and Empire: George Simpson's Journal, rev. ed. (Cambridge: Harvard University Press, 1968); Warren A. Ferris, Life in the Rocky Mountains 1830-35 (Salt Lake City: Rocky Mountain Book Shop, 1940); D. E. LivingstonLittle, "The Fur Traders and the Indians," in An Economic History of North Idaho, 1800-1900 (Los Angeles: Journal of the West, 1965), 5-10; LeRoy R. Hafen, ed., Trappers of the Far West (Lincoln: University of Nebraska Press, 1983); Alexander Ross, The Fur Hunters of the Far West (London, 1855); and Fred R. Gowans, Rocky Mountain Rendezvous: A History of the Fur Trade Rendezvous, 1825-1840 (Layton, Utah: Peregrine Smith, 1985).

Books on the trappers active in the fur trade in Idaho include: Charles Norris Cochrans, David Thompson: The Explorer (Toronto: The Macmillan Co., 1924, 1928); James K. Smith, David Thompson: Fur Trader, Explorer, Geographer (Toronto: Oxford University Press, 1971); Burton Harris, John Colter: His Years in the Rockies (New York: Charles Scribner's Sons, 1952); John Edward Sunder, Bill Sublette, Mountain Man (Norman: University of Oklahoma Press, 1959); Dale Morgan, Jedediah Smith and the Opening of the West (Lincoln: University of Nebraska Press, 1955, 1964); Washington Irving, Astoria (1836); Washington Irving, Adventures of Captain Bonneville (Paris, 1837); Osborne Russell, Journal of a Trapper, Aubrey Haines, ed. (Lincoln: University of Nebraska Press, 1968); J. B. Tyrell, ed., David Thompson's Narrative of His Explorations in Western America (Toronto: The Champlain Society, 1916); Francis D. Haines, Jr., ed., The Snake Country Expedition of 1830-1831: John Work's Field Journal (Norman: University of Oklahoma Press, 1971.)

Other important articles are: W. C. Eaton, "Nathaniel Wyeth's Oregon Expeditions," Pacific Historical Review 4 (June 1935):103-10; A. W. Thompson, "New Light on Donald Mackenzie's Post on the Clearwater, 1812-13," Idaho Yesterdays 18 (Fall 1974):24-32; Francis D. Haines, Jr., "François Payette," Idaho Yesterdays 8 (Winter 1964-1965):12-21; Frederick Merk, "Snake Country Expedition, 1824-25," Mississippi Valley Historical Review 21 (June 1934): 49-62; [Merle Wells], "The Adventures of Alexander Ross in the Snake Country," Idaho Yesterdays 14 (Spring 1970):8-15; T. C. Elliott, "David Thompson's Journeys in Idaho," Washington Historical Quarterly 11 (April-July 1920):97-114, 167-83; T. C. Elliott, "David Thompson and Beginnings in Idaho," Oregon Historical Quarterly 21 (June 1920):49-61; Jacob A. Meyers, "Finan McDonald: Explorer, Fur Trader, and Legislator," Washington Historical Quarterly 13 (July 1922):196-208; T. C. Elliott, "Wilson Price Hunt, 1783-1842," Oregon Historical Quarterly 32 (June 1931):130-34; T. C. Elliot, "The Earliest Travelers on the Oregon Trail," Oregon Historical Quarterly 13 (March 1912):71-84; J. C. Nielsen, "Donald Mackenzie in the Snake Country Fur Trade, 1816-1821," Pacific Northwest Quarterly 31 (April 1940):161-79; William T. Atkin, "Snake River Fur Trade, 1816-1824," Oregon Historical Quarterly 35 (December 1934):295-312; T. C. Elliott, "Journal of Alexander Ross: Snake Country Expedition, 1824," Oregon Historical Quarterly 14 (December 1913):366-88; Robert Carlton Clark, "Hawaiians in Early Oregon," Oregon Historical Quarterly 35 (March 1934):22-51; Annie Laurie Bird, "Thomas McKay," Oregon Historical Quarterly 40 (March 1939):3-14; Merle W. Wells, "A House for Trading: David Thompson on Pend d'Oreille Lake," Idaho Yesterdays 3 (Fall 1959):22-26; Stephen W. Sears, "Trail Blazer of the Far West [Jedediah Smith]," American Heritage 14 (June 1963):60-64, 80-83; Louis J. Clements, "Where Was Fort Henry?" Snake River Echoes 3 (Spring 1974):51-55.

Digitized by Google

Original from UNIVERSITY OF MICHIGAN






23.

118


22. Wilson Price Hunt led the 1811 party that first reported Shoshone Falls and the Boise Valley. UIL 3-58A.

23. This engraving of a summer rendezvous in the 1830s was originally published in Frances Fuller Victor's The River of the West (1870). ISHS 76-2.88.



24. Fort Hall, reproduced in this painting by Bethel M. Farley, was a trading post for trappers and emigrants from 1834 to 1856. UIL 5-18-1.

25. Fort Boise, erected in 1834 by the Hudson's Bay Company, served as a post exchange for trappers and emigrants until 1856. UIL 6-92-1.



27.

26. Jesus Urquides, a colorful Basque packer, was later celebrated in many Boise parades. JOHNSON & SON, STATESMAN STAFF PHOTOG-RAPHERS, UIL 3-746A.

27. Pack strings that supplied miners in Idaho mountains were common in the nineteenth century. U.S. FOREST SERVICE, UIL 6-199-2.

Original from

## CHAPTER SIX

# The Missionaries

DAHO'S Indians were fascinated with the "powers" of their white visitors. They had long since accommodated to the horse. But they had no way of explaining the knives, guns, steel traps, beautiful blankets, and glass mirrors that Lewis and Clark, David Thompson, and other sojourners showed them. Whites scribbled on little pieces of paper and seemed to place great store in them. Did these things have something to do with the Book that the whites read and so respected? Did the whites get the power to make these things from the world of spirits? How did they acquire that power? How could Indians get possession of this power? The mighty white God must give the whites powers that were worth acquiring.

The North West Company and later the Hudson's Bay Company had sent several Christian Iroquois, a few of whom had learned to read and write, from the St. Lawrence region into the Columbia and Snake River basins. The Iroquois hunters introduced parts of the Christian religion to the Kutenai, Pend

121

Digitized by Google

Original from UNIVERSITY OF MICHIGAN d'Oreille, Coeur d'Alene, Shoshoni, Bannock, and Paiute. Some of the beliefs and practices—for instance, belief in spirits, a future life, and prayers—were not entirely new to the Indians. One could still be an Indian and accept these "new" teachings. But Indians wanted the "big medicine" of the whites and wanted instruction on how to acquire it.

When George Simpson, head of British interests in Canada, went to the Columbia Basin in 1825, Idaho "chiefs" asked him for teachers. Pleased, Simpson drew up plans for a mission school at Spokane. He took two Spokane Indian boys with him to be educated in the company's school at Red River Settlement, the colony the Scottish Earl of Selkirk had established in the valley of the Red River at modern Winnipeg, Manitoba. One of the boys died, but the other, Spokane Garry, returned to his band about 1830. Having learned to read and write, he built a schoolhouse, conducted classes in reading, writing, and religion, and taught farming methods to raise potatoes for food.

The Nez Perce did not wish to be outdone by the Spokanes. How could they get someone to teach them to read, write, and to grow crops? Ever since the visit of Lewis and Clark they had been friendly with Americans and they wanted American—not British—teachers. After their old friend William Clark was assigned as head of U.S. Indian affairs for western Indians, the Nez Perce decided at a conclave in Kamiah in 1831 to send three men to visit with Clark, who was based in St. Louis; a fourth, wanting to see the country, later joined them. The men took the traditional Lolo Trail, and one old man soon turned back. Chief Black Eagle, who led the mission, and the two others went by the Flatheads near Great Falls. Wanting teachers themselves, the Flathead sent three men and a youth with the Nez Perce group.

The party rode down to the Missouri River and boarded an American Fur Company boat loaded with furs. The hot weather and bad drinking water made some sick, and two Flathead and

#### MISSIONARIES

one Nez Perce turned back at Council Bluffs. Black Eagle and one of the Flatheads died of fever (smallpox?) at St. Louis, but the two young Nez Perce who were left, No Horns on His Head and Rabbit Skin Leggins, remained the winter in St. Louis where they visited with Clark. They returned to Fort Union the next spring, but No Horns on his Head later died of fever. Rabbit Skin Leggins reached a Nez Perce group in the buffalo country, only to be killed that fall in a fight with the Blackfeet.

Obviously, the Nez Perce were facing difficulty conveying their initial request for instruction to St. Louis authorities. Their petition for teachers was somehow interpreted as meaning that the tribe wanted to become Christians. William Walker, an Ohio Wyandot chief, son of a white father and part-Indian mother, happened to be visiting William Clark in St. Louis in 1831 at the same time as the Nez Perce. Impressed by their seeking knowledge of the religion and "power" of the white man, he wrote a letter about his experience to a friend in New York, who published it in the Methodist New York Christian Advocate and Journal.

The story created a sensation among New England church members. A mission board selected Jason Lee and his nephew Daniel Lee to go to the Nez Perce in 1834. The Lees, staunch Methodists, went west with Nathaniel Wyeth's second expedition, and at Fort Hall the elder Lee, as mentioned earlier, conducted the first church service in Idaho. After he learned of the instability in the region because of the annual Nez Perce defensive battles against the Blackfeet, Jason Lee decided to go on to the Willamette Valley where there were other white men. He became the leader of the first American settlement in the Oregon Country.

In 1835 two Presbyterians were sent west to establish missions: Samuel Parker and Marcus Whitman. They accompanied the American Fur Company caravan, and at the 1835 rendezvous they talked with Snake, Nez Perce, and Flathead and obtained an impression of the tasks that lay ahead. Parker, leader of the two, sent Whitman back to New England for additional funding, while Parker planned to locate sites for missions. The two promised to meet at the 1836 rendezvous. Parker located the sites but did not remain in the Far West. Instead, he ventured on to the Sandwich Islands (Hawaii) and then returned to New York.

Whitman, who was thirty-three in 1835, had received a degree from the medical college at Fairfield, New York, served for four years as a doctor in Canada, and then set up practice in New York. An elder in the Presbyterian church, he knew he would never be assigned as a missionary unless he married; so after his return from his journey with Parker he married Narcissa Prentiss, who also wished to be a missionary and also needed to be married before she could serve in the mission field. The two left for Oregon in February 1836, accompanied by Henry Harmon Spalding, his wife Eliza, and William H. Gray, all under the sponsorship of the American Board of Commissioners for Foreign Missions. Narcissa Whitman and Eliza Spalding were the first white women to cross the Rocky Mountains.

When the Whitmans and Spaldings arrived at the 1836 rendezvous, they were met by a large party of Nez Perce. Eliza Spalding described that meeting in her diary:

July 4, 1836: Crossed a ridge of land today called the Divide, which separates the waters which flow into the Atlantic from those which flow into the Pacific, and camped for the night on the headwaters of the Colorado. The brave Nez Perces, who have been awaiting our arrival at the rendezvous for several days, on hearing we were near, came out to meet us, and have camped near us tonight. They appear to be gratified to see us actually on the way to their country. Mr. Spalding, Dr. Whitman, and Mr. Gray are to have a talk with the chiefs tonight. July 6: We arrived at the rendezvous this evening. Were met by a large party of Nez Perces, men, women, and children. The women were not satisfied short of saluting Mrs. Whitman and myself with a kiss. All appeared happy to see us. If permitted to reach their country and locate among them, may our labors be blessed to their temporal and spiritual good.

July 18: We have commenced our journey for Fort Walla Walla in company with Mr. McLeoud. The Nez Perces seem sadly disappointed because we do not accompany them.<sup>1</sup>

In spite of advice that they were dangerous, Whitman established his mission among the Cayuse Indians, twenty-five miles up the Walla Walla from the Hudson's Bay Company's Fort Nez Perce (Old Fort Walla Walla). The mission at Waiilatpu had plenty of good farmland, water for irrigation, and Indians to help. The Waiilatpu mission ultimately became an important way station for Oregon-bound pioneers.

The Spaldings were assigned to settle among the Nez Perce in Idaho. Henry Spalding, who was thirty-three in 1836, was born out of wedlock in Wheeler, New York, to an uncaring mother and foster father, and was rejected by his sweetheart, Narcissa Prentiss, who later married Marcus Whitman. He studied to be a missionary to the Indians and his wife, Eliza Hart, helped him finance his schooling by taking in boarders. They initially set out for the Osage tribes in Oklahoma but were intercepted by Whitman and persuaded to go to Oregon. Eliza was adept at languages and could talk with the Nez Perce by the time they established their mission. She could spin, weave, sew, and prepare a meal quickly and was a good housekeeper.

For two years the Spaldings established their mission for the Nez Perce on the site of present-day Lapwai (the Valley of Butterflies) on Lapwai Creek about two miles above its mouth and perhaps a dozen miles up the Clearwater from present Lewiston.

In 1838 they moved to the bank of the Clearwater River at the mouth of Lapwai Creek. This location is now part of a national historic park. While Spalding worked to build a cabin, Eliza soon gave birth to a daughter, also named Eliza, the first white child born in Idaho. In addition to family duties Mrs. Spalding taught large classes of eager Nez Perce students of all sizes and ages. Having mastered some of their language on the way to Lapwai, she was able to keep the students busy by writing instructions in her own hand. Hundreds of Nez Perce soon learned to read in their own tongue. In 1839 a Protestant mission in Hawaii sent the Spaldings a small printing press so the lesson sheets could be printed. Several books were printed in Shahaptin, the Nez Perce language, and a small eight-page children's book in the language was the first printing in the Northwest. Other publications included a songbook and parts of the New Testament. These early imprints appeared at a time when fewer than fifty white people resided in all of Idaho.

While Eliza was conducting her school, Henry, wanting to induce the Indians to settle down and live like white people, was teaching the Nez Perce men to farm. He and tribe members planted vegetable gardens, fruit trees, potatoes, corn, and wheat. A water-powered gristmill ground the grain into flour, a sawmill was started to furnish lumber for new buildings, a blacksmith shop helped them make tools. Dr. John McLoughlin, chief factor at Fort Vancouver, assisted in obtaining this equipment, as well as some cattle, pigs, sheep, and chickens. By 1838 their "model farm" was producing 800 bushels of potatoes. In March 1839 Spalding wrote the secretary of the American Board of Commissioners for Foreign Missions:

We are turning our hoes into horses which are to be sent into the lower Columbia and exchanged for iron which will be made into hoes again for the same purpose and in this way we hope to supply the nation in a few years with the means of cultivating their lands. The desire for hoes is far beyond my expectation. I looked for a strong desire to cultivate this spring, but I did not dream of the present enthusiasm. We gave four hoes for a horse, but our stock was gone in two days, and now they would gladly give a horse for a hoe, a horse with us is about \$6.00. Yesterday a gun was brought for a hoe....Today we have bought... enough old axes and enough [old iron] to make fifty hoes.<sup>2</sup>

That fall Spalding recorded, "The Lord has blessed us with...about 2,000 bushels of potatoes, corn, wheat, peas &c plenty."<sup>3</sup>

The summer of 1839 was very dry, and in order to provide water, Spalding dug a ditch and watered the plants in his garden—the first time irrigation was practiced in the region.

Charles Wilkes, who led an exploring expedition to the Northwest by sea, reported after visiting Lapwai that Spalding had "succeeded admirably" in inducing the Indians to give up their roving mode of life and settle down to cultivate the soil.<sup>4</sup> In 1843 Spalding reported that 140 natives had cultivated from one-fourth to four or five acres each and that the Lapwai farmers had thirty-two head of cattle, ten sheep, and forty hogs. Spalding asked for ten or twelve plows to be sent each year.<sup>5</sup>

Not all went easily for the missionaries. Spalding was inflexibly opposed to liquor, gambling, and polygamy; boldly, sometimes tactlessly, he denounced sin, reproved many, and in some instances resorted to the whip. He was denounced by some, ridiculed by others. Eliza Spalding, however, was gentle, patient, and cheerful, and the Indians treated her almost reverently. The Spaldings had three children besides Eliza, all of whom watched the mission lands at Lapwai progress successively as part of Oregon Territory, Washington Territory, and then Idaho Territory. All but one of the children lived to see Idaho become the forty-third state in the nation.<sup>6</sup>

Despite Spalding's positive reports, it is clear that as the

years wore on the Nez Perce lost much of their enthusiasm for the schools, their teachers, and the farm. The missionaries had not brought them the expected Big Medicine. There had been no miraculous appearances of guns, food, and other supplies. If they would do His will, they were promised, God would look after them. But their new God had not delivered as the missionaries, in flowery language, had implied He would.

The missionaries, too, were discouraged. Asa B. Smith, who had been sent to join the Spaldings in 1838, had tried and failed to establish a mission at Kamiah, sixty miles southeast of Lapwai. He took the liberty of writing adverse reports about Spalding, an unquestionably hard worker but with limitations and weaknesses. Smith did not hesitate to criticize Spalding, even in front of the Indians. The Indians became half-hearted in keeping up the work they had begun.

The missionaries had additional problems. Some of the mountain men, after the last rendezvous in 1839, chose to settle down with the Nez Perce. They included William Craig, friend of Joe Meek, Jim Bridger, and Kit Carson, who went to Lapwai in 1840, located a farm, and married the daughter of Chief James of Lapwai. Craig expected the Spaldings to pay rent on their mission lands and wanted the Christianized Indians to go back to their villages instead of living at Lapwai.

There was also trouble with the mission board in the East, who thought the mission should support itself by farming and dismissed Spalding in 1840. Whitman, thinking the mission board did not understand the situation, went east in 1842 to get Spalding reappointed and to boost support for both missions. The board relented, and Whitman returned in 1843 with the first large immigration train headed for the Oregon Country.

But Whitman was also in trouble. The Cayuse Indians attributed many deaths to white men's diseases—diseases such as measles and scarlet fever that had reached them because of Dr. Whitman's willingness to help sick travelers. Although the Cayuse disliked travelers who crossed their lands, they were willing to trade fresh horses to those whose teams were tired and worn out. So many Cayuse horses reached Oregon settlements this way that the term "Cayuse horse," or simply "cayuse," became a common term for western range horses.<sup>7</sup>

Dr. Whitman treated both Indians and whites for illness. Usually the whites recovered, but the Indians often died. As we now know, the Indians did not have the resistance that white people had built up over thousands of years. Seeing so many of their band die, the Cayuse came to believe that Dr. Whitman's cures were witchcraft or even that he was administering poison disguised as medicine. Following the severe winter of 1846-47, when many deaths further weakened the Indians, some of the Cayuse killed Marcus and Narcissa Whitman and twelve of the men working at the mission. Several men escaped death, and fifty-three women and children taken prisoner were later rescued by the Hudson's Bay manager at Fort Walla Walla. Settlers in the Willamette Valley raised a volunteer force and tormented the Cayuse until six of them surrendered voluntarily to save the rest of their people from further attacks. The six were taken to Oregon City and hanged after a hasty trial.<sup>8</sup>

After the Whitman massacre, the Spaldings abandoned the Lapwai Mission. Guarded by friendly Nez Perce, they moved to the Willamette Valley, where they engaged in farming. At the time of abandonment the Lapwai mission had forty-four acres under cultivation and 164 horses, cattle, and hogs.<sup>9</sup> For a while Henry was commissioner of schools and Indian agent in Oregon. Eliza Spalding died in 1851.

In 1863 Spalding returned to Lapwai as a teacher. He was forced out by a change of administration in 1867, but in 1871, in accordance with President Ulysses Grant's "peace policy," Spalding resumed his missionary work in Lapwai with a reappointment by the American Board of Commissioners for Foreign Missions. He remained until his death in 1874, when he was seventy-one, and was buried near his wife at Lapwai. Evidence indicates that Spalding had greater success among the Nez Perces in the early 1870s than in the 1836-47 period.

Spalding's efforts at Lapwai were not in vain. One of his early converts was Tuekakas, who came from the Wallowa River area of Oregon. Spalding baptized him and gave him the Christian name of Joseph; he was one of the two deacons in the Lapwai church. He became known as Old Joseph. In 1840 Old Joseph's wife bore a son, also known as Joseph, who became the Chief Joseph who will be described in Chapter Thirteen—one of Idaho's best-known leaders.

Visitors to Lapwai in subsequent years found the Nez Perce continuing to farm. In 1861, when Captain E. D. Pierce led a party of prospectors onto the Nez Perce Reservation, created in 1855, they became aware of the beef, horses, corn, potatoes, and onions the Nez Perce had to sell. Dr. G. A. Noble reported to the Oregon City *Argus* in 1861: "These Indians have some fine crops here, well-fenced and apparently well-cultivated. I had not seen chicken or egg since June last, but here we saw both chickens and eggs. Chickens three dollars apiece, and eggs four dollars a dozen."<sup>10</sup>

Eliza Spalding Warren, Idaho's first white child, in her Memoirs of the West, recalls this picture of the Spalding Mission:

The Indians were settled in homes; their crops of grain were 20,000 to 30,000 bushels a year; the cows brought by the missionaries had multiplied into numerous herds; the sheep given by the Sandwich Islanders had grown into flocks. In the school which Mrs. Spalding taught there had been 500 pupils. A church of a hundred members had been gathered. The language had been reduced to writing. A patriarchal government had been established. They had adopted a code of laws. The Sabbath was observed.<sup>11</sup>

What Plymouth Rock was to New England, the Spalding Mission was to Idaho.

By 1895 the Nez Perce population was recorded at 2,000 and

130

was described as having 8,000 acres under cultivation and 10,000 acres fenced. About 350 families were engaged in tilling the soil, and their livestock included 15,000 horses and 7,500 cattle. D. E. Livingston-Little concluded, "Unlike the Indian tribes in other parts of the United States, those of North Idaho had learned how to participate in the region's economic development."<sup>12</sup>

There had been other missionary efforts. Catholic missionaries in Fort Vancouver and the Willamette Valley served the French-Canadians and others in the 1830s. In 1840, Father Pierre Jean de Smet, of Belgium, was sent by the Jesuit Order to the Flathead country of Three Forks, Montana, to locate mission sites. When the Flatheads heard that de Smet was coming they sent 1,600 of their tribe to meet "the black robe" at Pierre's Hole. He was overwhelmed by their interest. This feeling continued as he visited a dozen or more tribes living in the valleys and mountains of Oregon Country. He went back to St. Louis and then to Europe for reinforcements. Returning to the Northwest in 1841, he revisited his Indian hosts and established St. Mary's Mission in the Bitterroot Valley near Stevensville, Montana. This was the first Catholic mission in the Pacific Northwest.

De Smet soon established three other missions, one in Idaho. Even though he settled in St. Louis in 1846, he remained prominent in Northwest Indian affairs until his death in 1873, including serving as an arbitrator in several white-Indian disputes.

In 1842 de Smet commissioned Father Nicolas Point, cofounder of St. Mary's Mission, to expand the work from the Flatheads to the Coeur d'Alenes in North Idaho by establishing the Mission of the Sacred Heart on the north bank of the St. Joe River about one mile from the southern end of Lake Coeur d'Alene. Because the site was subject to spring floods and vicious mosquitoes, the mission was moved in 1846 to a site east of modern Coeur d'Alene on the Coeur d'Alene River.



Father Point, who was born in France, ventured among the Nez Perce in 1845 and remained in the Northwest until 1847. He was a topographical artist and left more than one hundred sketches that have formed illustrative material for Father de Smet's published journal.

When the Flathead mission closed in 1850, Father Antonio Ravalli, born in Italy and skilled in medicine and architecture, went to Sacred Heart. There he designed a larger new church building ninety feet long, forty feet wide, and thirty feet high with a portico supported by six massive wooden pillars. Because the Coeur d'Alenes, who constructed the building, had no nails, they bored holes in the beams and boards and put wooden pegs through the holes to hold the pieces together. For the walls they wove saplings with grass and smeared them with mud. The "Old Mission" building was begun in 1847, finished sufficiently for use in 1854, and finally completed in 1868. Still standing between Kellogg and Coeur d'Alene, the building is the oldest public building in Idaho. In 1853 Governor Isaac I. Stevens of the newly created Washington Territory described the station and its five hundred inhabitants as follows:

It is indeed extraordinary what the Fathers have done at the Coeur d'Alene Mission.... They have a splendid church nearly finished by the labor of the fathers, laymen, and Indians; a large barn, a horse-mill for flour, a small range of buildings for the accommodation of the priests and laymen, a store-room, a milk or dairy-room, a cook room and good arrangements for their pigs and cattle. They are putting up a new range of quarters and the Indians have some twelve comfortable log cabins.... They have a large cultivated field of some two hundred acres and a prairie from two to three thousand acres. They own a hundred pigs, eight yokes of oxen, thirty cows and a liberal proportion of horses, mules and young animals.<sup>13</sup>

In 1858 Captain John Mullan, who was building the wagon road that bears his name, was a guest of the Old Mission and called it "St. Bernard in the Coeur d'Alene Mountains." During the winter of 1858-59 it sheltered Father de Smet.<sup>14</sup>

When new boundaries were proposed for the Coeur d'Alene Reservation in 1877, the Sacred Heart Mission was found to lie outside the reservation, so in 1878 a new mission was begun in DeSmet, in Benewah County, where it still functions. (Another group of people wanted to use Father de Smet's name for their town. Since the name was already taken, they decided to use his name spelled backward: Temsed. Someone misspelled the name so the town is known as Tensed.)

In 1877, Father Joseph M. Cataldo was placed in charge of the nine mission stations in the Pacific Northwest, and he served as superior until 1893. A Sicilian by birth, Cataldo had entered the Society of Jesus at the age of fifteen, became a priest at twenty-five, and was assigned to the American West at his own request. During a period of language study at Santa Clara College in California he met Father Gregory Mengarini, who had participated with de Smet in the founding of St. Mary's Mission among the Flathead. From Mengarini he learned the language and customs of the Salish Indians.<sup>15</sup> He was assigned to the Pacific Northwest in 1865 and took station at the Coeur d'Alene Mission of the Sacred Heart. This frail man, called "Dried Salmon" by the Indians, subsequently lived among several other tribes, including the Nez Perce. Cataldo was a peacemaker in the Nez Perce War of 1877. He was also an accomplished linguist, eventually mastering ten Indian languages. He built reservation boarding schools, established Gonzaga College in 1883, and increased the number of missions from nine to fifteen. Cataldo organized Indian-operated, self-supporting farms, some with large herds of livestock, and opened hospitals, mission schools, and orphanages. By 1883 the number of Jesuits in the Rocky Mountain Missions had grown to fifty-three men, of whom twenty-seven were priests. For future personnel needs, Cataldo established a Jesuit novitiate at the Sacred Heart Mission at DeSmet.

Original from UNIVERSITY OF MICHIGAN One wonders about the success of the Rocky Mountain Mission founded by Father de Smet in 1841, involving as it did such a wide difference in languages. By 1873 the Catholics had baptized and retained as members about 107,000 Indians of different tribes in the Pacific Northwest, compared with 15,000 natives affiliated with Protestant churches.<sup>16</sup>

The Roman Catholics had several advantages over their Protestant counterparts. Catholic priests were unencumbered by families or individual property and could devote themselves completely to the natives and their problems. With Protestants, the challenge of feeding and clothing their families and educating their children must have taken much if not most of their energies. Another reason is that most of the Catholic missionaries were not American-born and thus were not tied to the repressive policies of the American government and military. Nearly all of the "Black Robes" were from Italy, France, Belgium, Holland, and Germany and had been exposed, almost from birth, to a multiplicity of languages. Learning languages was a necessity of life. Moreover, nearly all of them knew French, a second language for many Indians because of the long-term associations with the métis whom the Hudson's Bay Company employed.<sup>17</sup>

A still further reason for Catholic success was theological or doctrinal. About all a potential convert had to do to be baptized was express a belief in Jesus as the Christ. To become a Presbyterian, however, one had to undergo far more rigorous instruction and be able to enunciate far more complex beliefs, absorbing and reciting a full-fledged catechism that must have been difficult, at best.

The very success of the Catholics was a source of Protestant antagonism. The Catholic missionaries who came from Canada by permission of the Hudson's Bay Company were regarded as British reinforcements as well as ecclesiastical competitors. Spalding and his associates believed that the future of Oregon country belonged to their white countrymen; they were advance

Original from UNIVERSITY OF MICHIGAN

#### MISSIONARIES

agents of white civilization. In their view, Catholics were foreigners, their orders came from Rome, and the expansion of their activities was a tragedy. Anti-Catholicism was in many ways an assertion of American nationalism. Spalding was so upset with the Catholic presence that he blamed the priests for the Whitman massacre—a charge that historians have long since dismissed as having no foundation.

Not all early missionary activity occurred in northern Idaho. In 1847, the same year the Whitman Massacre caused the closure of the Lapwai Mission, the Mormons entered the Great Basin. Within a few years Brigham Young, their leader, founded several missions to convert the natives to a more sedentary lifestyle. One of these was within the territory of the Shoshoni-Bannock in central Idaho. That story, because it occurs in a different time period, will be told in Chapter Seven.<sup>18</sup>

Inevitably, there was tension between white culture and Indian culture and between different sects of white Christians. The most enduring achievements of both Catholic and Protestant missionaries were the establishment of permanent settlements, the introduction of agriculture, and the assistance rendered to Indians during their painful transition from nomadic life to the kind of culture imposed by white immigration after 1860.<sup>19</sup>

### CHAPTER SIX: SOURCES

Books on the history of the American West and Northwest that discuss the Idaho missionaries include: Billington, The Far Western Frontier, 79–90; Fuller, History of the Pacific Northwest, 124–69; Johansen and Gates, Empire of the Columbia, 159–77; Winther, The Great Northwest, 113–20; and Schwantes, The Pacific Northwest, 69–77.

Histories of Idaho that have chapters or sections on the Protestant and Catholic missionaries include Beal and Wells, *History of Idaho*, 135

1:205-15; Brosnan, History of the State of Idaho, 90-114; Defenbach, Idaho: The Place and Its People, 1:191-216; and Peterson, Idaho: A Bicentennial History, 43-46.

Histories for young people are excellent on this topic: Barber and Martin, Idaho in the Pacific Northwest, 28-34; Rawlins, Exploring Idaho's Past, 61-80; Young, The Story of Idaho, 92-101; Jensen, Discovering Idaho, 78-89; Fisher, Beyond the Rockies, 141-53; and Haines, The Story of Idaho, 50-58.

Books with treatments of topics discussed in the chapter are: Cecil P. Dryden, Give All to Oregon! Missionary Pioneers to the Far West (New York: Hastings House, 1968); Clifford M. Drury, ed., First White Women over the Rockies, 3 vols. (Glendale, Calif.: Arthur H. Clark Co., 1963-66); R. I. Burns, The Jesuits and the Indian Wars of the Northwest (New Haven: Yale University Press, 1966); Clifford Merrill Drury, The Diaries and Letters of Henry H. Spalding and Asa Bowen Smith Relating to the Nez Perce Mission, 1838-1842 (Glendale, Calif.: Arthur H. Clark Co., 1958); Allen C. and Eleanor Dunlap Morrill, Out of the Blanket: The Story of Sue and Kate McBeth, Missionaries to the Nez Perce (Moscow: University Press of Idaho, 1978); Clifford Merrill Drury, Henry Harmon Spalding (Caldwell: Caxton Printers, 1936); William N. Bischoff, The Jesuits in Old Oregon, 1840-1940 (Caldwell: Caxton Printers, 1945); Clifford M. Drury, Marcus and Narcissa Whitman and the Opening of Old Oregon, 2 vols. (Glendale, Calif.: Arthur H. Clark Co., 1958, 1973); Narcissa Prentiss Whitman, My Journal, 1836, Lawrence Dodd, ed. (Fairfield, Wash.: Ye Galleon Press, 1982); H. M. Chittenden and A. T. Richardson, eds., Life, Letters, and Travels of Father Pierre Jean De Smet, S.J., 4 vols. (New York: Harper & Bros., 1905); Robert H. Ruby and John A. Brown, The Cayuse Indians: Imperial Tribesmen of Old Oregon (Norman: University of Oklahoma Press, 1972); Cornelius J. Brosnan, Jason Lee: Prophet of the New Oregon (New York: The Macmillan Co., 1932); Clyde A. Milner II and Floyd A. O'Neil, eds., Churchmen and the Western Indians, 1820-1920 (Norman: University of Oklahoma Press, 1985); Nard Jones, Marcus Whitman, The Great Command: The Story of Marcus and Narcissa Whitman and the Oregon Country Pioneers (Portland, Ore.: Binfords and Mort,

Digitized by Google

1959); Pierre J. De Smet, Oregon Missions and Travels Over the Rocky Mountains in 1845–46 (1847); and Samuel Parker, Journal of an Exploring Tour Beyond the Rocky Mountains (repr., Moscow: University of Idaho Press, 1990).

Several helpful articles are published in *Idaho Yesterdays* 31 (Spring-Summer 1987):2-116. The entire issue carries more than a dozen articles by scholars that deal with Catholic, Protestant, and Mormon missionaries among the Indians in north Idaho. These include articles on the Whitmans and Spaldings and Catholic and Mormon missionaries. Also see Erwin N. Thompson, "Joseph M. Cataldo and Saint Joseph's Mission," *Idaho Yesterdays* 18 (Summer 1974):19-29; and Gerald McKevitt, "Jesuit Missionary Linguistics in the Pacific Northwest: A Comparative Study," *Western Historical Quarterly* 21 (August 1990):281-304.

Splendid interpretive work revising some previously held conclusions appears in Julie Roy Jeffrey, "Narcissa Whitman: The Significance of a Missionary's Life," Montana: The Magazine of Western History 41 (Spring 1991):3-15, and her Converting the West: A Biography of Narcissa Whitman (Norman: University of Oklahoma Press, 1991).

Creative Commons Attribution-NonCommercial-ShareAlike / http://www.hathitrust.org/access\_use#cc-by-nc-sa Generated on 2013-11-19 17:39 GMT / http://hdl.handle.net/2027/mdp.39015032840459





29.


138

28. The Reverend Henry Harmon Spalding was missionary to the Nez Perce at Lapwai, 1836-47, 1863-74. ISHS 42.

29. This 1901 photo shows the surviving Spalding cabin, built at Lapwai in 1836–37. SARA ANETTE BOWMAN COLLECTION, UIL 5–13–1D.

Digitized by Google

MISSIONARIES



32.

30. Father Peter de Smet was a Jesuit missionary to the Coeur d'Alene in the 1840s. ISHS 74-195.2.

31. Anthony Ravalli, Jesuit missionary to the Coeur d'Alene from 1850 to 1877, designed the Sacred Heart mission at Cataldo. ISHS 74-195.1.

32. The church of the Coeur d'Alene Mission of the Sacred Heart was built at Cataldo between 1847 and 1868. ISHS 75-5.35.

Generated on 2013-11-19 17:39 GMT / http://hdl.handle.net/2027/mdp.39015032840459 Creative Commons Attribution-NonCommercial-ShareAlike / http://www.hathitrust.org/access\_use#cc-by-nc-sa



33.

33. Father Joseph M. Cataldo directed the Sacred Heart Coeur d'Alene Mission, 1877-93. ISHS 75-228.46.

Digitized by Google Original from UNIVERSITY OF MICHIGAN

Original from

## CHAPTER SEVEN

# **Emigrant Trails**

N 1838 the United States dispatched a worldwide naval exploring expedition from Norfolk, Virginia, under the command of Lieutenant Charles Wilkes. In three years and ten months the expedition confirmed that Antarctica was a continent, made excellent charts of islands in the Central and South Pacific, and in April 1841 arrived off the coast of Oregon to strengthen American claims to the Pacific Northwest. In addition to land parties that explored Puget Sound, Grays Harbor, the Willamette and Sacramento river valleys, and Yerba Buena (San Francisco), a group under Lieutenant Robert E. Johnson explored all the way up the Columbia to the mouth of the Snake River, Spokane Falls, Coeur d'Alene Lake, Lapwai, and Fort Walla Walla. The well-publicized expedition confirmed the impressions created by fur traders, Marcus Whitman, Henry Spalding, Pierre Jean de Smet, and other explorers and settlers that the Oregon Country was ripe for agricultural settlements.

The findings of the Wilkes expedition in the Northwest were

141

Digitized by Google

Original from UNIVERSITY OF MICHIGAN soon corroborated by Captain John C. Frémont, who explored the region in 1843. A native of Georgia, educated in Charleston, South Carolina, Frémont was commissioned a second lieutenant in the United States Corps of Topographical Engineers in 1838 when he was twenty-five and accompanied the distinguished French scientist Joseph N. Nicollet on a reconnaissance of the upper Mississippi and Missouri rivers. In Washington, D.C., while engaged in further surveys and in completing maps, Frémont eloped with Jessie Benton, daughter of Senator Thomas Hart Benton of Missouri. In 1842, on an official survey, Frémont followed a path to South Pass and the Wind River Mountains of Wyoming. His report, written with Jessie Frémont's help, stirred the imaginations of Americans and was enormously helpful in pointing the way west.

The 1842 expedition was followed the next year by a reconnaissance that took Frémont to Oregon. The precise and accurate description of the route to Oregon in that report, published immediately by order of Congress, changed the entire picture of the West: no longer an uninhabitable desert, it now appeared as a land of opportunity that invited settlement. Frémont's maps, complete with mileage calculations, descriptions of the terrain, and suggested camping places, provided a prized handbook for thousands of overlanders. His descriptions of the valleys along the Bear River and east of Great Salt Lake were crucial in influencing the Mormons to settle in the Great Salt Lake Valley. Idahoans have remembered him with the naming of Frémont County.

As he crossed South Pass in August 1843, Frémont had firstclass equipment and thirty-nine men, including Thomas "Broken Hand" Fitzpatrick and Kit Carson, two of the best scouts and mountain men in Idaho's history. Frémont and his party followed the Bear River into Bear Lake Valley, then up to Soda Springs, which he called Beer Springs. He tested the gurgling carbonated water in the spring; it was eighty degrees Fahren-

Original from UNIVERSITY OF MICHIGAN heit. His party crossed the divide into the Portneuf Valley and proceeded to Fort Hall. They then followed the Bear River, investigated the Great Salt Lake, and returned to Idaho down the valley of "Pannack," now known as Bannock Creek, just west of Pocatello. Coming to the Snake River Plain, Frémont observed to the north the famous Three Buttes. Before him stretched a sagebrush desert.

Upon reaching the Portneuf Frémont described a green valley with scattered timber and the white walls of Fort Hall in the distance.

Except that there is a greater quantity of wood used in its construction, Fort Hall very much resembles the other trading posts. It is in the low, rich bottom of a valley apparently twenty miles long formed by the confluence of Portneuf River with Lewis Fork of the Columbia [Snake River] which it enters about nine miles below the fort and narrowing gradually to the mouth of Pannack Creek where it has a breadth of only two or three miles.<sup>1</sup>

The Snake River Plain to the west of Fort Hall seemed to him notably barren and hopelessly unproductive:

There does not occur, for a distance of nearly three hundred miles to the westward, a fertile spot of ground sufficiently large to produce the necessary quantity of grain, or pasturage enough to allow even a temporary repose to the emigrants. On their recent passage, they have been able to obtain, at very high prices and in insufficient quantity only such assistance as could be afforded by a small and remote trading post [Fort Boise]—and that a foreign [British] one. ... An American military post sufficiently strong to give their road a perfect security against the Indian tribes, who are unsettled in locality and very *uncertain* in their disposition, and which, with the necessary facilities for the repair of their equipage, would be able to afford them relief in stock and grain from the produce of the post would be of extraordinary value to the emigration. Such a post (and all others which may be established on the line to Oregon) would naturally form the *nucleus* of a settlement, at which supplies and repose would be obtained by the emigrant, or trading caravans, which may hereafter traverse these elevated, and, in many places, desolate and inhospitable regions.<sup>2</sup>

On September 25 Frémont and party passed through Massacre Rocks and camped on the Rivière aux Cajeaux (Raft River). On the twenty-eighth they crossed Goose Creek and spent the night at Rock Creek a few miles south of the present site of Twin Falls. (They apparently did not see Shoshone Falls.) The next morning they found Thousand Springs. Resuming their journey, on October 1, they camped on the south bank of the Snake at Kanaka Rapids, which Frémont called Fishing Falls. They found several lodges of Indians, unusually jolly and laughing loudly, presumably from the good salmon catch. The next day they were at Upper Salmon Falls, and on October 3 reached Three Island Crossing (downstream from present Glenns Ferry) and crossed to the north side (no ferry there yet) with some difficulty. On October 7, in sight of the Boise-"Wooded"-River, they were delighted to camp under fine old trees. The next two days they traveled fifty miles, camped at the mouth of the Boise, and the next morning arrived at Fort Boise, a simple house on the right bank of the Snake about a mile below the mouth of the river. Here they were hospitably received and fed by François Payette. On the morning of October 11, 1843, they crossed the Snake into Oregon and camped on the "unlucky" river, the Malheur.

Frémont continued on to the Columbia and Fort Vancouver, then down through Oregon to Nevada. Heading west, he made a rash midwinter crossing of the Sierra that is still viewed with wonder. His scattered force regrouped at Sutter's Fort, went to the Sacramento River and Yerba Buena, then moved on to Los Angeles. Finally, he headed for the Midwest on the Old Spanish Trail. In fourteen months Frémont had completed a virtual circuit of the entire West.

In 1841, two years before Frémont's passage, the first overland migration of pioneers intending to settle permanently in Oregon took place. This company of seventy persons, including Father Pierre de Smet, had Thomas Fitzpatrick and Joseph Meek as guides and John Bidwell and John Bartleson as captains. Fitzpatrick, who as noted above was a guide for the Frémont expedition of 1843–44, was born in Ireland, came to America as a young man, joined Ashley's expedition of 1823, attended the first fur-trading rendezvous of 1825, and was a founder of the Rocky Mountain Fur Company in 1830. He traveled west with Whitman in 1836. Joseph Meek was born in Virginia, fled to Missouri to escape his stepmother, then trapped in the Snake River and Utah regions for many years. As the fur trade declined, he operated out of Fort Hall as a guide.

John Bidwell, a western New Yorker who was educated in Pennsylvania and Ohio, moved to Missouri in 1839, then decided to go on to California in 1840. He formed the Western Emigration Society and by 1841 had promises from five hundred persons to journey from the Missouri River to the West. But Missouri merchants, not anxious to lose customers, furnished sufficient discouragement that Bidwell's party was reduced to sixty-nine. Organizing for the journey, they chose John Bartleson of Jackson County, Missouri, as commander of the company, which included a number of women and children. Fitzpatrick and de Smet guided them to the Platte, Fort Laramie, Independence Rock, and the Sweetwater, to South Pass and Green River Valley, to Soda Springs. At that point the party divided. Thirty-two of the emigrants went to Oregon with Fitzpatrick and de Smet; the remainder, including one woman and her young daughter, joined Bidwell for the trip to California. The Oregon-bound party abandoned their wagons at Fort Hall and continued their journey by pack train. Every experienced person seemed to agree that one could not drive a wagon to Oregon.

In 1842 a larger group of approximately 112 persons and thirty wagons followed the trail under the leadership of Dr. Elijah White, a former missionary heading to his new post as Indian agent for Oregon. Once more, at Fort Laramie, Thomas Fitzpatrick was employed as the guide, and Lansford Hastings was the captain. Born in Ohio, Hastings, who was taking his first trip west with the company in 1842, later wrote one of the early overland guidebooks, *The Emigrants' Guide to Oregon and California*—the guidebook used by the ill-fated Donner Party of 1846. Dr. White's party took with them to Oregon the news that the Presbyterian missions in Idaho and Oregon were to be discontinued, prompting Marcus Whitman to journey east to obtain a reversal.

Dr. Whitman's return to Oregon in 1843 was marked by what is referred to as the Great Migration. Spurred on by favorable publicity about Oregon, by outbreaks of malaria in the Missouri and Mississippi river valleys, by the prospect of an abundance of free land, and no doubt by the patriotic desire to bolster American claims to a rich and resourceful region, about 1,000 men, women, and children gathered at Independence, Missouri, in the early spring of 1843 for the journey. Peter H. Burnett, a Missouri lawyer, was elected captain of the train comprised of about 200 wagons and approximately 5,000 head of cattle.

Since they would not be under United States law for the six months or more on the trail, the large company adopted rules and regulations that would govern them on the journey. The "wake up" bell would be rung at 4 A.M., when they would round up, feed, and water the stock, eat breakfast, "hitch up," and be ready to depart at 7 A.M. There was an hour's stop at noon, and they halted at 6 P.M. There were specified punishments for fail-

Digitized by Google

Original from UNIVERSITY OF MICHIGAN

146

ure to carry out assigned tasks, sleeping on guard duty, and other derelictions. One group required every couple to carry their Bible; most refused to travel on Sunday. Men (or boys) usually drove the team, although when cholera or other disease or accident took the men, the women did the driving. They averaged from twelve to fifteen miles a day.

Later trains, as protection against possible Indian raids on livestock, drew their wagons into a circle each evening, the tongue of one placed under the body of the next to make a corral. These early emigrants did not have that concern, although in case of a storm or suspected thievery, the stock were gathered inside an enclosure and guards posted to watch the cattle and horses. When the group camped in the evening and circled their wagons, fire was kindled and supper prepared. Jesse Applegate, who was driving a large herd of cattle, describes a typical evening:

It is not yet 8 o'clock when the first watch is to be set; the evening meal is just over, and the corral [to keep cows out] now free from the intrusion of cattle or horses, groups of children are scattered over it.... Before a tent near the river a violin makes lively music, and some youths and maidens have improvised a dance upon the green; in another quarter a flute gives its mellow and melancholy notes to the still night air, which, as they float away over the quiet river, seem a lament for the past rather than a hope for the future.... But time passes; the watch is set for the night; the council of old men has been broken up, and each has returned to his own quarter; the flute has whispered its last lament to the deepening night; the violin is silent, and the dancers have dispersed.... All is hushed and repose from the fatigues of the day, save the vigilant guard, and the wakeful leader, who still has cares upon his mind that forbid sleep, [until] the last care of the day being removed and the last duty performed, he too seeks the rest that will enable him to go through the same routine tomorrow.<sup>3</sup>

In this and succeeding companies most of the men, the young people, and the women who were not pregnant walked across the plains. Their wagons were loaded with supplies and furnishings, and often a woman had a baby and a small child or two. Most wagons were pulled by oxen, not horses, because oxen had greater endurance and were not as tempting to Indians. Many also took mules—as pack animals and to pull wagons—because they were more sure-footed than horses and had greater stamina.

Although western movies usually feature an Indian attack, John Unruh calculated that during the period 1840 to 1860 a total of 362 overland emigrants were killed by Indians and 426 Indians were killed by emigrants. The fewer than 400 emigrants killed by Indians (a substantial number in Idaho) were less than 4 percent of the estimated 10,000 or more who died on the trail and a miniscule fraction of the 53,062 whites emigrating overland to Oregon and 200,335 traveling overland to California.<sup>4</sup> The overwhelming majority of those who died were victims of accidents or disease. There were drownings, accidental discharges of firearms, and kicks by horses and mules. Children sometimes fell off their perch and were run over by wagons. There were outbreaks of cholera, smallpox, measles, tick fever, and sickness from drinking impure water. There were births of "covered wagon babies" along the way and weddings of couples who had become acquainted on the trail.

The companies followed similar paths but meandered somewhat according to weather conditions and other factors. The Oregon Trail (referred to by Indians as "The Great Medicine Road of the Whites") was a broad avenue of paths, not necessarily one road except in narrow passes. In some places there were many parallel routes miles from each other. Emigrants hated to travel alone and in nearly every case chose to join a group.

Another reason for the bunching of wagons was that they could not leave the Missouri River Valley until the grasses were out to provide feed for their livestock, and they had to be over

Generated on 2013-11-19 17:39 GMT / http://hdl.handle.net/2027/mdp.39015032840459

the Blue and Cascade mountains in Oregon before the snows. Thus the companies left in late April and May and were over the mountains by the end of September.

An emigrant train as large as that of 1843 was bound to have conflicts, particularly between those who traveled without cattle and those who drove herds. At the crossing of the Big Blue River in Kansas a "Light Column" of sixty wagons split off under the leadership of their own captain, William Martin. The wagons in the "Cow Column," led by Jesse Applegate, followed behind. For ninety-eight days the two bands of white-topped wagons rolled westward. At Fort Hall, 1,288 miles from Independence and 786 miles from Fort Vancouver, the two columns were temporarily united. They received the usual advice from the Hudson's Bay people that they should leave their wagons at Fort Hall and go on by pack train. But Whitman had been over the trail four times and counseled them to continue their trek by wagon. There were enough men and boys, he thought, to make a satisfactory road as they went, to remove rocks, fill in holes and depressions, clear away trees, and locate suitable approaches to stream crossings.

The emigrants crossed southern Idaho in August when it was hot, dry, and dusty. The grass was brown, and the animals were tired and thirsty. It was frustrating that the cool waters of the Snake River were at the bottom of impenetrable canyons. The ever-present lava rock of the plains cut into the hooves of the oxen; some were so injured that they had to be left behind. When they reached Three Island Crossing, many found the crossing too deep and were forced to continue on the south side of the Snake to Boise. It was a rugged, dreary desert country. One described it as a "wild, rocky, barren wilderness, of wrecked and ruined nature, a vast field of volcanic desolation."<sup>5</sup> A later emigrant left this description of the country:

The country all the way down the Snake River is one of the most desolate and dreary wastes in the world. Light,



soft ground with no soil on top, looking like an ash heap, dust six inches deep and as light as flour. When a man travels all day in it he looks like a miller. You can see nothing but his eyes and they look red...the ground is covered with two of the most detestable shrubs that grow, grease wood and artemesia or wild sage.<sup>6</sup>

No pioneer seems to have given serious consideration to settling down anywhere along the trail in Idaho.

By the time the emigrants reached the Snake River country they had exhausted most of their provisions, the buffalo were behind them, and the wild game had migrated to the cool mountains. There was considerable privation. Moreover, their horses and oxen were worn out, injured, or stolen. When they encountered natives they were eager to do a little trading, and the poorly clothed, destitute Shoshoni, Bannock, and Northern Paiute also were zealous to obtain whatever the whites had to offer. The emigrants bought or traded for horses, fresh and smoked salmon, camas roots, Indian corn, potatoes, tobacco, knives, and herbs. In exchange they offered money, clothing, blankets, needles, thread, mirrors, guns, and ammunition. The diaries, letters, and reminiscences of overlanders are filled with references to swarms of Indians coming to trade and pilfer. One emigrant wrote:

Whenever we camp near any Indian village we are no sooner stopped than a whole crowd may be seen galloping into our camp, male and female. Some come to swap and others are idle spectators. The squaws do all the swapping except in the pony line. When we will not trade with them they leave with exclamations as no good, NO GOOD.<sup>7</sup>

Although sources suggest that Indians were little or no threat for most of the emigrants, more than one recorded in a diary that the principal problem in Idaho, besides the lack of available water and the dust, was the delight of local Indian bands in

Digitized by Google

stealing horses and oxen and then holding them for ransoms of clothing and blankets. The emigrants were fortunate to find lodges of contented Indians fishing for salmon at Salmon Falls and Thousand Springs, even in off-season.

The appearance of the large 1843 company in Vancouver and the Willamette Valley that fall did not exactly delight Dr. John McLoughlin, chief factor of Hudson's Bay. Although he was polite and helpful, he could see that the Oregon Country was turning into an American, rather than a British, commonwealth. Moreover, passage from the states by wagon was now firmly established, and the way was open for some new bypasses and cutoffs that would shorten the distance and lighten the burden. Ferries were built at river crossings, mills established to provide flour and other "stores," and way-stations constructed. The average number of days required to make the journey decreased from 169 between 1841 and 1848 to 128 during the 1850s.<sup>8</sup>

The annual migration of 1844 was not much larger than that of the previous year because an unusually wet spring forced a late start. But in 1845 an estimated 2,500 migrants traveled to Oregon and in 1846 about 1,200 went to Oregon and 1,500 to California. By the end of 1846, when the southern part of the great Oregon Country officially became part of the United States, approximately 6,300 persons had crossed Idaho headed for Oregon and another 2,900 had cut through part of Idaho to go to California. In 1847 another 4,000 traveled overland to Oregon and 450 to California and in 1848 1,300 journeyed to Oregon and 400 to California.

In 1841, as we have seen, an emigrant party of thirty-two under the leadership of Bartleson and Bidwell left the Oregon Trail at Soda Springs. Heading southwest to the Humboldt River in Nevada, following a route similar to that later known as Hudspeth's Cutoff, they went down the Humboldt and across the Sierra Nevada into California. This was the first group of settlers to take the California Trail. Although no parties took the trail in 1842, some thirty-eight men, women, and children headed that way in 1843 directed by Joseph Reddeford Walker. They took consolation in the fact that from Fort Hall it was 800 miles to Oregon and only 700 to Sutter's Fort, California. They trudged through the sagebrush and greasewood, and at the Raft River they left the Oregon Road to go up the Raft and over the divide to what is known as the City of Rocks, the area where the state lines of Nevada, Idaho, and Utah would meet a half-century later. Then they turned southwest for the Humboldt.

They were followed in 1844 by the Stephens-Murphy party of 53, and another group of 260 in 1845. In 1846, the year of the war with Mexico, 300 wagons on the California Trail carried upwards of 1,500 men, women, and children. With the discovery of gold in California in 1848, thousands took the route beginning in 1849—25,000 in 1849, 44,000 in 1850, and 50,000 in 1852. Some idea of the magnitude of this migration is suggested by the fact that in 1850 soldiers at Fort Laramie counted 9,000 wagons, 7,500 mules, 31,000 oxen, 23,000 horses, and more than 5,000 cows.<sup>9</sup>

The number of overland migrants accelerated rapidly, not only for California but for Oregon as well. In the years 1849 to 1860 an estimated 41,550 persons crossed Idaho to go to Oregon, and approximately 200,000 to take the California Trail.<sup>10</sup> In recognizing its own responsibilities to protect the emigrants, Congress in 1846 provided for a series of emigrant-trail forts to be built by an expedition of mounted riflemen. The Mexican War delayed action on this commitment, but in 1849 Fort Laramie was converted into an army installation, and a temporary Cantonment Loring was started near Fort Hall. The U.S. Army Fort Boise was not established until July 4, 1863, in response to emigrant and mining camp security problems, but it continued to operate until 1912. During the early 1860s Camp Connor functioned at Soda Springs, but it was abandoned in 1866. Travelers continued to use the Oregon Trail; although the Ore-

Original from UNIVERSITY OF MICHIGAN gon Short Line Railway was completed across southern Idaho in 1884, emigrant wagons continued to cross Idaho for two more decades. The trail was also used for cattle (and sheep) drives from the west to feeding grounds and markets in the upper Plains states and Midwest.

In 1849 a party of about 250 persons—most of them women and children-led by Benoni M. Hudspeth and John J. Myers ventured to shorten the route toward the Humboldt by traveling directly westward from Soda Springs. Myers, an experienced mountain man, had come over the Fort Boise California Trail alternate in 1843; both he and Hudspeth had journeyed to California with Frémont in 1845. Returning to Missouri in 1848, they led this party along a route shown to Frémont's party in 1844 by an old-time Idaho trapper. The shortcut allowed them to bypass Fort Hall but required them to cross four uncharted mountains. They managed to find enough water and ungrazed grasses for the oxen. But when they emerged from the hills east of Raft River and rejoined the regular California Trail, they were surprised to find that they were only eighty miles west of Fort Hall. Although they had saved only twenty-five miles of travel, they were delighted to have spent time at Lava Hot Springs. Because the route was passable and saved two days of travel, it soon drained the California-bound traffic from the Fort Hall road. The older road became almost deserted. Fort Hall was abandoned in 1855 when even the Oregon settlers followed Hudspeth's Cutoff.

The junction of the California Trail and Sublette Cutoff was at the Silent City of Rocks, near Almo, south of Burley and Oakley—a twenty-five-mile-square aggregation of eroded cathedrals, towers, and walls. Because it was a junction of two important trails, thousands of names and dates and messages are recorded on its sheer granite walls, some so high and remote that they must have been written by overland scribes suspended by ropes from the tops of cliffs. The site, with its weird mosques and monoliths, strange pockets and caverns, bathtubs and toad-

Original from UNIVERSITY OF MICHIGAN



Digitized by Google Original from UNIVERSITY OF MICHIGAN

Original from

stools, Dragon's Head and Old Woman, was visited by more than 80,000 tourists in 1990.

There were other shortcuts to the Oregon and California trails. In 1862 Tim Goodale, a mountain trader well acquainted with the Indian and fur trails north of the Snake River, led a group from Fort Hall directly west to Lost River, then across Camas Prairie, forging an approach to Boise that stayed north of the broad valley of the Snake. The cutoff ran south of Craters of the Moon and the sites of Bellevue and Fairfield and rejoined the Oregon Trail at Ditto Creek, near Mayfield.

In 1859 the government provided funds to enable Frederick W. Lander, an engineer, to locate a new road from South Pass, Wyoming, to Fort Hall that would lead straight west rather than following the original trail down to Fort Bridger and then back up to Fort Hall. Some 13,000 emigrants passed over Lander's Road in 1859, and with further modifications and improvements it became the standard route, obviating the necessity of going south to Fort Bridger. (Jim Bridger, who lost potential business, hated it.) The road saved an estimated 100 miles-at least five days of travel time. The Lander Road went past salt deposits in eastern Idaho later developed by the Oneida Salt Works Company, a concern that sold enormous quantities of salt to mining communities in Idaho and Montana in the 1860s, 1870s, and 1880s. When the transcontinental railroad was completed, traffic over the trail declined. The last wagons crossing it were observed at Fort Piney, Wyoming, between 1910 and 1912.

The Oregon and California trails were the most significant wagon roads through Idaho. Another of historic importance was the Mullan Road, a United States military route that connected Fort Benton, Montana, on the upper reaches of the Missouri (thirty-five miles northeast of Great Falls), with Fort Walla Walla (Wallula), Washington. The road, 624 miles long, was designed to connect the end of navigation on the Missouri with that on the Columbia. Under the direction of army lieutenant John Mullan, work on the road was started in 1859 and proceeded rapidly. At one time 150 men were at work cutting a 25foot swath through dense forests for 124 miles and 30 miles of rock, through the Bitterroot and Coeur d'Alene mountains, grading across open country, building hundreds of bridges, and establishing many ferries. The road was completed in August 1860. Almost immediately an army unit traveled its full length, an accomplishment that required fifty-seven days. The road was never important as a military route, but it played a significant role for north Idaho and Montana during the historic gold rush that began in 1861 and was resumed with undiminished vigor in the 1880s.

The road was also used by immigrants and by cattlemen driving many herds from the upper Columbia to the Montana mines. In the years from 1880 to 1910 the Northern Pacific; Chicago, Milwaukee, and St. Paul; and Oregon-Washington Railway and Navigation companies came to traverse Idaho near the line of the Mullan Road. In our day, a broad paved highway winds its way along much of Mullan's original route through scenic Idaho and western Montana.

Years after the completion of the road, Mullan, then a captain, reflected on this supreme achievement of his life:

Night after night I have laid out in the unbeaten forests, or in the pathless prairies with no bed but a few pine leaves (needles), with no pillow but my saddle, and in my imagination heard the whistle of the engine, the whirr of the machinery, the paddle of the steamboat wheels, as they plowed the waters of the sound. In my enthusiasm, I saw the country thickly populated, thousands pouring over the borders to make homes in this far western land.<sup>11</sup>

For John Mullan, all of those dreams came true.

In 1869, John Hailey, later delegate to Congress, opened a stagecoach line from Kelton to Boise. It ran northwest through the City of Rocks to Rock Creek, where it joined the Oregon Trail to Thousand Springs. There it crossed the Snake at Clark's Ferry and followed an alternate Oregon Trail to Boise. Emigrants took the train to Ogden, Corinne, and Kelton (all in Utah); used the Kelton Road to Boise; and followed the Oregon Trail from there. Until completion of the Oregon Short Line Railway across Idaho in 1883, freight and mail were carried from Salt Lake City and Ogden into Boise over the Kelton Road.

Although Indian difficulties were minor during the years of heavy wagon train migration over the Oregon and California trails, at least three massacres are a part of Idaho history. The first is the Ward massacre, which occurred near the present town of Middleton, twenty-five miles east of Fort Boise, on August 20, 1854. The five-wagon emigration train, the advance portion of a larger company that had previously split into three sections, consisted of twenty people under the leadership of Alexander Ward of Lexington, Missouri. When one of the emigrants spotted an Indian stealing a horse in midday (it was Sunday), he shot the thief. Soon a band of thirty "Winnestah" Snakes launched a furious attack. The day before three white men had been killed in the third segment of the wagon train seventy miles behind when eleven Indians had suddenly opened fire after coming up ostensibly to trade. But the small advance party suffered most. Only two boys of the twenty in the Ward train escaped, one by feigning death after he had been knocked down; the other, unconscious from an arrow wound in his side, was rescued by seven white men who were traveling east. In search of a stray cow, the men came upon the gruesome scene as the Indians were plundering the wagons. They engaged them in battle. One of their number was killed, bringing the death total to nineteen. Two days later eighteen men left Fort Boise in the hope of finding additional survivors. The condition of those they buried was revolting-women raped, scalped, and cut to pieces, and children burned alive. The Indians, who were from east of Fort Boise, took forty-one cattle, five horses, and \$3,000 in money. Shortly after the massacre three other whites were shot to death near the fort, and several others were killed on Camas Prairie, seventy-five miles from the post. A federal force of sixty-five men was dispatched to capture the murderers. Three hostile Indians were shot and three others hung at the massacre site; others were imprisoned. Since it was clear that the perpetrators of the massacre were a small band in the region, no general anti-Indian campaign of extermination resulted.<sup>12</sup>

A second massacre occurred in September 1860 on Succor Creek in present Owyhee County, about twenty miles below Shoshone Falls. The Otter-Van Orman emigrant train, consisting of forty-four persons and eight wagons, was ambushed on September 9 by Shoshoni. Four soldiers from Fort Hall helped the group defend themselves from repeated attacks for two days, during which nine of the emigrant train were killed and the covered wagons were set on fire. Then, while the Indians were engaged in plunder, some of the emigrants escaped. The Indians proceeded to kill them as they fled. The soldiers mounted the best horses and rode for help, but two of them were killed before they reached a settlement. Eventually two of the escaping emigrants reached the Umatilla Indian Agency on October 2. Meanwhile the Indians took about one hundred head of stock and all of the emigrants' provisions. The future of the thirty who escaped was bleak. By the time an army detachment, 110 men under Captain F. T. Dent, arrived from Fort Dalles and Walla Walla to rescue the destitute survivors, twenty-three had been killed by Indians, several bodies were mutilated, and four children were abducted (a Van Orman boy was finally retrieved two years later). The remaining eighteen and one soldier had wandered toward the northwest, living on berries and salmon but mainly starving. When the military arrived, there were only twelve still alive, subsisting in part on the flesh of five of their

number who had died of wounds and/or starvation. The emaciated survivors, many of them children, were taken by the soldiers to the Willamette Valley.<sup>13</sup>

Major John Owen, who had been instructed to search for the children, insisted that some of the blame for the massacre rested on the whites:

These Indians [Bannock and Shoshoni] twelve years ago were the avowed friends of the White Man. I have had their young men in my employment as hunters, horse guards, guides, &c &c. I have traversed the length and breadth of their entire country with large bands of stock unmolested. Their present hostile attitude can in a great measure be attributed to the treatment they have received from unprincipled White Men passing through their country. They have been robbed, murdered, their women outraged &c&c and in fact outrages have been committed by White Men that the heart would shudder to record.<sup>14</sup>

On August 9, 1862, about one hundred Shoshoni under Chief Pocatello gathered west of American Falls and attacked eleven wagons. By the time the rest of the wagon train approached, most of the men had been killed. The next morning 40 men went out to recover the stolen stock, but they were driven back by 300 warriors and 3 of the whites were killed. The emigrants waited until their group numbered 700 people, but they were harassed all the way to the Humboldt. This was one of the incidents that led to the Battle of Bear River—a massacre of Indians early the next year in which several hundred Indians were killed, about which more in Chapter Twelve.<sup>15</sup>

Not all purported attacks were by Indians; some were by "white Indians" pretending to be Indians. And there was unthinking killing of Indians by whites for reasons that seem ludicrous, if not downright cruel. A reprehensible example of emigrant brutality was a Texan traveling west from Fort Hall in 1845 who saw an Indian near the trail, rode up to him, struck him, handcuffed him, tied a rope around his neck, and fastened it to the rear of his wagon. The rest of the company was so intimidated by the bully that they did not interfere. This cruelty went on for a week until the Texan thought the Indian's spirit was broken, and he put him to work on various tasks including driving the wagon. One night the Indian slave disappeared, taking with him some of the Texan's personal effects, including his \$100 gun. The company members were elated, particularly when the Texan's "wonder dog" was unable to track the vanished Indian.<sup>16</sup>

Finally, there was the counterbalancing factor of numerous instances of Indian assistance to whites—providing information, food, horses, labor, and medicine.

In any case, the massacres did not prevent the migration of thousands across the labyrinths of Idaho mountains, valleys, and plains to Oregon and California in the 1850s and 1860s. Eventually, some of them would find places along the trail to establish farms and ranches. The acres of "dreary sagebrush" would be converted into irrigated wonderlands.

#### CHAPTER SEVEN: SOURCES

Virtually all histories of the West have chapters or sections on the Oregon and California trails. Among these are Billington, Westward Expansion, 509-33; Clark, Frontier America, 486-505; Billington, Far Western Frontier, 91-115; Dan Clark, The West in American History, 467-87; and Hafen and Rister, Western America, 228-45.

Histories of the Pacific Northwest with excellent chapters or sections on the Oregon Trail include: Winther, The Great Northwest, 107-26; Winther, The Old Oregon Country, 109-34; Schwantes, The Pacific Northwest, 78-94; Fuller, History of the Pacific Northwest, 180-94; and Sidney Warren, Farthest Frontier: The Pacific Northwest (New York: The Macmillan Co., 1949), 45-58.

Histories of Idaho that discuss the Oregon, California, and other

Digitized by Google

trails through the state include: Beal and Wells, History of Idaho, 1:216-41; Brosnan, History of the State of Idaho, 117-30; Hawley, History of Idaho, 1:77-87; and Defenbach, Idaho: The Place and Its People, 1:217-36.

For young people, texts that have chapters on the trail include: Rawlins, Exploring Idaho's Past, 81-89; Haines, The Story of Idaho, 59-64; Jensen, Discovering Idaho, 90-104; and Fisher, Beyond the Rockies, 155-70.


Monographic sources that treat the Oregon, California, and other trails that went through Idaho include Jay Monaghan, The Overland Trail (Indianapolis: Bobbs-Merrill Co., 1947); W. J. Ghent, The Road to Oregon: A Chronicle of the Great Emigrant Trail (New York: Tudor, 1934); P. A. Rollins, ed., The Discovery of the Oregon Trail (New York: Charles Scribner's Sons, 1935); V. E. Geiger, Ann W. Bryarly, and David M. Potter, eds., Trail to California (New Haven: Yale University Press, 1945); David Lavender, Westward Vision: The Story of the Oregon Trail (New York: The McGraw-Hill Book Co., 1963); George R. Stewart, The California Trail: An Epic with Many Heroes (New York: McGraw-Hill Book Co., 1962); Route of the Oregon Trail in Idaho (Boise: Idaho Department of Highways, 1963); John Mack Faragher, Women and Men on the Overland Trail (New Haven: Yale University Press, 1979); John D. Unruh, Jr., The Plains Across: The Overland Emigrants and the Trans-Mississippi West, 1840-1860 (Urbana: University of Illinois Press, 1979); H. J. Warre, Overland to Oregon in 1845: Impressions of a Journey across North America, edited by Madeline Major-Fregeau (Ottawa: Public Archives of Canada, 1976); Mike Hanley and Ellis Lucia, Owyhee Trails: The West's Forgotten Corner (Caldwell: Caxton Printers, 1988); William E. Hill, The Oregon Trail: Yesterday and Today (Caldwell: Caxton Printers, 1989); Bureau of Land Management and Idaho State Historical Society, Emigrant Trails of Southern Idaho (Boise: Idaho State Office, Bureau of Land Management, 1989); Jesse Applegate, A Day with the Cow Column in 1843: Recollections of My Boyhood, Joseph Schafer, ed. (Chicago: Caxton Club, 1934); George W. Goodhart and A. C. Anderson, Trails of Early Idaho (Boise: Privately published, 1940); W. Turrentine Jackson, "The California Trail" and "The Oregon Trail," in Lamar, ed., Reader's Encyclopedia of the American West, 155-56, 884-85; Irene D. Paden, The Wake of the Prairie Schooner (New York: The Macmillan Co., 1943); Federal Writers' Project of the Works Progress Administration, The Oregon Trail: The Missouri River to the Pacific Ocean (New York: Hastings House, 1939); Wilkes, Narrative of the United States Exploring Expedition, esp. vol. 4; and W. Turrentine Jackson, Wagon Roads West: A Study of Federal Road Surveys and Construction in the Trans Mississippi West, 1846-1869 (Berkeley: University of California Press, 1952).

On John C. Frémont, see Allan Nevins, John C. Frémont: Pathmarker of the West, 3d ed. (New York: Longmans, Green & Co., 1955); Donald Jackson and Mary Lee Spence, eds., The Expeditions of John Charles Frémont, 3 vols. (Urbana: University of Illinois Press, 1970-84).

Articles that are particularly helpful in gaining an understanding of the trails include: [Merle W. Wells], "Thousand Springs and Salmon Falls," *Idaho Yesterdays* 18 (Fall 1974):14–23; Howard Ross Cramer, "Geology and Hudspeth's Cutoff," *Idaho Yesterdays* 19 (Fall 1975):14–24; Clark C. Spence, "Pioneers with Wagging Tails: Dogs on the Trail to Oregon," *Idaho Yesterdays* 25 (Summer 1981):27–31; Francis Haines, Sr., "Goldilocks on the Oregon Trail," *Idaho Yesterdays* 9 (Winter 1965–66):26–30; Jesse Applegate, "A Day with the Cow Column in 1843," *Oregon Historical Quarterly* 1 (December 1900):371–83; Samuel Flagg Bemis, "Captain John Mullan and the Engineers' Frontier," *Washington Historical Quarterly* 14 (July 1923): 201–205; and T. C. Elliott, "The Mullan Road: Its Local History and Significance," *Washington Historical Quarterly* 14 (July 1923): 206–209.

Digitized by Google

#### EMIGRANT TRAILS





35.

34. Overlanders who crossed Idaho in the 1840s endured vast plains of sagebrush similar to this one north of Shoshone. COURTESY OF CARLOS A. SCHWANTES.

35. The City of Rocks in south-central Idaho was a major landmark for thousands who took the California Trail in the 1840s and 1850s. USHS.

163





36.

37.

36. Captain John Mullan was a pioneer road-builder in north Idaho. UIL 3-1691A.

37. Olds Ferry, on the Snake River near modern Weiser, was one of many that furnished transportation across Idaho streams until bridges were built near the end of the nineteenth century. DONATED BY F. CUSHING MOORE, UIL 6-29-1.

### CHAPTER EIGHT

# The Salmon River Mission

N a move similar to the location of the Presbyterians among the Cayuse and Nez Perce, and those missions that the Cath-Lolics built for the Coeur d'Alene and Flathead, the Latterday Saints established a farming settlement to work with Idaho Indians in east-central Idaho called the Salmon River Mission. The mission was located in a narrow, well-timbered river valley on an ancient Indian and trapper trail that connected the Snake River with the upper Missouri and the Bitterroot Valley. Lewis and Clark had followed that tributary of the Salmon River after their history-making crossing of the Continental Divide in 1805, but the names in the area that have come down to us are those that were provided by the Latter-day Saints. They named their post after King Limhi, an ancient Indian leader mentioned in the Latter-day Saint scripture the Book of Mormon. The spelling was soon altered to Lemhi, perhaps because that is the way the Mormon colonizers pronounced it, and today's maps now include Lemhi River, Lemhi Pass, Lemhi County, Lemhi City,

Digitized by Google

and Lemhi Indians. Virtually all of the contemporary sources of the Salmon River Mission refer to Limhi, however, and that spelling will be retained in this chapter.

The first contingent of 16,000 Mormons who had been driven from their homes in Illinois in 1846 had arrived in the valley of the Great Salt Lake in 1847, the year of failure and tragedy for the Whitman and Spalding missions. Two years later the Mormons organized the State of Deseret to encompass a large area that included all of present-day Utah and Nevada, the southeastern corner of Idaho, southcentral Oregon, southern California, northern Arizona, northwestern New Mexico, western Colorado, and central and western Wyoming. By the time Congress considered the Mormon request for statehood, however, the California Gold Rush had led to statehood for California. In the Compromise of 1850 Utah Territory, named for the Ute Indians (Congress did not approve of the name of Deseret), had been created to include Utah, Nevada, and adjoining lands in Wyoming and Colorado. Under the impression that northern Utah and southern Idaho were too cold to grow crops, the Mormons had not gone very far north of the southern tip of Cache Valley until May 1855 when Brigham Young, leader of the Mormonswho now included several thousand immigrants from Great Britain, Scandinavia, and emigrants from the American East, South, and Midwest-called twenty-seven men to found a settlement in the Salmon River country. This was the first Anglo-Saxon agricultural settlement in Idaho, and it continued only until it was abandoned in March 1858.

The Idaho colony was one of six the Mormons founded in 1855. Other outpost settlements were established the same year among Indian groups at Carson Valley, in western Nevada; Little Salt Lake Valley, in southern Utah; Elk Mountain, in eastern Utah; Fort Supply, near Fort Bridger in western Wyoming; and among the Cherokees in Indian (Oklahoma) Territory. Some three hundred missionaries were called to establish these six posts. The persons "called," that is, asked to go to what was then Oregon Territory, represented a variety of skills and were nearly all from northern Utah—Salt Lake Valley, Davis County, and Weber Valley. Their appointed leader was thirty-seven-year-old Thomas S. Smith of Farmington, Utah. A native of New York, and a Mormon since 1844, Smith became one of the LDS Church's leading colonizers. An indispensable member of the party was George Washington Hill, who had performed previous missions to Indians in the West and who knew the language of the Shoshoni. He would serve as interpreter.

Most of the persons called were young men. Some were married but at the beginning were not expected to take their wives and children. Each was given five or six weeks to prepare for the trip. The instructions to the missionaries were to settle among the "buffalo-hunting Flathead, Bannack, or Shoshone Indians," or anywhere near them that the tribes would permit. The missionaries were told to teach the Indians the principles of civilization; that is, teach them to "settle down," grow crops, build houses, take better care of each other, and live in peace with native nations and with whites. The colonists were to pack provisions to last a year so they would not be a burden on the natives but rather would have enough to share if the Indians needed help. They were expected to live exemplary lives.

The group gathered on the west side of Bear River, west of Ogden, and traveled northward to what later became Brigham City, then along the eastern base of the mountains to Collinston, up the Malad Valley, and on to cross the Bannock Mountains. Passing by the present location of Pocatello, they crossed the Portneuf River and Ross' Fork and then reached the Snake River and Fort Hall. They proceeded on to the Blackfoot River and Eagle Rock (Idaho Falls), then north to Market Lake. After crossing the lava beds they went on to Muddy Lake, then the headwaters of what they called Spring Creek (Birch Creek), and finally to the summit of the Salmon Divide at the headwaters of a fork of the Salmon River. The Mormon men had to make roads as they went along. They built bridges or forded the rivers and creeks as best they could. Their outfit consisted of thirteen wagons, with two yokes of cattle to each wagon, and a few cows. The company was wellorganized, with Smith as president, a captain, a secretary, a captain of the guard, and so on. The party was divided into messes with five or six men to a mess, each with a particular duty to perform. Each morning and evening they held a prayer meeting, each member taking his turn according to the roll call.

After a day's journey down the mountain valley, they met Rock-i-kae, also called Sow-woo-koo, chief of the Bannock. He was more widely known as "Le Grand Coquin" (The Great Rogue), having been given this name by French-Canadian trappers who regarded him as an efficient horse and cattle thief. After the missionaries explained their purpose, he said that they were welcome to any land that they might select for farming.

The missionaries traveled down the Limhi River, cutting through a narrow valley, and on June 15 stopped at a point about twenty miles above where the river empties into the Salmon River—about two miles north of the present town of Tendoy. After thirty days of travel, they were 333 miles from Ogden, as shown by the odometer they kept on the wheels of their wagons—about 370 miles north of Salt Lake City. At this location the valley was about a mile wide, the hills on the east well wooded. The location of Idaho's first white farming community, "Fort Limhi," was but a few miles from Idaho's first campground of white people at the famous Lewis and Clark Seventeen Mile Camp of 1805.

The site they chose, after conversations with mountaineers and travelers at Fort Hall and vicinity, was the summer home of three different tribes—Bannock, Shoshoni, and Nez Perce. For many years, perhaps millennia, nomadic bands had gone to the spawning beds of the ocean-run salmon. A central place like this was appealing to the missionaries because of the opportuni-

ties for service to more than one tribe. Apparently the chief of the Bannock-Shoshoni had urged them to camp there, not farther north. Most of the missionaries liked the valley and prepared to make it their home. Four of them returned to Salt Lake City almost immediately and brought their families back with them.

In the vicinity the missionaries found a large gathering of Bannock, Shoshoni, and Nez Perce who were there on their annual fishing trip. In meetings with these groups, George Washington Hill helped them to understand that the missionaries had come to teach them and would like to remain there if they had no objection. The missionaries were kindly received and were told that they might cut the necessary timber for their houses, corrals, and forts. They might kill game or catch fish for their own sustenance, but must not do so for sale or profit.

Having determined the site of the fort, the new residents dug a 300-yard ditch to convey water for irrigation and planted a garden. Although it was late in the season, they planted potatoes, peas, turnips, and corn, hoping to grow something for winter's supply. As it turned out, the planting was done too late; the crops did not mature, and each blade, as it grew out of the ground, was devoured by grasshoppers that descended in devastating swarms.

A strong corral was built for their horses and cattle, and the missionaries erected a mud-walled fort, sixteen rods square, with separate abodes to last them through the winter. They set twelve-foot logs into a three-foot ditch for a palisade. The fort wall was 2 feet wide, 7 feet high, and 165 feet long, with a gate on the east and one on the west. Thirteen cabins were initially constructed inside the fort; later the number of cabins was doubled. They also set up a blacksmith shop, a sawmill, and a well. The lumber for doors, windows, and floors was all sawed by hand. Every night a strong guard was kept over the fort and the cattle so as to prevent a surprise attack. The men never went to the timber to get logs for lumber or fuel unless they were armed with a rifle and revolver. Some of the rifles were among the first manufactured by Jonathan Browning of Ogden, who later invented the Winchester—"the gun that won the West"—the repeater pistol, the Browning Automatic, and the modern antiaircraft gun.

The summer's labor was arduous. The missionaries later testified that they had never worked so hard in their lives as during that summer. In addition to plowing, planting, and building, they also assisted Indians in their fishing. The run of salmon was such that, with willow traps, as many as 300 were caught in a few hours, weighing from twenty to sixty pounds each. These were sliced thin and hung up to dry on willow scaffolds, with a small fire underneath to smoke the fish. They were then placed inside the skins of larger salmon, tied up in bales, and put away for winter use. The Mormons later sent eight wagons of the smoked salmon with one of the parties returning to Utah.

In the fall, when it became clear that their supplies would run short and that they needed seed for next year's planting, they sent eleven men back to Ogden. The men returned on November 19 with their families and with fresh supplies. When winter set in, in November, a large number of Shoshoni camped near them, expecting the whites, as their declared friends, to share their food. The settlers complied, giving them grain and beef. They soon discovered that their food would be exhausted by spring, so a group was again dispatched to Utah for more supplies, to return by spring. Nine men made this trip, leaving on December 4 with six yoke of oxen and three wagons. Nine inches of snow were on the ground, and as they traveled the altitude increased, the snow became deeper, and the weather grew colder. They arrived in Ogden on December 26, more or less frostbitten and "mighty hungry." The group left Ogden on their return to Limhi on March 28, taking with them not only additional supplies but also twenty-two new missionaries.

Digitized by Google

Meanwhile, the Limhi colonists, in harmony with Mormon land policy, surveyed twenty-two five-acre lots south of the fort and apportioned them among the colonists by a community lottery, some of those present drawing for those who were absent. They attended classes in the Shoshonean languages (Shoshoni, Paiute) during the winter, three evenings each week, and some of them became quite fluent. Three of the men married Indian women. Meetings were held each Sunday, and more than one hundred natives were baptized.

In the spring of 1856 the colonists planted ninety bushels of wheat, barley, oats, and peas, as well as many garden vegetables. But the grasshoppers hatched their eggs by the millions and the offspring devoured all the young crops, leaving the fields barren. The mission suffered during the summer from want of bread. For weeks they lived on fish, butter, and milk. Because of their failed crops, about nine of the missionaries left for Utah on June 30 to get new supplies and seed wheat. Four new missionaries arrived during the summer. In August two men were sent to carry mail to Utah and presumably to bring some back. Late in the fall three men were sent with additional mail to Utah, with the understanding that they would return in the spring.

In May 1857 Brigham Young and a large entourage of church authorities and their families visited Fort Limhi. The company included many of Young's closest associates—115 men, 22 women, 5 boys, and fifty-three wagons and carriages, with an average of three horses or mules each. Among those on the trip was Milo Andrus, founder of a large Idaho clan (not, however, a direct ancestor of Governor Cecil Andrus, a Missouri Synod Lutheran). The purpose of the trip was to encourage the missionaries at Fort Limhi, but it was also a pioneer equivalent of a vacation to "see the country": the only known occasion when Brigham Young and his associates took along their families and friends with the primary purpose of enjoying the scenery. The party left Salt Lake City on April 24, traveled to Ogden and up the Malad Valley to Fort Hall and Bannock Creek, and on May 1 reached the Snake River, which they crossed in safety. Reaching Fort Limhi on May 8, the group remained five days. They left for Salt Lake City on May 13, arriving on May 27 after thirty-three days on the trail.<sup>1</sup>

In a meeting at the fort, Young told the missionaries that they had settled so far from "home" in Utah that immediate help could not be sent if needed. He thought they should have stopped near the Blackfoot River, just north of Fort Hall. Otherwise, he was pleased with their work. Now that they had settled at Limhi, he would strengthen the mission to give it greater chance of success. The men were exhorted to be patient and kind, to encourage and instruct the Indians, and to do everything possible to create good feelings. Young held conferences with Tio-van-du-ah (Snag), head chief of the Shoshoni, and had a smoke and long friendly talk with him. Snag, who succeeded Cameahwait as leader of the Lemhi Shoshoni, was guite possibly a nephew of Sacagawea. Young gave him presents of blankets and other goods. Arrapeen, head chief of the Utahs, had come with Young's party, and he participated in these conversations.

Young made a major effort to acquire Fort Hall and almost succeeded; but the federal government had other ideas. One other consequence of the visit was the formation of an exploring party to go farther north to investigate possibilities of establishing other settlements. The party explored the Bitterroot Valley and the Deer Lodge and other valleys in what later became Montana, including the locations where now stand Butte, Helena, the Flathead Reservation, the Big Salmon Forest, and other places along the Lewis and Clark Trail. Although nothing resulted at the time from this effort, some of the Salmon River missionaries drove teams to supply foodstuffs to miners in these regions after the discovery of gold in the 1860s. The settlers continued to have trouble with grasshoppers in 1857, but they succeeded in raising a fair crop of potatoes and other vegetables and 2,500 bushels of wheat. They had demonstrated that grain could be raised on the headwaters of the Salmon River. They built a gristmill and dug additional irrigating ditches and a large canal.

Threshing was done by oxen and flails and separated by a fanning mill. The ground was cleared in a circle about thirty feet in diameter and grain was laid lengthwise along the edge of the circle about six sheaves wide. The center of the ring was left bare. Five or six yoke of oxen were then fastened together, one yoke after another, forming a circle, while the driver occupied the center of the circle, driving them in a continuous round. In this way the grain was thoroughly tramped out. The straw was then pitched away while the chaff and grain were pushed into the center of the ring. The edge was again filled with fresh sheaves and the process repeated again and again until a large stack of chaff and grain was in the center of the ring. With the completion of the threshing, the next step was placing the grain in front of the fanning mill to clean it.

In September, as the threshing was being done, two of the men were sent back to Utah to carry the mail and reassure everyone that the mission had raised good crops and had maintained peace with the Indians.

When the men reached Utah, however, they learned of an occurrence that proved to be catastrophic. A federal army of 2,500 men, "the Utah Expedition," was headed for Utah to discipline the Mormons. Disgruntled Utah officeholders had gone to President James Buchanan in Washington and declared that the Mormons were plotting to set up an independent republic, were insubordinate to federal authority, and were conniving with Indian tribes to subvert federal control. Without notifying Brigham Young, governor of the territory, Buchanan appointed a new governor, Alfred Cumming of Georgia, and sent a major force of the U.S. Army to establish and maintain federal dominion. Since they had not been notified and since the troops had been dispatched with much secrecy, the Mormons concluded that the troops were coming to conquer them, to drive them out of their homes, as had been done in Missouri in the 1830s and in Illinois in 1846. Brigham Young and his associates issued a proclamation—"We are being invaded"—declared martial law, and made preparations to defend their homes.<sup>2</sup>

Despite this danger to their Utah refuge, word of which had come to Brigham Young on July 24, 1857, Mormon leaders followed through with their promise to strengthen the Salmon River Mission by calling, in the fall of 1857, an additional thirty-two men, some of them with wives and children, to join the settlers at Fort Limhi. Most of them were from the Farmington area of Utah. They started north in October, following the route first taken in 1855, and reached Fort Limhi on October 27 after twenty-five days on the trail. The Salmon River colony now consisted of one hundred souls.

One would be surprised if the arrival of these additional settlers did not cause the Shoshoni-Bannock to view the growth of the Mormon colony with some concern. They were likely already provoked by the cutting of timber, the two hundred cattle pastured on the meadows, the shipment of salmon to Utah, and the repeated trades with the Nez Perce—who sometimes fought the Shoshoni-Bannock. Now here was evidence of intended permanent and extended settlement.

With the added personnel at Limhi, the missionaries built a new "Lower Fort," four miles below (north of) Limhi, thereby increasing the acreage and giving more room for new arrivals. Milton D. Hammond, a twenty-six-year-old veteran of a Michigan regiment in the Mexican War of 1846-48, was appointed president of the new little community.

Trouble began at Limhi in the early winter of 1857-58. It was apparently touched off by mountaineers. Many of them had spent time in Missouri, where there had been anti-Mormon feeling since 1831; some had visited the camps of the Utah Expedition and had willingly imbibed the prejudices against the Mormons expressed by the soldiers and officers. But there were other troubles. The missionaries maintained friendships with tribes that were enemies of each other. The Mormon friendship with the Nez Perce, for example, was an offense to the Bannock and Shoshoni, even though the many favors rendered to them were even more substantial than the friendship extended to the Nez Perce.

On December 21, forty lodges of Shoshoni arrived at the fort. The Shoshoni-who, unknown to the missionaries at the time, were returning from a raid on the Nez Perce-were treated kindly and were fed by the mission. A few days later a band of Nez Perce arrived looking for stolen horses. They also were treated kindly and fed, were "put up" in the log houses, and their animals were placed in the fort corral. The Bannock, more enterprising and warlike than the Shoshoni, had planned a raid on the Nez Perce horses and were frustrated and offended that the Mormons had put the horses in their corral.<sup>3</sup> There was a contention between the Nez Perce and Bannock, but the trouble was smoothed over by Thomas Smith, the Limhi president. They smoked a pipe of peace, and the Nez Perce left the next day in good spirits. But that was just a facade, for that night they returned and stole some fifty Shoshoni and Bannock horses-at least, this is what the Shoshoni reported to the missionaries. The Bannock vowed to punish the Mormons, who, they thought, were instruments in the damage done to them by the Nez Perce.

On January 13, 1858, six of the men at the fort were sent out to their herd some miles away. On their arrival, they found one or two cattle gone. They went in pursuit of the Indians and after twenty miles found them in possession of meat from one of the oxen whose carcass had been found eight miles back. The missionaries demanded a horse to pay for the slaughtered cattle. The Indians complied but bided their time.

In February a volunteer officer in the Utah Expedition was in

the Bitterroot Valley seeking recruits for an onslaught on the fort to carry off the cattle and sell them to the army. Upon learning this, John Owen, Indian Agent in the Bitterroot Valley, persuaded the mountaineers to abandon participation in the scheme to steal the livestock because of the good that the missionaries were accomplishing with the Indians.

On February 7, a large band of Shoshoni arrived at the fort on their way to fight the Nez Perce. They demanded to be fed and housed and the demand was met. They left the next day. Two days later an Indian stole the horse of President Thomas Smith. A company was sent out; they found the horse eighty miles east of the fort. Sensing difficulties, leaders moved the families in the lower settlement into the fort on February 11. On February 24, a mountaineer rode into the camp and warned the missionaries that the Indians were talking of burning their haystacks and stealing their horses and cattle. They took some precautions, but not enough.

The very next day, February 25, some two hundred Bannock and Shoshoni galloped toward the Limhi cattle herd, grazing two miles from the fort. Seeing their approach, a party of ten men from the fort rode out to protect the herd. The Indians reached the herd first and began to encircle the cattle. George McBride "waved his hat around his head a few times, a veritable challenge, uttered a yell, dashed over the hill and down among the Indians" in a brave attempt to turn the cattle back. The Indians shot him and took his horse. He was later found scalped and stripped of his revolver and clothing. Orson Rose, who happened to be on the side of the herd nearest the fort, dropped into heavy sagebrush when the firing commenced. The Indians riddled the brush with shot but did not hit him. He hid until night and returned safely to the fort. President Smith and Ezra Barnard hastened toward the herd to save it. The Indians fired at them. Smith was wounded but managed to return safely to the fort. Fountain Welch was wounded, as were several others;

James Miller was killed. The Indians drove off the entire herd, consisting of 235 cattle and 31 ponies. Several herders barely escaped, and one of them, who had been missing, was later found dead, scalped, and stripped.

For the next two weeks, the men at the fort spent their time in building bastions, strengthening the fort, digging holes in which to cache their wheat and other provisions, and standing guard. On February 28, three days after the attack, President Smith held a camp meeting at which it was decided to send a dispatch to Brigham Young asking his advice on the proper course to pursue. Two men were chosen to carry the dispatch. With trepidation, they left in the night and with good luck were able to slip past the hostiles.

On March 5, three Shoshoni came to the fort as delegates, they said, of the Shoshoni chiefs. They said they wanted to make peace and were willing to bring back the cattle. They said they had only thirty head, as the Bannock had taken the remainder and all the horses. Three days later they brought back twenty-eight cattle. On March 11, they brought back eight more. The Indians now said that a majority of the stolen cattle had been driven to the army at Soda Springs and exchanged for items that the Indians desired.

Those who have studied the matter carefully believe that the causes of the attack are complex. Apparently the Bannock were the chief perpetrators. There is considerable evidence that they were encouraged by mountaineers who charged that the Mormons were planning to take over their lands and drive off the game. The Bannock were also incensed by the friendly treatment the Mormons had given the Nez Perce. Brigham Madsen concludes that the Bannock were encouraged to engage in their age-old custom of horse-stealing and war because the Nez Perce had stolen their horses, which called for retaliation and replacement; white traders in Beaverhead, having been commissioned by the Army, had advertised they would pay high prices for cattle and horses; and the war of the United States against the Mormons assured the Indians that any hostile action would result only in applause, not punishment.<sup>4</sup>

Meanwhile, the two missionaries sent to Brigham Young arrived in Salt Lake City after some narrow escapes. The president ordered Colonel Thomas Cunningham of the militia, with 100 mounted men and twenty wagons laden with needed provisions, to accompany the missionaries back to Fort Limhi. Another company of fifty, under twenty-five-year-old Captain Horton D. Haight, started from Farmington. An advance contingent of these relief expeditions arrived in the fort on March 21. They took with them Young's instructions to abandon the mission and return to Utah. Ten men immediately were sent to Utah with the mail and various other properties. As they neared the Bannock range, while passing through the narrows on Bannock Creek, they were ambushed by Indians and one of the men was killed and scalped; a horse and mule were also killed.

After a few days of preparation Fort Limhi was abandoned and left in the hands of the Indians. As they left, Thomas Smith gave one thousand bushels of mission wheat to Chief Snag, who had been baptized a Mormon and who, along with his followers, wept at the departure of the Mormons. The missionaries arrived in Ogden on April 11. Two births had occurred on the way, but the passage was safe and without serious incident.

When the men reached their northern Utah communities, they discovered to their dismay that their and their neighbors' homes were empty. Most of the people in northern Utah had packed up and gone south—to central and southern Utah. As the federal army had approached Utah in the summer and fall of 1857, the Utah militia had slowed them and delayed them by a variety of tactics, forcing them to "hole up" at Fort Bridger, then in Utah Territory. President Buchanan had been informed of the falsity of the charges that had been made against the Utah Mormons and had sent out a presidential commission to achieve a

Digitized by Google

peaceful solution to the conflict. But the army, under Albert Sidney Johnston, would certainly head for the Salt Lake Valley when the snows melted in the spring, and Brigham Young was fearful that they would seek to occupy the Mormon metropolis and that some of the more belligerent Saints would give them an excuse to start shooting. In a dramatic gesture to win national sympathy, Brigham Young asked his followers, on March 18, 1858, to abandon their homes and move south. Some 30,000 made the move in the weeks that followed, and they included most of the families of the Salmon River missionaries. Within a day or two, most of the missionaries were on the road to try to find their families. After the federal army marched through the Salt Lake Valley on June 28 and went on to establish Camp Floyd forty miles to the south, northern Utah settlers were instructed to return home.

Thus ended the Salmon River Mission; the Mormons had not been able to maintain a settlement at Limhi. Later, a government reservation was established a little above the Limhi location, which began to appear on maps as Fort Lemhi and the Lemhi Valley Indian reservation. Not surprisingly, there were things that none of the missionaries could forget—the beauty of the country, the productivity of the soil, and the friendliness of most of the Indians.

Several of the men later moved to Idaho Territory to make their homes. Among them were Thomas S. Smith, leader of the mission, who went to Wilford, a beautiful tract lying between Henry's Fork and Teton River, where he served as one of the first settlers and bishop. Another was Horton D. Haight, leader of one of the rescue groups, who later moved to Oakley and served as bishop and as first Cassia Stake President of that Latter-day Saint community. He was a Cassia County Commissioner and president of the Oakley Cooperative Mercantile Institution. Captain Haight's chief lieutenant, Thomas E. Ricks, later returned to the Upper Snake River Valley to found Rexburg and other Mormon settlements in the region. Even Brigham Young, in his brief journey to the fort in 1857, was impressed with the country. After the end of the Utah War episode, he encouraged families to settle northern Cache Valley, Malad Valley, and points north and west. As a result, the first permanent non-Indian settlement in what is now Idaho was made by Latter-day Saints in Franklin in 1860.

#### CHAPTER EIGHT: SOURCES

On the Salmon River Mission I have relied heavily on John V. Bluth, "The Salmon River Mission," Improvement Era (Salt Lake City) 3 (September, October 1900):801-815, 900-913; Brigham D. Madsen, The Bannock of Idaho (Caldwell: Caxton Printers, 1958), 84-110; and John D. Nash, "The Salmon River Mission of 1855: A Reappraisal," Idaho Yesterdays 11 (Spring 1967):22-31. Other important sources include "The Salmon River Mission: The Founding of Fort Lemhi," in Beal, History of Southeastern Idaho, 136-52; "The Salmon River Mission," in Milton R. Hunter, Brigham Young the Colonizer (Independence, Mo.: Zion's Printing and Publishing, 1945), 334-41; Kate B. Carter, ed., "The Salmon River Mission," in Our Pioneer Heritage, 20 vols. (Salt Lake City: Daughters of Utah Pioneers, 1958-78), 7:141-200; "The Salmon River Mission, 1855-1858," in Beal and Wells, History of Idaho, 1:242-65; David L. Crowder, Tendoy: Chief of the Lemhis (Caldwell: Caxton Printers, 1969), 30-37; Henry L. Talkington, Heroes and Heroic Deeds of the Pacific Northwest (Caldwell: Caxton Printers, 1942); W. W. Henderson, ed., "The Salmon River Mission: Organization and Founding," Utah Historical Quarterly 5 (January 1932):3-24; William G. Hartley, "Dangerous Mission at Fort Limhi," in Kindred Saints: The Mormon Immigrant Heritage of Alvin and Kathryne Christenson (Salt Lake City: Eden Hill, 1982), 71-83; and Charles E. Dibble, "The Mormon Mission to the Shoshoni Indians," Utah Humanities Review [now Western Humanities Review] 1 (January, April, July 1947):53-73, 166-77, 279-93.

There are many original manuscripts in the LDS Church Library-Archives, Salt Lake City. The most important of these are the "Manuscript History of the Salmon River Mission," the 1855–58 diary of Thomas S. Smith, president of the mission; and the journal of David Moore, clerk of the mission. The library-archives also has the diaries and personal histories of about twenty other participants in the mission.

Digitized by Google



38. This Fort Lemhi cabin, built in 1856, was one of a cluster of cabins that housed the Latter-day Saint colony at Lemhi, the first white settlement in east-central Idaho. ISHS 166-F.



Digitized by Google

### CHAPTER NINE

## The Gold Rush of the Early 1860s

XCEPT for the Mormons at Franklin, the settlement of Idaho and the creation of Idaho Territory were indirect outgrowths of the gold rush to California. Some 300,000 Americans, Mexicans, Chinese, and South Americans had rushed to California after James Marshall's discovery of gold at Sutter's Fort in 1848. As that Eldorado began to play out, gold seekers rushed to the Fraser River in British Columbia in 1858, to the Comstock Lode in western Nevada and Pike's Peak in Colorado in 1859, and then to northern Idaho and Montana in 1860-62.

Elias Davidson Pierce is credited with the discovery that led to Idaho's first gold rush. A native of Ireland who migrated to Virginia in 1839, he was practicing law in Indiana when, at the age of twenty-four, he volunteered to serve in the Mexican War. There he earned the rank of captain. Shortly after his discharge he joined the California gold rush as both prospector and trader. He served in the California legislature in 1852 and later that

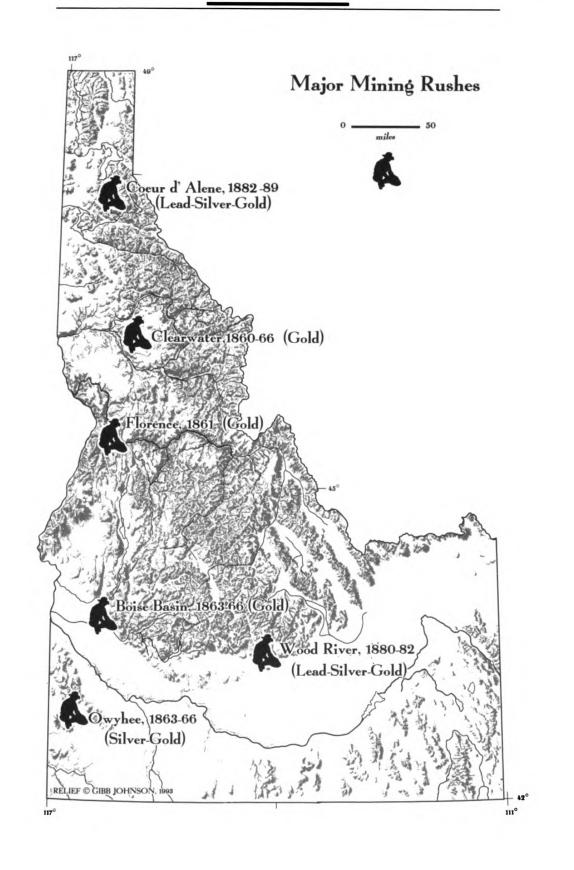
183

Digitized by Google

year he joined a retired Hudson's Bay Company trapper on a trip to the Nez Perce country, where he did some trading. He was attracted by the stories of the presence of gold and looked for an opportunity to return. In 1857 he was back trading in the Nez Perce country, but Indian turmoils signified that the time was not yet ripe for prospecting. In 1858 he joined the throng of prospectors going to the Fraser River in British Columbia, north of Lake Okanagan. He returned to the new town of Walla Walla, in Washington, where he tried farming and cattle raising.

Shortly before, the United States Army had defeated the Coeur d'Alene, so at least a part of eastern Washington and northern Idaho was safe for whites. (At the time what is now Idaho was in Washington Territory, and it remained so until 1863.) Remembering his earlier Nez Perce experience, Pierce smuggled a prospecting outfit into the camp of his Nez Perce friend Wislanaeqa. What he found excited him. The Nez Perce had signed a treaty with the whites in 1855 establishing a large Nez Perce reservation in central Idaho. Pierce tried to interest the tribe in letting him and others open mines on the reservation. The Nez Perce refused; they could not understand the white man's eager search for gold and did not want whites on the reservation. Undeterred, Pierce went to Walla Walla, attracted ten returnees from Fraser River, and in August sneaked by Nez Perce guides to establish a camp on the north fork of the Clearwater.

Traveling on foot toward the Clearwater country, Pierce and his party encountered a Nez Perce camp near what is now Lewiston. He attempted to persuade Chief Timothy, who had been converted to Christianity by the Spaldings, that he should allow whites to pass through the reservation to prospect. The Nez Perce were strongly opposed, but the chief restrained his people from using force to prevent Pierce and his associates from prospecting. There is a legend that Chief Timothy's eighteen-yearold daughter, with the Christian name of Jane, guided them past the modern site of Moscow and then southeast near present-day



Kendrick. Recent historians have expressed doubt about the story of Jane (later Jane Silcott) and believe the guide, if there was one, was a young Indian male.<sup>1</sup>

In the Clearwater Valley, about 150 miles from Walla Walla, the group prospected forty miles of rivers and creeks. One afternoon, said to have been September 30, they camped at the mouth of Canal Creek, a tributary of Orofino Creek, itself a tributary of the south branch of the Clearwater River. A member of the party, Wilbur F. Bassett, a carpenter, dug up a shovelful of dirt that contained "flour gold"—also called "oro fino," Spanish for "fine gold." The enterprise was a success.

Pierce returned to Walla Walla with something less than \$100 in gold dust. There he organized a party under the leadership of Sergeant John Calhoun Smith to go to Canal Gulch in November. Pierce City was founded on December 3. During the winter the group staked off seventy-one claims; built cabins; sawed lumber for rockers, a long sluice, and sluice boxes; and continued prospecting. They employed proven techniques and equipment used in other gold fields.

Following the California example, the men held an open meeting on January 5, 1861, to organize the Oro Fino Mining District to govern the territory surrounding Oro Fino Creek. They elected officers and drafted rules. The twenty-four rules of this first mining district in Idaho included, for example:

1. All American citizens may locate and hold claims.

2. Each mining claim shall consist of 150 feet from the place of beginning and running up or down the gulch or stream upon which it may be located, and extending from bluff to bluff on said gulch or stream, unless said bluffs be more than 250 feet from each other.

3. [Because claims could not be worked in the winter] No claim shall be considered forfeited from the first of December to the first of June, on Oro Fino Creek, nor on the tributaries thereof, from the first of December until the first of April. 4. All claims shall be considered forfeited within fifteen days from said dates if not worked.

5. All claims shall be worked at least one day in seven, otherwise they are considered forfeited.

12. Any citizen may hold one creek, one hill, and one ravine claim.

14. Any person disabled by sickness shall not forfeit his claim.

15. Claims shall be distinctly marked by notices at each end of the bounds thereof, in the name of the claimant, and no more ground shall be deemed claimed than are included in such notices.

16. Any person, who by proof, shall pull down or destroy any notice on any mining claim, or the laws of this district, shall be fined in any sum that the miner's court of enquiry may direct.

17. No person who may hold a mining claim, shall forfeit said claim by reason of being compelled to leave the district for provisions for himself or company; Provided, he does not absent himelf for a longer period than twenty-five days.

18. Any person or persons who may have grievance to settle, shall do so by arbitration; each party choosing a person to settle the matter, and in case they cannot agree, for the two arbiters to choose a third arbiter, a majority of whom shall settle the difference; and in case they do not settle the matter, then a call for a miners' meeting, who shall assemble and settle such matter as they may deem fit.

24. These laws to be amended hereafter, at the option of the miners, and to take effect from and after their passage.

M. More, Chairman

John W. Park, secretary<sup>2</sup>

"M. More," the chairman who signed the proclamation, may have been J. Marion More, a native of Tennessee, who had gone to California in 1850, joined the Clearwater rush in 1861, represented the miners in the Washington legislature in 1861, and lobbied for the creation of a new territory for the miners.<sup>3</sup> He and his colleagues in the Oro Fino District set up a do-it-yourself kind of jurisprudence that had been widely applied in California, Nevada, and Colorado and would apply until county government was established. (Local laws were recognized by the federal government in 1866 and codified into laws in 1872.) Because the men had made their own rules, they felt free to take the law into their own hands if there was violence or robbery. Little attention was paid to due process.

Early in 1861 Sergeant Smith returned to Walla Walla with \$800 worth of gold dust. The dust was shipped to Portland, and within days—just about the time of the booming of cannon at Fort Sumter, South Carolina—hundreds of fortune-seekers were on their way to Pierce City. A new mining camp, Oro Fino, was founded about two miles from Pierce City and about forty miles north of the present Idaho city of the same name.

In this beautiful Clearwater Valley, surrounded on all sides by trees, one thousand persons were reported present by May 1861, including two hundred French, Spanish, Mexicans, and Dutch, and about a dozen families with women and children. The steamer *Colonel Wright* operated on the Snake River, which meant that miners could ship to within fifty or sixty miles of the mines. An enterprising young Nez Perce named Reuben built a ferry across the Snake River at the mouth of the Clearwater, which suggests that at least some of the Nez Perce were not objecting to this "invasion" of their land so long as it did not interfere with their hunting and root lands. There was widespread belief that this was the biggest find since the California gold fields of 1849. Word was that a man could make eight to ten dollars a day.

Although the original miners in Pierce City were mostly from Oregon and Washington, those arriving in the summer of 1861 and succeeding years were mostly from California or returnees from the Fraser River stampede. The men chartered steamers

Digitized by Google

#### GOLD RUSH

from Victoria and San Francisco and then went up the Columbia to the confluence of the Snake and Clearwater rivers. A leading steamer on the Columbia was the *Idaho*—a name that had originally been proposed in 1859 for Colorado Territory and that was still used at Idaho Springs, a small village beneath Mount Evans west of Denver. Because so many of the miners en route to Clearwater area had sailed on the *Idaho*, persons often referred to them as Idahoans, a name that proved to be prophetic.

Steamship passengers landed at a location on Indian land where, in June 1861, the town of Lewiston was established. Named after Meriwether Lewis (of Lewis and Clark fame), the town for a year or two had so many tent houses that it was nicknamed "rag town." Overnighters could stay at the Luna House, a flimsy structure with canvas roof and walls and an earthen floor, managed by Hill Beachy, of whom more later. In 1862 eggs were \$1 per dozen, butter \$1 per pound, and whisky \$3 to \$5 per gallon.

One of those who rushed to the Idaho mines in 1862 was Alonzo Leland, a native of Vermont who had gone to Oregon in 1850. He lost his Idaho mine to claim-jumpers and returned to Lewiston to help John H. Scranton and others establish a newspaper, *The Golden Age*—Idaho's first and its leading newspaper until 1863.

Some contemporaries complained of the lawlessness around Lewiston. Such outlaw activity appeared near most of the gold mines. Among so many men with so little governmental supervision some foul play was inevitable. In the summer of 1862 gangs of highwaymen occasionally held up a miner thought to be carrying dust, so even complete strangers often banded together and traveled in groups to be able to defend themselves if held up. Pat Ford, who conducted a Spanish dancehouse in Oro Fino, was killed by one of these groups, supposedly because he recognized some of them and would betray them.<sup>4</sup>

That same summer Henry Plummer, a professional gambler,



was in north Idaho for a month or two. There were contemporary rumors that he operated one roadhouse between Lewiston and Walla Walla and another between Lewiston and Oro Fino and that he and his "gang" robbed men of valuable property. Historical research has failed to find solid evidence to support these accusations. Later Plummer was hanged by a vigilante group in Montana. (At the time Plummer was hanged the area was still Idaho, but no one today thinks of the vigilantes of Virginia City, *Idaho*.) Men in Lewiston formed their own vigilante group in 1863 and arrested and hanged three men for the robberies of three miners. Other outlaws fled.

By the end of June 1861 about 3,000 men resided in the mines, and more were coming in by the hundreds. Impatient with the failure of Olympia to organize the area politically, the miners held a mass meeting at which Shoshone County-the first county in what is now Idaho-was organized and officers elected. The two-story log courthouse at Pierce City, still standing and one of the oldest public buildings in Idaho, served as Shoshone County's official courthouse until 1884. Application was made for a post office. The community was thriving. Many thousands of dollars in gold dust were being carried out at every opportunity. By the middle of the summer of 1861, according to the contemporary Oregon City Statesman, Oro Fino had six restaurants, two hotels, twenty whiskey shops, ten gambling saloons, two bakeries, one watchmaker, thirty stores, one bookstore, one barbershop, four meat markets, three doctors' offices-in all, seventy-five buildings.

There were northerners and southerners, farmers and professors, stoics and profligates, preachers and merchants. There was plenty to quarrel about, even to fight about. It is remarkable that there was so little crime. In the end, wrote W. A. Goulder, who spent four years in the Clearwater region in the early 1860s, they "were fused and blended and moulded into a people that have given us the model political community that we are today proud to call the State of Idaho."<sup>5</sup>

#### GOLD RUSH

Captain Pierce had always believed that the "show" of gold at Pierce City was an indication of a rich central deposit that would eventually be found in the Clearwater region. Prospectors spread out in every direction. One group of fifty-two left Oro Fino in May 1861 to explore the south fork of the Clearwater. The Nez Perce warned them that the area was closed, and half of the group turned back. Willing to risk war—or perhaps quite sure that the Nez Perce would stop short of that alternative—the other half obstinately continued when Nez Perce backs were turned. In June, with no Indian intervention, they found gold at a place they called Elk City about sixty miles south of Pierce and Oro Fino. Gold was also found at Newsome, a few miles northwest of Elk City.

Another party of twenty-three left Oro Fino in July 1861 and on August 12 found gold on the Salmon River, fifty miles southwest of Elk City and about 110 miles southeast of Lewiston. There were showings in several locations, but the basic settlement was placed at Florence, where the Summit District was organized on September 16. These mines were also within the Nez Perce reservation. The Indians took the strongest measures short of war to prevent a rush, but without success.

From the workings at Pierce City and Oro Fino, Elk City and Newsome, and the Florence area about \$3 million worth of gold dust was transported down the Columbia by express companies on Oregon Steam Navigation Company boats. Much more may have been carried out personally by the miners. (The Oregon Steam Navigation Company had been formed in 1860, as if in anticipation of the Idaho miners' rush that began in 1861.)

The winter of 1861-62 was severe and prolonged, not only in the mining areas but throughout the Northwest. The Clearwater, the Snake, and even the Columbia froze over; boat transportation was impossible. Cattle died by the thousands, as did many travelers and settlers. Despite the heavy snowfall, ice-choked streams, and bitter wind, the trails to Oro Fino and to Florence were kept open. Some miners using Norwegian snowshoes (skis) 191

Digitized by Google

succeeded in beating their way through.<sup>6</sup> The nearby Nez Perce, having been taught principles of compassion and helpfulness by the missionaries, furnished food, medicine, and other supplies.<sup>7</sup> (Judging by their treatment of Lewis and Clark, they might have done so anyway.)

The long winter evenings were devoted to reading old newspapers and available books. Goulder found one person who had a nearly complete set of the novels of the Sir Walter Scott. His cabinmates agreed to buy the books if Goulder would read them aloud evenings. In the process Goulder read aloud all of Scott's stories except *The Fair Maid of Perth*, which he decided was unsuitable for "a wild mining camp." Goulder also says there were games of chess and weekly meetings of the Oro Fino Lyceum and Debating Club.<sup>8</sup>

There was drinking, of course. Saloonkeepers employed men to carry kegs of alcohol, together with what Goulder called vials of chemicals that would convert the alcohol into the "mildly exhilarating fluids of various names and colors, and flavors to suit the whims and tastes of his customers." Wrote Goulder: "With my own eyes I have seen a very superior quality of both Bourbon and Cognac manufactured in five minutes from alcohol, water, and burnt sugar, with a slight admixture of other ingredients, the compound equaling, in its most desired effects, the best imported beverages of the most ancient vintage."<sup>9</sup>

Beginning in 1862, tired of waiting for government service, the miners employed Israel Burr Cowen, a native of Wisconsin who had gone to California in 1849 and remained there twelve years, to carry the mail the eighty miles each way between Pierce City and Lewiston. He used snowshoes during the winter. He also served as probate judge for Shoshone County, was later sheriff, and still later a county commissioner. Cowen performed the mail service on foot, taking ten days each way, carrying a load of between sixty and eighty pounds on his back, in addition to his blankets and provisions. The task was rendered all the more difficult because he was club-footed, his crippled foot making a track at right angles with the other.<sup>10</sup>

Another who carried mail and express between Lewiston and Pierce City in the early sixties was Joaquin Miller (Cincinnatus Heine Miller), who subsequently went to Oregon and also served as a pony express messenger. He later achieved recognition for his poetry, especially in England, where he attained fame as a frontier poet—"The Byron of Oregon." Unfortunately, some of his statements about Idaho in his autobiographical *Memorie and Rime* (1884) are not entirely trustworthy.

As word of the richness of the Salmon River mines spread, several thousand Argonauts moved in. Approximately 10,000 flocked to that basin in June 1862. But not enough mines existed to serve all the newcomers at any of the locations, so many of the new arrivals turned elsewhere for possible opportunities. Among these was James Warren, who on July 22, 1862, organized a settlement just south of the Salmon called Warrens. (Secesh Valley in the Warrens District was named for the many Confederates who worked there.) Another group went south to prospect in Boise Basin.

The Florence area gave the richest promise. Situated near the center of a high basin surrounded by snow-capped mountains, the hundreds of burning campfires gave the appearance of an army camp. Because of the high altitude Florence had severe frost almost every night during the summer of 1862, and on July 3 of that year there was a blinding snowstorm. Nevertheless prospectors continued to come, not only from California and the Pacific Northwest, but also from Missouri, Minnesota, and Colorado, by riverboat, horseback, and stagecoach.

In the summer of 1862 one party heading for the Salmon River mines strayed from its course long enough to prospect on the upper Missouri, then on the westernmost border of Dakota Territory. Their discovery of gold at Grasshopper Creek and the organization of a miners' district at East Bannack in August 1862 resulted in a miners' rush to what is now western Montana. Many of the miners left Florence and headed for East Bannack by the Nez Perce Trail. When prospectors discovered Alder Gulch early in 1863, Virginia City (Montana) became a new mining center. There were more than 11,000 people in Madison County, where Alder Gulch was located, by 1864. An even more important discovery was made that year in Last Chance Gulch, from which Helena emerged. Clearly it was becoming more and more difficult to administer Washington Territory from Olympia and, to the east, Dakota Territory from Yankton.

In the meantime the throng of prospectors spreading over the region discovered gold in the Boise Basin on August 2, 1862. The members of this little party, led by George Grimes and Moses Splawn, had scarcely reached the scene of their discovery before they were reportedly attacked by hostile Indians and Grimes was killed. The group went back to Walla Walla, recruited additional prospectors, and returned to the basin to resume their search. They found paying quantities of dust at several locations, with some claims extraordinarily rich. William Purvine reported from Grimes Creek on October 14 that the new placers were yielding \$18 a day. The mad rush was on.

J. Marion More led the party that on October 7 founded Bannack, which became the leading city in the basin. Because the reinforced Grimes-Splawn party claimed all the workable properties in the area of their first discovery, latecomers named it the Hog-Em District (later named Pioneerville) and went on to found other districts at Placerville, Centerville, Buena Vista, and West Bannack (later named Idaho City). More reported that a claim near Placerville had been returning \$300 per day and that Lyman Shaffer had found a good quartz lode there. Reports of astonishingly rich claims kept the rush going throughout most of the winter, with a speed-up in the spring of 1863. At Placerville ditches were dug, sluices installed, and miners were hard at work using the water in the spring run-off. By June the

# GOLD RUSH

Placerville area had a population of 2,000, eighty-seven frame and log houses, thirteen saloons, five blacksmith shops, seven restaurants, and five meat markets that dispensed two tons of beef daily.<sup>11</sup> By the end of 1863, 16,000 miners lived in Boise Basin, and they had taken out \$6 million in gold dust.

Thirty miles in a straight line northeast of the present city of Boise, the basin was a deep, saucer-like, timbered tract of 150 square miles among the mountains. Five hundred miles from Olympia and continuing to increase in numbers, the miners in the basin could hardly be denied having their own territory. More, who continued to represent them in the Washington Legislature, lobbied with the hope of establishing a new territory.

Most of the thousand who joined the 1863 rush to the basin sailed up the Columbia to Umatilla and then took a pack train or saddle train over the Blue Mountains, through the Grande Ronde Valley, and across a long stretch of alkaline desert to the diggings. The first saddle train, which arrived in the Boise Basin in April 1863 with sixteen passengers, was under the management of John Hailey. A native of Tennessee who had moved to Missouri, Hailey went to Oregon in 1853 when he was eighteen and moved on to the Florence mines in 1862. There he decided to become a packer and stage driver in time to serve the rush to Boise Basin in 1863-64. He later became Idaho's delegate to Congress and secretary of the Idaho State Historical Society, and he wrote an informative *History of Idaho* that generations of readers have found fascinating. Stage service to the Boise rushers was also provided by the noted transportation entrepreneur Ben Holladay, who had established the Overland Stage Line from Kansas to Salt Lake City and triweekly service from Salt Lake City to Boise and Walla Walla.

Within a year of its founding, Idaho City (still called West Bannack with the Montana spelling) had 6,167 people, including 360 women and 224 children, and 250 businesses. These included a printing office, eight bakeries, nine restaurants, twenty-five saloons, forty variety stores, fifteen doctors, twentyfive attorneys, seven blacksmith shops, four sawmills, two dentists, three express offices, five auctioneers, three drugstores, four butcher shops, three billiard tables, two bowling alleys, three painters, one photographer, three livery stables, four breweries, one harness shop, one mattress factory, and two jewelers.<sup>12</sup> There were also Protestant and Catholic churches, a school, a hospital, and a theater. Three additional theaters were founded the ensuing winter. Idaho City was now the largest city in the Northwest, even greater than Portland.

The rush was filling the basin. By the end of September 1863, Placerville had 3,254 people; Fort Hogem or Pioneer City, 2,743; and Centerville, 2,638. Boise City, which had just been founded in July, had about one thousand. Many of the newcomers had come from north Idaho. By the fall of 1863 Pierce City was down to 508; Florence, 575; Warrens, 660; Elk City, 472; and Lewiston, 414. Of the 16,000 in the basin, about half were miners and the other half merchants, artisans, and professional people.<sup>13</sup> The *Boise News* was first published September 29, 1863, on a printing press secured from Walla Walla. One of the newspaper carriers was James H. Hawley, later governor of Idaho and author of a four-volume *History of Idaho*. A large number of newcomers were emigrants from Missouri and Arkansas, bent on escaping the guerrilla warfare in their states. They brought "nice" girls, and there were many marriages.

To protect the miners from hostile Indians a military post was established on the Boise River on July 4, 1863, and called Fort Boise. The military had reached Boise on June 30 and selected their fort site on July 4, the day of Lee's battle at Gettysburg and Grant's capture of Vicksburg. The new Fort Boise had no connection with the old Hudson's Bay Company trading post that went under the same name. The location of the new fort, with its tasteful buildings of sandstone and fine parade ground, was the beginning of Boise City—platted July 7 by a small group of local

### GOLD RUSH

settlers. Boise City thus arose as a trading, not a mining, town, and a year and a half later it was also the state capital. Located in the center of a smooth valley of the Boise River—a valley about fifty miles long by five or six in width—it had an agricultural capacity and was soon producing food for the miners and feed for the livestock. By the fall of 1865 it had about 2,000 inhabitants. An eastern journalist who visited was impressed: "The broad, level, treeless avenues, with their low, white, verandahed warehouses, log-cabins, neat cottages and evershifting panorama of wagons and coaches, Indians, miners, farmers, and speculators remind one of a prairie town in Kansas or Iowa."<sup>14</sup>

In tandem with the mining boom came a steady growth of farmers and homesteaders hoping to earn income by filling the demand for food and feed. In 1864 Robert, John, and Alexander McKenzie joined the goldseekers moving eastward along the Oregon Trail to the new Eldorado in Boise Basin. They stopped at a pleasant site on the Boise River just north of Black Canyon, about twenty-five miles downriver from Boise. There they built a cabin where Robert's wife came to live the next year. Some other families settled on the strip of land bordering the river at a community later called Middleton. Many of them were refugees from the Confederate South; others were mostly from the Midwest. Some of these people cleared land and planted crops. The venture proved profitable: peddlers came by every week or two to buy whatever the settlers had to sell and take it to the mines. Ninety percent of the heads of household in Middleton in the 1870 census were farmers or farm workers, many of whom also had ties with nearby mining areas. Nearly all the land between Boise City and the canyon was claimed by such would-be homesteaders. So well developed did the farming become that a gristmill was founded at Middleton in 1869.15

The rush to Boise Basin kept up during the winter of 1863-64 and gained momentum during the spring. Production

figures for the richer claims were high. On one of them, six men realized \$1,000 in one twenty-four-hour day; in another, six men made seventy-two ounces in a twenty-four-hour day, worth a little more than \$1,000; in a third seven men recovered thirtyfive pounds of gold in nine days, worth perhaps \$8,500. While water was available, the work went on twenty-four hours a day, day after day. The water supply began to fail around the end of May, but before that happened, a mine near Idaho City earned \$15,000 in one week in May, less \$7,000 in expenses, leaving \$8,000 in profit for the four partners.<sup>16</sup>

Early in 1863 there were other placer discoveries along the south fork of the Boise River at Rocky Bar, about sixty miles from Idaho City, and in August other discoveries at nearby Atlanta. Both eventually became rich quartz districts.

In May a party of miners under the leadership of Michael Jordan prospected a gold-rich stream, named Jordan Creek, in the Owyhee Mountains about one hundred miles south of Boise Basin. They located a bar called Discovery Bar just above what became Delamar. The men held a miners' meeting, organized a district, established rules, and continued their prospecting up the creek, where they established Happy Camp and appropriated the better ground before the inevitable rush. When word of this discovery reached the basin, some 2,500 men hurried to the new diggings.

The initial Jordan Creek placers that were worked that summer before the water gave out yielded \$15 to \$18 per day. Goldbearing gravel was shoveled directly into sluices, and bedrock was only three to six feet below the surface. The work continued through 1864, but by the end of that season most of the placers were finished.

The first camp in the Owyhee District, as laid out in the summer of 1863, was Boonville. The name of the settlement was later changed to Dewey in honor of Colonel W. H. Dewey, a pioneer mining entrepreneur in the district. A little later Ruby City was founded, to be eventually absorbed by Silver City. All were very rich producing areas.

Virtually all of the mining in Idaho from 1860 to 1864 was placer mining, the simplest kind of mining. The earth's core being hot, the molten metal oozed up over time through cracks and crevices. In the millions of years of geologic formation, mountains thrust up, and with erosion these mineral veins cropped out. With further erosion loose fragments or nuggets were mixed with gravel and could be found underneath the surface of existing and extinct streambeds. In some cases the action of the elements broke up the nuggets into infinitesimally fine fragments, so that the gold resembled a kind of flour. It was nevertheless separable with the use of quicksilver (mercury), which clung to the gold and could be separated later by heating.

Prospectors were often young men, some not much more than boys, working with one or more experienced older men, nearly all unmarried. As a group of them, usually four to ten, went to a likely area, they took along food and equipment enough to last several weeks and shovels, picks, axes, and gold pans. They were heavily armed to prevent robbery. They usually walked, leading their pack animals. As they came to a likely-looking gulch, streambed, or hillside ledge, they dug down to bedrock and panned for specks of gold. If, after several tries, they averaged seven cents of gold dust in the pan (gold dust was worth about \$15 per fine ounce), they would stake out a claim. After testing the whole area for a mile or two around to see if the field was worth working, they would stake off individual claims and organize a miners' district.

Placer gold was attractive because it could be mined with simple devices—and hard work. The gold was initially located by using a pan, perhaps twelve to eighteen inches in diameter and between three and four inches deep. The sand and gravel to be tested were placed in the pan and submerged in water. The pan was swirled in a circular motion and the heavier material

Digitized by Google

(gold is very heavy) settled on the bottom. Lighter material was poured off, additional water was added, and the same process repeated until the "dust" was recovered. A few verifiable flakes might be worth seven or eight cents per pan—enough to make the work worthwhile.

When the prospectors settled down to more permanent mining, they often used a rocker—a wooden frame about four feet long, a foot or two wide, and two feet high. On top was a hopper with a piece of perforated sheet iron as its bottom. Below the hopper was an apron of canvas or cloth below which were a series of cleats or blocks called riffles that caught the gold and heavier material as the water washed through. Sand and gravel would be shoveled into the hopper and water was poured in as the frame rocked. Some of the gold was caught in the apron. As the water and gold-bearing solution passed over the riffles the heavier gold was caught behind the riffles.<sup>17</sup>

If a running stream could be dammed and diverted to the claim, as at Oro Fino and Florence and to a lesser extent in Boise Basin, miners installed a string of sluice boxes or a flume with riffles across the bottom to catch the gold as it sank while running water carried away the rest of what was shoveled into the sluices. Lumber from the trees on the hillside was whipsawed to make the flumes and sluice boxes. The working of a claim usually required several men—two men to shovel gravel into the sluice boxes; another to fish out the boulders carried down by the stream; a fourth to throw the wasted sand and gravel as far as he could; a fifth to pour quicksilver into the moving mass of water, sand, gravel, and boulders; two others to strip the overburden from the sand and gravel.

Some companies worked both day and night shifts. Obviously, the finding had to be rich to bring a return to all of these partners. In order for each of these seven men to earn \$8 per day, their operations would have to yield four ounces of dust. Many reported that the Clearwater claims averaged that much for at least four years.<sup>18</sup> Not only was the process tedious, mining was hard physical labor. The typical picture of a mining district is not one of shooting up saloons and robbing the stage and express companies, but of hundreds of men toiling in the hot sun to earn a worthwhile pouch of dust. The men who laid the foundations for establishing Idaho were hard workers—persistent, patient, and, at times, rewarded.

According to Goulder, all the operations ceased on Saturday evening. Sundays were devoted to paying the workers, repairing equipment, purchasing supplies and provisions, card-playing, and "socializing." In Oro Fino the Wells Fargo express man arrived from Walla Walla on Sunday noon after three days on the trail. He brought papers carrying news of the Civil War, letters from loved ones, and packages with supplies.

The circulating medium of gold-rush society consisted primarily of gold dust. Shortly after the Civil War began, the United States government found it impossible to maintain the gold standard (a fixed quantity of gold backing the currency and gold coins in circulation) and so, beginning in 1861, the government went on a paper basis by issuing United States Notes. These were called greenbacks because of their color. Greenbacks were not well received, especially in the West, where they were called "Lincoln Skins." Until that time, the only paper money consisted of notes issued by state-chartered banks, business corporations, partnerships, and individuals. These notes were printed on all sorts of paper, were of various sizes and designs, and were almost always inadequately secured by gold. Counterfeiting was easy and commonly practiced. Indeed, the nation was flooded with what was called "shin-plaster" money that was largely worthless. Having no need for paper money, the people in Idaho's gold country simply used gold dust or nuggets. There was no gold coin; the government had withdrawn it and private individuals were not yet set up with a mint.

The dust was passed by weight. Small purchases, as for a

Digitized by Google

glass of whiskey, were made in terms of pinches, a pinch being the amount of gold dust that could be raised out of a miner's pouch between the thumb and forefinger. In fact, a phrase often used in the financial world, "How much can you raise in a pinch," originated in California in 1849, when employers were concerned that their clerks have large hands so they could raise a satisfactory amount in a pinch. A bartender customarily wet his thumb and forefinger before dipping it into the miner's bag of gold dust. The dry dust would be dropped into the saloon's till and the dust that clung to his finger would be rubbed off in his vest pocket as his "tip" on the transaction.

There were problems with this kind of payment because not all gold dust was equally valuable. Some persons added a little sand to the gold dust to increase its bulk and weight; others made imitation gold dust ("bogus") using base metals. Indeed, Bogus Basin, now a popular ski resort, was named for counterfeiters headquartered there who substituted colored lead for gold dust to increase their assets. Even authentic placer gold varied in richness because some silver was always mixed with it. The prevalence of impure gold dust caused some merchants to raise the price of their goods by twenty-five or fifty percent. Saloonkeepers sometimes compensated for adulterated gold dust by providing their scales with heavier weights; honest purchasers were thus short-changed.<sup>19</sup> When persons presented greenbacks for payment, they were depreciated from their face value, sometimes to as low as 35 cents on the dollar. A store would sell an article for \$1 in gold or \$3 in greenbacks. Most of the greenbacks that reached the region were picked up by merchants and sent east to pay for merchandise or to pay taxes. Nevertheless, even when greenbacks circulated far below par, some merchants preferred them because of experiences with bogus and varying value.

Idaho has always been, historically, a "hard money" state, preferring gold and silver, when possible, to paper. That tradi-

Digitized by Google

tion began with the very founding of the territory during the gold rush. Idahoans have been suspicious of paper money, and since many transactions during the early years were in gold and silver, the use of metal currency became a strong habit.

D. E. Livingston-Little estimates the production in the Nez Perce and Salmon River camps during the years 1860 to 1866 as follows: Elk City, \$2.7 million; Pierce, \$2.8 million; Warrens, \$4.5 million; Newsome, \$400,000; and Florence, \$9.6 million. Production in north Idaho was estimated as \$1,000 in 1860, \$2.4 million in 1861, \$8.4 million in 1862, \$4.5 million in 1863, \$4 million in 1864, \$2.4 million in 1865, and \$2.1 million in 1866.<sup>20</sup> The mines in the Boise Basin, worked for a longer period of time, produced perhaps \$66 million in gold.

In subsequent years prospectors would discover numerous deposits of quartz gold and "lodes" and "veins" of gold and silver. A new kind of mineral activity emerged. But in the meantime, Washington Territory had difficulty controlling these thousands of citizens located so far away from Olympia who in fact represented a majority of the citizens of Washington Territory. Puget Sound residents, fearful of losing control, realized that it was necessary to split off the rapidly growing eastern portion.

## CHAPTER NINE: SOURCES

Especially detailed and well-researched are Merle W. Wells, Gold Camps and Silver Cities, Bulletin 22 of the Idaho Bureau of Mines and Geology, 2d ed. (Moscow: The Bureau, 1983), which gives the history of mining activity in the Boise Basin and Owyhee County in the 1860s; and Merle W. Wells, Rush to Idaho, Bulletin No. 19 of the Idaho Bureau of Mines and Geology (Moscow: The Bureau, 1961), a history of mining in north Idaho in the 1860s.

General histories of Idaho and parts of Idaho that include substantial sections on early mining activities include: Hubert Howe Bancroft, History of Washington, Idaho, and Montana, 1845–1889 (San Francisco: The History Company, 1890), 406–41 et passim; John Hailey, The History of Idaho (Boise: Syms-York Co., 1910), 19–44, 61–76, 91–99; W. J. McConnell, Early History of Idaho (Caldwell: Caxton Printers, 1913), 55–110; Hiram T. French, History of Idaho, 3 vols. (Chicago: Lewis Publishing Co., 1914), 1:26–39; Hawley, History of Idaho, 1:115–31; Merle Wells and Arthur A. Hart, Idaho: Gem of the Mountains (Northridge, Calif.: Windsor Publications, 1985), 35–51; Brosnan, History of the State of Idaho, 135–75; Defenbach, Idaho: The Place and Its People, 1:257–342; Beal and Wells, History of Idaho, 1:281–324; Peterson, Idaho: A Bicentennial History, 54–68; and Livingston-Little, An Economic History of North Idaho, 23–52.

Local histories that have important chapters on early mining include: M. Alfreda Elsensohn, *Pioneer Days in Idaho County*, 2 vols. (Caldwell: Caxton Printers, 1947–51); Annie Laurie Bird, *Boise, the Peace Valley* (Caldwell: Caxton Printers, 1934); Merle Wells, *Boise: An Illustrated History* (Woodland Hills, Calif.: Windsor Publications, 1982); and Harry B. Averill, John M. Henderson, and William S. Schiach, *An Illustrated History of North Idaho* (n.p.: n.p., 1903).

The books of Idaho history written for young people also include chapters or units on early mining in Idaho.

All of the general histories of the American West and the Pacific Northwest have substantial sections on early mining in Idaho. Histories of mining in the West that include helpful information about mining in early Idaho include: William S. Greever, *The Bonanza West: The Story of the Western Mining Rushes*, 1848–1900 (Norman: University of Oklahoma Press, 1963; rpr., Moscow: University of Idaho Press, 1991); T. A. Rickard, *A History of American Mining* (New York: The Macmillan Co., 1932); Clark C. Spence, *British Investment and the American Mining Frontier*, 1860–1901 (Ithaca, N.Y.: Cornell University Press, 1958); Muriel S. Wolle, *The Bonanza Trail: Ghost Towns and Mining Camps in the West* (Bloomington: Indiana University Press, 1953); John Fahey, *The Ballyhoo Bonanza: Charles Sweeny and the Idaho Mines* (Seattle: University of Washington Press, 1971); Rodman W. Paul, *Mining Frontiers of the Far West*,

### GOLD RUSH

1848–1880 (New York: Holt, Rinehart and Winston, 1963); Clyde P. Ross, Mining History of South-Central Idaho (Moscow: Idaho Bureau of Mines and Geology, 1963); William J. Trimble, The Mining Advance into the Inland Empire, Bulletin of the University of Wisconsin, No. 638 (Madison: University of Wisconsin, 1914); Vardis Fisher and Opal Laurel Holmes, Gold Rushes and Mining Camps of the Early American West (Caldwell: Caxton Printers, 1968).

A series of nine articles appeared in the issues of *Idaho Yesterdays* from the fall of 1959 to the summer of 1962 reprinting original newspaper accounts of the Clearwater gold rush and the Salmon River rush to Florence. These clarify the Idaho gold discovery just as it was reported in contemporary papers. Other articles, in addition to those mentioned in the notes, include: Merle W. Wells, "History of Mining in Idaho," in *Idaho's Mineral Industry*, Bulletin No. 18 of the Idaho Bureau of Mines and Geology (Moscow: The Bureau, 1961), 9–18; and August C. Bolino, *The Role of Mining in the Economic Development of Idaho Territory*, Information Circular No. 6, Idaho Bureau of Mines and Geology (Moscow: The Bureau, 1960), a reprint from *Oregon Historical Quarterly* 59 (June 1958):116–51.

Several numbers in the Idaho Historical Society Reference Series discuss aspects of the mining history of Idaho. A personal history written with literary flair, which contains significant material on early mining history, is William Armistead Goulder, *Reminiscences: Incidents in the Life of a Pioneer in Oregon and Idaho* (repr., Moscow: University of Idaho Press, 1990), 196–242. An early account of the plunderers and murderers by an unknown author is *The Banditti of the Rocky Mountains and Vigilance Committee in Idaho: An Authentic Record of Startling Adventures in the Gold Mines of Idaho* (Chicago, 1865; repr. Minneapolis: Ross & Haines, 1964).

Theses and dissertations that treat Idaho mining history include: Robert Wayne Smith, "History of Placer and Quartz Gold Mining in the Coeur d'Alene District" (M.A. thesis, University of Idaho, 1932); Ralph Burcham, Jr., "Reminiscences of E. D. Pierce, Discoverer of Gold in Idaho" (Ph.D. dissertation, Washington State College, 1957); Ralph Burcham, Jr., "Elias Davidson Pierce, Discoverer of Gold in Idaho: A Biographical Sketch" (M.A. thesis, University of Idaho,



1951); and Robert L. Romig, "The South Boise Quartz Mines, 1865– 1892: A Study in Western Mining Industry and Finance" (M.A. thesis, University of California, Berkeley, 1951).

Also helpful are Otis E. Young, "The Prospectors: Some Considerations on their Craft," in John Alexander Carroll, ed., *Reflections of Western Historians* (Tucson: University of Arizona Press, 1969), 121–33; and Elliott West, *The Saloon on the Rocky Mountain Mining Frontier* (Lincoln: University of Nebraska Press, 1979).

Digitized by Google

GOLD RUSH



39.




39. Captain E. D. Pierce discovered gold at Pierce City, named after him, in August 1860. ISHS 2749.

40. Many prospectors like this old-timer sought their fortune in gold by panning Idaho streams for nuggets. ISHS 75-209.2.

40.

207



41. This first photograph of Lewiston, taken in 1863, shows the historical landmarks associated with the establishment of the territorial capital at Lewiston. UIL 5-7-42.

42. Pack trains, like this one on the street of Orofino, were common sights in territorial Idaho. ISHS 1888-G.

Digitized by Google

# CHAPTER TEN

# The Creation of Idaho Territory

HE United States was experiencing its worst moments in 1863. The Civil War battle of Gettysburg occurred in late June and early July and left almost fifty thousand men wounded, killed, or missing. The battles of Chancellorsville, Vicksburg, Chickamauga, and Chattanooga were not quite as deadly, but they were destructive and troubling. In addition, the nation had sought to regulate its banking system in the interests of financing the war by passage of the National Banking Act, general conscription had been ordered, and the Homestead Act of the previous year had been designed to increase the supply of food and fiber by promoting agricultural expansion in the West.

The miners' rush into the Clearwater region (Pierce City, Oro Fino, Elk City), into Salmon River (Florence, Warrens), into Boise Basin (Idaho City, Centerville, Placerville), along with Rocky Bar, Atlanta, and Owyhee, had proceeded apace. By 1863 there were (in addition to the Indians) almost a thousand persons in Clearwater, another five hundred in Florence, per-

209

Digitized by Google

haps twenty thousand in Boise Basin and Owyhee, and twelve thousand additional in East Bannack and Virginia City. The time was ripe for the creation of a new territory.

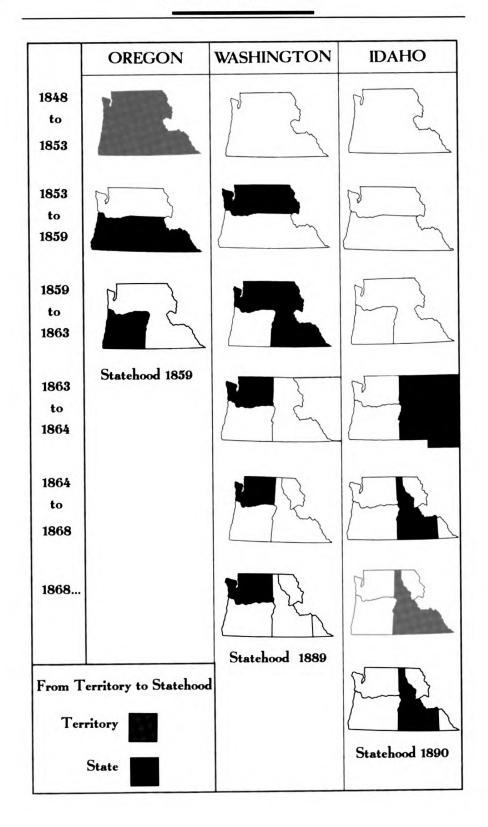
From the era of Lewis and Clark's expedition until 1820, Idaho was included in what was known as the Columbia River Country. After 1820 the region was called the Oregon Country, and it included what later became the states of Oregon, Washington, Idaho, western Montana, western Wyoming, and the southern two-thirds of British Columbia. (Most of Montana and Wyoming were in Indian Country-earlier part of Louisiana Territory.) When the British Columbia region was awarded to England in the Treaty of 1846, the northern border of the United States was fixed at the forty-ninth parallel. In 1848 Congress established Oregon Territory; Washington, Idaho, western Montana, and western Wyoming became part of that huge land area. In 1853 Oregon Territory was split when Congress created Washington Territory for the benefit of the 4,000 or fewer scattered settlers north of the Columbia River. Washington Territory thus formed the northern half and Oregon Territory the southern half of the enormous geographic area that had been Oregon Territory for five years. Northern Idaho was in Washington Territory and central and southern Idaho remained in Oregon Territory.

In 1859, when Oregon became a state, the area of it was reduced to its present size. The remainder of Oregon and Washington territories was incorporated as part of the greatly expanded Territory of Washington. That was the situation in 1860 when gold was discovered along the Clearwater River in what is now Idaho. As the population of the region built up in the Clearwater, Salmon, Boise Basin, and Owyhee districts—all regarded as a part of eastern Washington territory, and all separated from the territorial capital by towering mountain ranges and semi-hostile Indians—consideration was given to creating a new territory.

Three proposals to establish the new territory were offered. One proposal would place eastern Washington (east of the Cascades), Idaho, and western Montana (some of which was in a new territory) together with Walla Walla or Lewiston as the capital. Walla Walla and Lewiston favored this proposal, each hoping to be the capital. The second proposal would extend the line separating Oregon and Washington east; all above the line (eastern Washington, northern Idaho, and western Montana) would be Washington Territory, with Walla Walla or Lewiston as the capital, and all south of the line and east of Oregon would be in a new territory to be called Montana Territory. This would include almost all of the Idaho and western Montana gold mining regions and also Wyoming. The capital city would presumably be Idaho City. An actual bill making these provisions was passed by the United States House of Representatives on February 12, 1863, but was never implemented.

The third proposal, the one eventually adopted, provided that the eastern border of Washington Territory should run straight north from the eastern border of Oregon—due north from Lewiston—and Olympia would remain the capital city of Washington. The remainder—all of Idaho, all of Montana, and nearly all of Wyoming—would be placed in a new territory to be called Idaho Territory. Lewiston would be the provisional capital. Eventually, everyone was sure, a new territory or territories would have to be created out of this expansive region to serve the needs of what would become, in due time, Montana and Wyoming.

Puget Sound interests obviously wanted to hold on to as much territory as they could without giving up the capital of Olympia; they left Washington with an area east of the Cascades that had little in common with the coastal area, creating sectional problems that have plagued Washington ever since. On the other hand, the city of Lewiston, as the connecting link with the mining regions in the Clearwater and Salmon Mountains, wanted



Original from UNIVERSITY OF MICHIGAN

the boundary to extend as far west as possible. In this way Idaho retained the western boundary of the new territory, and when the state was admitted in 1890 the western border remained intact.

Congress, of course, had expected the inland empire to be settled slowly, over a period of several decades. The gold rush to Idaho changed that perspective. When the Washington elections were held in 1861, the newly organized Shoshone County cast more ballots than any other part of Washington, which forced the Olympia people to acknowledge the need for a new territory lest they lose control of their entire territory. Their plan, the one eventually adopted, was to keep Washington as large as possible and yet get rid of the mining population that was now the controlling majority.

Abraham Lincoln on March 4, 1863, signed the Organic Act creating Idaho Territory, the last great territory in the United States. Covering an area of 325,000 square miles, the territory was larger than Texas but smaller than Alaska. The advantage of territorial government was that Congress supplied most of the essential expenses to run the area. The disadvantage was that those who ran the territory-governors, secretaries, supreme court justices, attorneys, marshals, and other officials-were appointed by the president of the United States and confirmed by the Senate. They often had few roots in Idaho country. Even the territorial legislatures, although elected by the voters in the territory, were paid with federal funds. Along with executive and judicial officials, they received supplementary pay from Idaho's treasury that doubled their salaries, but that was not supposed to be needed. From 1863 on, territorial citizens worked toward the goal of statehood by building stable communities, developing a constitution, and persuading Congress that they were "ready."

By the time Idaho Territory was created, it had four counties: Shoshone, founded in 1861; Nez Perce, 1861; Idaho, 1861; and Boise, 1863. The territorial legislature consisted of a Council of seven members and a House of Representatives of eleven members. The seven members of the Council were from Boise (two), Madison (Virginia City), Beaverhead, Idaho, Nez Perce, and Shoshone counties. (Boise County included southeastern and south central Idaho.) The eleven members of the House were from Boise (five), Idaho (two), Nez Perce (one), Beaverhead (one), Madison ( one), and Shoshone (one). The voters also elected a territorial delegate to the U.S. House of Representatives, who represented them in deliberations but without voting privileges.

The name given to Idaho Territory is not easily explained. As early as the fall of 1859 the miners in the Pike's Peak region held an election in what they called Jefferson Territory to elect a territorial delegate to Congress to lobby for territorial status. For various reasons the group was represented by three persons. They soon learned that there was opposition to singling out a particular United States president for honor in this way, and a variety of other names was suggested: Lafayette, Columbus, Franklin, San Juan, Yampa, Arapahoe, and Idaho. The last, George M. Willing suggested, meant Gem of the Mountains. Idaho seemed to be the preferred name. As James S. Green, chairman of the U.S. Senate Committee on Territories, declared: "Idaho is a very good name. In the Indian language [he did not say which one] it signifies Gem of the Mountains. Some had proposed the name of Colorado, because the Colorado River is in that region; but Idaho being an Indian name, and its meaning being Gem of the Mountains, as so much mineral is found there, it may be very appropriate."<sup>1</sup>

When promoters of that new territory discovered that Idaho was not an Indian word, the name was changed to Colorado just before passage. On February 28, 1861, President James Buchanan signed the act that created the Territory of Colorado. The name of Idaho was then used in a variety of ways in this de-

## IDAHO TERRITORY

veloping region. In June of 1860 a steamer was launched on the Columbia bearing the name of *Idaho*. Later that same month the town of Idaho, thirty-five miles west of Denver, received its name; it later became Idaho Springs, Colorado. In October 1861 Nettie Idaho Jackson was born in Blackhawk, Colorado. On December 20, 1861, Idaho County, of Washington Territory, was created as the third county in what is now Idaho (Nez Perce County was the second). Finally, in 1863 the Territory of Idaho was created with the legendary meaning of its name, "Gem of the Mountains," perpetuated.

The first governor of Idaho Territory was William H. Wallace, a lawyer from Steilacoom, Washington. Born in Troy, Ohio, in 1811, Wallace had moved with his family to Indiana when he was six. When his older brother became governor of Indiana in 1837, the younger Wallace moved to Iowa, where he served as speaker of the House and later as a member of the Council. He became a colonel in the Iowa militia and a General Land Office official before moving to the new territory of Washington in 1853. He continued his legislative career, becoming president of the Washington Council in 1855-56. When his friend Abraham Lincoln became president, Wallace was appointed governor of Washington Territory, but before he could take office he was elected delegate to Congress and declined the governorship. Fully aware of the settlements in eastern Washington and of their need for a government closer than Olympia, he used his considerable influence in Washington to secure the passage of the Idaho Act establishing the territory.

Wallace assumed office in Lewiston on July 10, 1863, and organized the government of the new territory that summer. He designated Lewiston as the temporary capital; actually, Lewiston was the only accessible "city" in the territory. Idaho City, though much larger, was a new mining town which could be reached only by saddle and pack animals, and was without a wagon road or a post office. Boise City had not been founded by the time the Organic Act was passed. Lewiston at least had stage and freighting lines connecting with steamboats at Wallula for Portland.

But there was a technical problem, even with Lewiston. In a strictly legal sense Lewiston was not in the territory. In 1855 a treaty between the United States and the Nez Perce Indians had confirmed their reservation, and both Florence and Lewiston were within the reservation. Neither of those places could thus be included within the territorial boundaries of Idaho until the treaty was revised. Treaty negotiations reduced the reservation on June 9, 1863, an action that most of those concerned accepted. Because some dissented, there were now two groups of Nez Perce-those under Chief Timothy and Lawyer, his associate, who had agreed to relinquish Lewiston and the mining lands, and the remainder whose lands were removed from the reservation and who did not consider themselves bound by the treaty. Because of U.S. Senate delays and blunderings in ratifying the new treaty, Lewiston and Florence did not officially become part of Idaho until April 20, 1867. In the meantime, however, the treaty had been signed, the nontreaty Indians did not make a disturbance, and everyone acted as though Lewiston and the mining lands were part of the territory.<sup>2</sup>

Another problem arose. Since Congress had created the territory in the closing hours of the final day of its session, no appropriations had been made for Idaho except those Wallace had been instrumental in securing for the Indians. Wallace came to believe that, because of his congressional and legislative experience as delegate from Washington Territory, he could obtain the needed appropriations more easily than a newcomer, and so he agreed to submit his name as territorial delegate to Congress. Another consideration may have been his loyalty to Abraham Lincoln and the Union and his feeling that his influence might be helpful in keeping the territory loyal during the divisive war. At any rate, he resigned as governor, won Idaho's first election, and left Lewiston for the national capital on December 6. At the first legislative session in Idaho held a day later, the governor's address was given by William B. Daniels, the territorial secretary. Secretary Daniels, who had lived in Yamhill County, Oregon, served as acting governor until Wallace's replacement, Caleb Lyon, arrived in August 1864. As acting governor during the first legislative session, which lasted from December 7, 1863, to February 4, 1864, Daniels supervised the installation of the first territorial supreme court, consisting of Sidney Edgerton, chief justice, who was assigned to the wild area east of the Rockies; Samuel C. Parks, who was first assigned to the Boise District; and Aleck C. Smith, assigned to the Lewiston District.

The legislature failed to act on a measure to select a permanent capital, but they agreed unanimously that Idaho Territory should be divided. The Virginia City delegates from east of the Continental Divide had to go down the Columbia to Portland, take ship to San Francisco, go east to Salt Lake City, and then head north to Virginia City on their return. That was enough to persuade Congress to create Montana Territory on May 26, 1864. Justice Edgerton was appointed Montana's first governor. In the same act Congress returned most of Wyoming to Dakota Territory. Idaho was left with something close to its final boundaries. With North Idaho effectively separated from the south by the Salmon River Mountains projecting between Washington and Montana, a geographic division between north and south would be a constant challenge to governing the territory, not to mention the eventual state.

In the meantime, the first trial in an Idaho court, in January 1864, was presided over by Justice Parks in Lewiston. Lloyd Magruder, a prominent packer and trader in northern Idaho, purchased a cargo of miners' supplies in Lewiston and loaded his pack train of sixty or seventy mules to go to Virginia City, still in Idaho Territory, about three hundred miles away. Hill Beachy, who kept the principal hotel in Lewiston, was a good friend of Magruder. The night before Magruder was to depart,

Creative Commons Attribution-NonCommercial-ShareAlike / http://www.hathitrust.org/access\_use#cc-by-nc-sa

Generated on 2013-11-19 17:39 GMT / http://hdl.handle.net/2027/mdp.39015032840459

Beachy had a dream that his friend would be attacked in the mountains and murdered and robbed. He was telling his wife about the dream the next morning when Magruder arrived to say good-bye. Without saying anything about the dream, Beachy loaned Magruder a fine gun to take on the trip.

Shortly before Magruder reached Virginia City he was overtaken by a party of men who offered to help him into Virginia City in return for grub. They reached the destination and Magruder found a ready sale for his goods. In preparing to return to Lewiston, Magruder had his large train of pack mules and \$25,000 to \$30,000 in gold dust. Four of the men who had joined the party that rode into Virginia City had ingratiated themselves sufficiently that Magruder gladly employed them for the return trip. The four turned out to be G. C. Lowry, David Renton (alias Howard), and James Roumain (Romain), who were "road agents"—murderous robbers—and William Page, a mountaineer trapper and miner. Also employed were a Mr. Phillips, a Mr. Allen, and two young men from Missouri, names unknown, miners who were returning with \$2,000 in gold dust: a total of eight men besides Magruder.

About two-thirds of the way to Lewiston, Lowry, Howard, and Roumain put Page on guard duty, told him to keep his mouth shut under promise of death, and proceeded to murder Magruder, Phillips, Allen, and the two young men. Page later claimed he saw the whole thing. The murderers, wearing moccasins to make it appear that they were Indians, picked out the best mules to ride and drove the rest into the canyon and killed them. The dead men were tied up in their blankets and rolled over a cliff. The camp equipage was burned.

The men, disguised, rode on into Lewiston at night. One had ridden Magruder's fine saddle mule with his elegant saddle. They left their animals with a rancher and took the stage for Walla Walla under fictitious names, then another stage to Wallula, where they boarded a steamer bound for Portland, and then took an ocean steamer for San Francisco.

Hill Beachy was so firmly convinced that the men who had come into Lewiston in the night and left in disguise the next day had murdered Magruder that he swore out a complaint, obtained a warrant for their arrest, got himself appointed deputy sheriff, and got a requisition from Governor Wallace on the governors of Washington Territory, Oregon, and California for the men. Beachy's friends thought he was a little hasty, so he went to examine the mules and saddles the men had left with the rancher. Recognizing them as Magruder's and learning of other evidence that pointed to murder, Beachy and an associate followed the path of the four men to Walla Walla, Wallula, Portland, and San Francisco. Because the next ocean steamer would be two weeks away, Beachy took the stage overland from Portland to San Francisco. When he reached Yreka, the nearest telegraph office, he relayed a description of the men to the chief of police in San Francisco. Captain Lees, the chief, discovered that the men had deposited a large amount of gold dust at the United States Mint for coinage. He arrested them, and threw them in prison. When Beachy arrived, he recognized the men, charged them with murder, and was able to get a full story of what had happened from William Page, who had been with them in San Francisco. Lees, Beachy, and the latter's partner took the men back to Lewiston.

In Lewiston, where the party arrived December 7, 1863, the men in custody were recognized by the citizens, who were quick to get ropes for a hanging. Beachy explained that he had given his word to the governor of California and the San Francisco chief of police that the men would be given a fair trial, and he talked the residents out of the lynching. The trial began January 5, 1864. Found guilty of murder, the three men were hung on March 4. In due time, the gold dust deposited by the murderers in the San Francisco Mint was returned to Magruder's wife and children. The first Idaho legislature, still in session when the verdict was read, appropriated \$6,244 to reimburse Beachy for the expenses he had incurred. In the spring, when the snow in the mountains had melted, Beachy and others visited the location of the murder, found the bodies, and verified the story that Page had told at the trial.<sup>3</sup>

While the first legislature had generously agreed on a stipend for Beachy, it failed to agree on a permanent territorial capital. The twelve thousand persons in Virginia City wanted that location. The sixteen thousand persons in Boise Basin wanted Idaho City. And of course all the miners in the Clearwater and Salmon Mountains country wanted Lewiston. Unable to agree—perhaps hoping things would settle down and one location would emerge as the clear choice—the legislature adjourned with no decision.

Caleb Lyon, who was named to replace Governor Wallace, finally arrived in Lewiston in August 1864. Born, as he boasted, in Lyonsdale, in upstate New York, Lyon was educated in Montreal (he was a descendant of the Marquis de Montcalm) and graduated in civil engineering from Norwich University in Vermont when he was only eighteen. He joined the California Gold Rush in 1849, served as a secretary of the 1849 California constitutional convention, and returned to New York, where he served in the legislative assembly and state senate and was elected to Congress. Lyon served as governor of Idaho until June 1866.

When he reached Lewiston, Lyon found the territorial credit in shambles. Congress had not appropriated any money, and yet the territory continued to grow in population and wealth. Oneida County had been created in January 1864 and Ada County in December of the same year. Since the territory had not yet been surveyed and no land patents had been issued, there was no property to be taxed. The necessary revenue to run the government came from license taxes and a tax on "alien" miners at the rate of \$4 a month. The latter applied only to Chinese and was intended to discourage them from moving into the mines.

Before the end of 1864 Lyon became embroiled in a battle between Lewiston and the territorial legislature over the location of the capital. Ever since the organization of the territory, the number of miners in Pierce City, Elk City, Florence, and Lewiston had been declining. Of the more than 10,000 who had rushed there in the summer of 1862, scarcely 1,000 remained by the time of the first territorial census in September 1863. The Boise area had more than 16,000 inhabitants, East Bannack and Virginia City close to 12,000. Consequently, in an action fiercely opposed by Lewiston and North Idaho, the second legislature, meeting in Lewiston as the year before, voted on December 7, 1864, to remove the capital to Boise City, which had been founded in July of the previous year. Bitterly resented by north Idahoans, who felt isolated with no control, the action set off urgent agitation for the annexation of the Panhandle to Washington or to Montana. Not until the establishment of better roads and communication after statehood did this turmoil begin to diminish.

Meanwhile, Lyon, in trouble with Lewiston if he signed the bill and in trouble with the legislature if he refused, tried to placate everyone by giving speeches on his experiences in the Holy Land. Boise sought to mollify the northerners by asking Congress to set up a new interior Columbia Territory for Lewiston, Walla Walla, north Idaho, and Missoula. When Montana Territory objected to losing Missoula, the Boise leaders petitioned Congress to form a new Columbia Territory out of northern Idaho and eastern Washington. Congress did not respond to either request. Lewiston tried to delay the move to Boise by getting the local probate judge to declare the legislative session illegal. When the judge and his cohorts sought to serve an injunction on Lyon, he and two Boise legislators devised a plan for Lyon to skip out of the territory on the pretext that he was going duck hunting. On December 29, he hiked six miles to a ferry, where a carriage picked him up across the Snake and took him to Walla Walla. He did not return to the territory until the following November.

Lyon's departure, much resented by irate Lewistonians, left Idaho with no executive department. Three months after Lyon had left, a new territorial secretary, C. DeWitt Smith, arrived. When Smith reached Lewiston, he solicited military support and took the territorial seal and archives away from a vigilant armed guard provided by Lewiston's citizens. He arrived in Boise on April 14, 1865, the very night Abraham Lincoln was assassinated. He did not last long in Boise, however. At the end of a strenuous chess game in Rocky Bar, in August 1865, he suddenly expired from the effects of a "dismal and melancholy disease."<sup>4</sup> Idaho was again left with no government.

At the end of his term as Idaho's Congressional delegate, the territory's first governor, William Wallace, went to his good friend Abraham Lincoln and obtained an appointment to replace Lyon as governor. Wallace's closeness to Lincoln is indicated by the fact that Lincoln had invited him to be with him at Ford's Theater the night that John Wilkes Booth shot and killed the president, and he was a pallbearer at Lincoln's funeral. Lyon's friends managed to sidetrack Wallace's appointment, and, without the support of Lincoln, Wallace was now maneuvered out of the job. Lyon returned to Idaho as governor, and Wallace settled down at his old home at Steilacoom, on the Sound between Olympia and Tacoma, where he stayed until his death in 1879. Wallace was not as famous as his brother David, governor of Indiana, or as his nephew Lew, the Civil War general who authored Ben Hur, but he could take some satisfaction in the contributions he had made to Idaho Territory.

Caleb Lyon had given lectures and lived the leisurely life of a gentleman during the months he had been away from Idaho. Upon his return in November 1865, Boiseans felt ill at ease around him. He wore clean linen, took daily baths, wore dress suits, and once appeared at a society function in a swallow-tail coat. William J. McConnell reported that it was even hinted that he wore suspenders!<sup>5</sup> Lyon first sought to gain admission for

Idaho Territory as a state so he could run for United States Senator, but that effort failed. He negotiated a treaty with the Shoshoni, but the United States Senate failed to ratify it. He left Boise in April 1866, taking with him some \$46,000 in undisbursed Nez Perce Indian funds that he subsequently appropriated for personal purposes. He was an art lover, a scholar, and a poet, but most historians have regarded him as a failure as Idaho's second executive. The historian Hubert Howe Bancroft (or his employed assistant Frances Fuller Victor), writing only twenty years after Lyon's departure, said "he lent his signature to any and every bill of the most disloyal and vulgar-minded legislature that ever disgraced the legislative office, except the one that followed it.... His appointments were equally without regard to the welfare of society and the territory." Bancroft quoted a newspaper correspondent who called Lyon "a revolving light on the coast of scampdom."6

Was the gargantuan Idaho Territory, including as it did in 1863-64 the mining districts in western Montana, north Idaho, the Boise Basin, and Owyhee, really an effective government? Or was it simply a paper government over a group of recently organized, self-governing mining districts? How well were law and order maintained?

When government is feeble, when lawless elements run rampant and threaten many lives, citizens tend to band together for protection. Citizens' groups were formed in the Lewiston, Idaho City, Payette, Boise, Salmon, and Bannock-Virginia districts. The Lewiston Protective Association, organized in 1862–63, managed to exile some two hundred robbers and gamblers. Beaverhead vigilantes in a mining district in western Montana (then Idaho) executed "Clubfoot Land," "Red," "Spanish Frank," "Dutch John," and "Whiskey Bill." As they "cleansed the Augean Stables," they reportedly hanged twenty-four men in a few weeks during the early months of 1864.<sup>7</sup> A vigilante group was organized in Idaho City in 1865, and at least two persons, including the ex-sheriff of Ada County, David Updyke, were lynched. There was fierce debate among Idahoans. Were vigilantes "a gang of irresponsible outlaws attempting to make their individual hates and interests the governing power"? Or were they "preparing the way for law and order by executing known outlaws and warning others out of the country?"<sup>8</sup>

William J. McConnell, who reported the rise and fall of lawless elements in the Boise Basin, wrote that "the disturbers" were an insignificant minority but they gave the impression that they were really "the whole thing."

Their ability to impress a community with their numerical strength is usually equal, or superior, to that of the timber, or mountain wolf, one of which can start its calliope and in a few seconds convince the novice that the woods are alive with its kind. The ease and celerity with which the citizens of Boise and Payette valleys rid the country of bad men is proof of the analogy.<sup>9</sup>

Historians Beal and Wells have defended the vigilantes: "In taking this overt course, such citizens [protective societies] do not diminish the power and prestige of law and order. On the contrary, they prepare the way for that higher authority to manifest itself... Their record is praiseworthy. They did what was needed and then dissolved."<sup>10</sup> M. M. McPherson describes the organization of a vigilante committee in Salmon City in 1866. "As soon as this became known," he wrote, "there was an exodus out over the mountains. While there were several men killed at Leesburg, I think it was one of the most peaceful towns in all the mining country."<sup>11</sup>

In Payette Valley, William J. McConnell took the leadership in breaking up a gang led by David Updyke, Ada County's first sheriff. Like Henry Plummer in East Bannack, Updyke led a double life as sheriff and leader of a band of criminals. When a partial disclosure of his deeds came to light, he was forced to resign and later was hung.<sup>12</sup> "Within three months of its organization," McConnell wrote, "the [Vigilance] committee transformed the Payette Valley, with its hitherto unsavory reputation, into a community of peaceful homes, where life and property were as safe as in any of the older states or territories in the Union."<sup>13</sup>

The troublesome feature of territorial government was that the governor and secretary, the men with the money and control, were responsible only to the president of the United States and the Congress, not to the people in the territory. This presented a special problem in Idaho because for every year Idaho was a territory, except four, the president was a Republican, whereas the majority of the people in Idaho and a majority of the legislature were, in almost every year, Democrats. Oddly enough, when the nation had a Democratic president, Idaho voted Republican. Friction was inevitable. Few of the appointed governors got along with the legislature, and few in the legislature were willing to cooperate with the unwanted "carpetbag" governors.

A further complication was caused by the Civil War. While California, Oregon, and Washington Democrats tended to be pro-Union, a large number of southern immigrants in Idaho were Confederate sympathizers, so even the predominant Democratic Party was divided. When Edward D. Holbrook, a California Democrat, was elected delegate to replace William Wallace in 1864, he began a tradition that continued until 1882. In 1886 the election of Fred T. Dubois, a sometime Republican, ended the tradition that the political control of Idaho Territory, at least as far as its elected officials was concerned, was in the hands of Confederate refugees and their Democratic allies from California and Oregon.

Concurrent with these complicated political developments was the growth of a new mining industry in central and southern Idaho. High-yielding quartz mines were discovered in the early 1860s in the Boise Basin, South Boise, Owyhee, Camas Prairie, and elsewhere. Their working attracted miners, mill operators, suppliers, and bankers. If we add to their numbers those coming into the territory to farm and graze cattle, Idaho was accumulating population sufficient to qualify for eventual statehood.

### CHAPTER TEN: SOURCES

All the books on the history of the West and Northwest have sections on the creation of Idaho Territory, as do the books on Idaho history. The relevant pages are as follows: Bancroft, History of Washington, Idaho, and Montana, 442-80; Hailey, The History of Idaho, 45-48; McConnell, Early History of Idaho, 111-253; Donaldson, Idaho of Yesterday, 223-75, 368-401; Hawley, History of Idaho, 1:133-95; Brosnan, History of the State of Idaho, 179-99; Defenbach, Idaho: The Place and Its People, 1:367-402; Beal and Wells, History of Idaho, 1:325-58, 369-91; Peterson, Idaho: A Bicentennial History, 61-68; Goulder, Reminiscences, 243-99; and French, History of Idaho, 1:53-88. All of the histories of Idaho for young people have units or chapters that tell of the creation of Idaho Territory.

Specialized books on the political history of Idaho and the West that are especially helpful include: Earl S. Pomeroy, *The Territories* and the United States, 1861–1890 (Philadelphia: University of Pennsylvania Press, 1947; reissued, Seattle: University of Washington Press, 1969); Ronald H. Limbaugh, *Rocky Mountain Carpetbaggers:* Idaho's Territorial Governors, 1863–1890 (Moscow: University of Idaho Press, 1982); and Ronald H. Limbaugh, "Territorial Elites and Political Power Struggles in the Far West, 1865–1890," in David H. Stratton and George A. Frykman, *The Changing Pacific Northwest:* Interpreting Its Past (Pullman: Washington State University Press, 1988), 95–114.

The following periodical articles treat aspects of the creation of Idaho Territory: Herman J. Deutsch, "The Evolution of Territorial and State Boundaries in the Inland Empire of the Pacific Northwest," *Pacific Northwest Quarterly* 51 (July 1960):115-31; Eugene B. Chaf-

fee, "The Political Clash Between North and South Idaho Over the Capital," Pacific Northwest Quarterly 29 (July 1938):255-67; C. S. Kingston, "North Idaho Annexation Issue," Washington Historical Quarterly 21 (April-October 1930):133-37, 204-17, 281-93; Annie Laurie Bird, "Portrait of a Frontier Politician: William Henson Wallace's Boyhood Background," Idaho Yesterdays 1 (Spring 1957):19-23; Ronald H. Limbaugh, "The Case of the Three Musicians," Idaho Yesterdays 4 (Winter 1960-61):2-7; W. Turrentine Jackson, "Indian Affairs and Politics in Idaho Territory, 1863-1870," Pacific Historical Review 14 (September 1945):311-25; Merle Wells, "S. R. Howlett's War with the Idaho Legislature, 1866-1867," Idaho Yesterdays 20 (Spring 1976):20-27; Earl S. Pomeroy, "Running a Territory: They Had Their Troubles," Idaho Yesterdays 14 (Fall 1970):10-12; Merle Wells, "The Idaho-Montana Boundary," Idaho Yesterdays 12 (Winter 1968-69):6-9; [Merle Wells], "Territorial Governors of Idaho," Idaho Yesterdays 7 (Spring 1963):14-23, and "The Idaho Centennial: How Idaho Was Created in 1863," Idaho Yesterdays 7 (Spring 1963):44-58; Merle W. Wells, "The Creation of the Territory of Idaho," Pacific Northwest Quarterly 40 (April 1949):106-23; Merle W. Wells, "Territorial Government in the Inland Empire: The Movement to Create Columbia Territory, 1864-69," Pacific Northwest Quarterly 44 (April 1953):80-87; James L. Thane, Jr., A Governor's Wife on the Mining Frontier: The Letters of Mary Edgerton from Montana, 1863-1865 (Salt Lake City: University of Utah Library, 1976); Annie Laurie Bird, "Idaho's First Territorial Governor," Idaho Yesterdays 10 (Summer 1966):8-15; and Ruth and Mike Dakis, "Guilty or Not Guilty? Vigilantes on Trial," Idaho Yesterdays 12 (Winter 1968-69):2-5.

Explanations of the origin of the word Idaho include: Erl H. Ellis, That Word "Idaho," University of Denver Studies in Humanities, No. 2 (Denver: University of Denver Press, 1951); "Footnotes to History," Idaho Yesterdays 8 (Spring 1964):33-36. See also Idaho Yesterdays 2 (Spring 1958):26-28; John E. Rees, "Idaho—Its Meaning, Origin, and Application," Quarterly of the Oregon Historical Society 18 (June 1917):83-92 (repr. Portland: The Ivy Press, 1917); Merle W. Wells, Origins of the Name Idaho, Idaho Historical Series, No. 13 (Boise:

Idaho Historical Society, 1964); and Merrill D. Beal, "Epilogue: Idaho, Gem of the Mountains," in Richard W. Etulain and Bert W. Marley, *The Idaho Heritage* (Pocatello: Idaho State University Press, 1974):207-11.

Treatments of the county and state boundaries include: Clyde A. Bridger, "The Counties of Idaho," *Pacific Northwest Quarterly* 31 (April 1940):187-206; Benjamin E. Thomas, "Boundaries and Internal Problems of Idaho," *Geographical Review* 39 (January 1949):99-109; Benjamin E. Thomas, "Demarcation of the Boundaries of Idaho," *Pacific Northwest Quarterly* 40 (January 1949):24-34; Benjamin E. Thomas, "The Historical Geography of Idaho Counties," *Oregon Historical Quarterly* 50 (September 1949):186-208; and D. Brooks Green, "The Idaho-Wyoming Boundary: A Problem in Location," *Idaho Yesterdays* 23 (Spring 1979):10-14.

Helpful theses and dissertations include: M. L. Hulett, "History of the Movement for a Territorial Organization for Idaho, with Special Reference to the Evolution of Idaho's Present Boundary Lines" (M.A. thesis, University of Idaho, 1938); and Fred Woodward Blase, "The Political History of Idaho Territory" (M.A. thesis, University of California, 1926).

Creative Commons Attribution-NonCommercial-ShareAlike / http://www.hathitrust.org/access\_use#cc-by-nc-sa Generated on 2013-11-19 17:39 GMT / http://hdl.handle.net/2027/mdp.39015032840459

Digitized by Google



43.



44.

45.

43. The original courthouse of Shoshone County, the first county in what became Idaho, was built in 1862 in Pierce, a thriving gold-mining community. UIL 5-85-1A.

44. John Hailey, shown here in 1862, was an early Idaho freighter and packer and later delegate to Congress. ISHS 111-A.

45. William H. Wallace, first governor of Idaho Territory, 1863-64, was a close friend of Abraham Lincoln. CHARLES D. MEDERICKS, N.Y., PHOTOGRAPHER, UIL 3-49A.



46.



47.

46. Idaho's territorial capital, established in Lewiston in 1863, was moved shortly after to Boise. UIL 6-21-2.

47. William J. McConnell, later governor, was captain of a group of vigilantes in 1864. First published in his memoir, *Early History of Idaho* (1913). ISHS 74-190.1.

Digitized by Google

Original from UNIVERSITY OF MICHIGAN

230

### CHAPTER ELEVEN

## Quartz Mines, Stamp Mills, and Chinese Miners

LACER mining, the simplest and easiest way of obtaining gold, was the first stage in the development of mining in Idaho. But the territory had more lasting riches. By moving upstream as they "panned" for gold, prospectors discovered gold quartz and then followed the surface overburden toward the outcrop or vein from which the gold had come. Quartz mining, in turn, led to large-scale lead-silver-zinc operations that became the major mining thrust of Idaho when railroads and improved technology were introduced. Idaho was a leading mining territory for many years and later a leading mining state. During the early years, 1860 to 1869, twenty thousand or more miners took out about \$57 million in minerals, most of it in gold and silver. Approximately half came from placer mines and half from quartz deposits. From 1863 to 1869, the Boise Basin alone yielded 1.4 million ounces in gold.

The mining of gold-bearing quartz was more complicated than placer mining. Lode miners prospected for gold-bearing veins

231

Digitized by Google

cropping out on an exposed hill and then tunneled underground to reach the minerals. Ore-bearing rock was removed and hauled through access tunnels or shafts to the surface. Once on the surface, the gold-bearing quartz had to be crushed to a powder to free the gold. Next the gold had to be separated from the sand, as in placer mining. Blasting hard rock was slow and expensive, especially before the introduction of dynamite in 1868. Individuals or small groups of men could engage in placer mining, but lode mining required a larger operation—a company or partnership with more capital, labor, and equipment.

Early Idaho quartz miners used two processes of milling the ore. The simplest and most primitive utilized an arrastra, a crude rock-surfaced mill patterned after a type used in northern Mexico in the sixteenth century. Resembling a round bathtub, the arrastra could be assembled locally and operated at low cost. A three- or four-foot hole in the ground with a hard-surface bottom was lined with flat rocks. Two or four large drag stones were placed in it and balanced on one or two long cross poles that projected out from a central pivot. A horse, mule, or ox walked around the edge, dragging the stone over gold-bearing rock dumped into the "tub." Where possible, waterpower was used in place of the horse or mule.

The other device was a steam stamp mill, usually freighted from San Francisco, which pounded rock into powder in a huge mortar. The quartz was first shattered by sledge-hammers into fragments about the size of apples, then shoveled into feeders where heavy iron stamps mounted on vertical stems rose and fell with the turning of a horizontal shaft to which the stems were geared. The stamps, from 300 to 800 pounds in weight, struck sixty times a minute, making a tremendous racket as they beat the rock to a wet powder. The gold in the crushed rock was then caught, as in placer mining, with quicksilver or washed out through sluices and traps. The "soup" was conveyed to a fire retort, the quicksilver was left behind, and the gold was molded into bricks and bars that brought a gleam to all eyes. Frequently quartz could be mined fast enough to keep an arrastra going, but not fast enough to feed a stamp mill, and so the investment in stamp mills was often unproductive.

The placer excitement in Boise Basin in 1862-63 turned to quartz in the fall of 1863. There had been quartz discoveries near Placerville late in 1862, and at Idaho City, Rocky Bar, and Silver City in 1863. Indeed, George C. Robbins, a former mayor of Portland, having employed a large hand mortar pounding 200 pounds of rock daily, left the basin in September 1863 for San Francisco with 400 pounds of ore from a forty-foot shaft. Another arrastra yielded \$200 that year. Placer mining continued to dominate for a time, and lode mining did not really begin until the placer season had largely closed in June 1864. But the richness of the quartz discoveries had already led to the ordering of many stamp mills. A ten-stamp Pioneer mill arrived in Placerville on September 15, 1864, a Gambrinus mill arrived on October 16, and other mills were expected to be in operation in 1865. With ore from a 130-foot tunnel, the Pioneer mill turned out \$5,000 in its first week and a total of \$20,000 by the next spring.<sup>1</sup>

The spring of 1865, however, was something of a disappointment. The rush from Portland to Boise Basin had been deflected to gold fields in Kootenai (or Kootenay) in British Columbia and the Blackfoot Mountains in Montana. Then on May 18, Idaho City burned down—the first fire in a series of four. More than \$1 million in property was destroyed. As the town was rebuilt, placer mining continued; but quartz mining could not be resumed until 1867 when the repaired stamp mills were reinstalled. In the two weeks ending April 28, 1867, the Elk Horn produced \$9,105; it produced another \$8,200 in a run ending June 15 and still another \$12,000 in a cleanup of July 9, 1867. In the spring of 1867 William Lent and James Classen reopened the Pioneer operation on Gold Hill. They not only carried out many tests but also employed "the noted and experienced quartz miner" George Hearst, father of the newspaper magnate William Randolph Hearst and a prominent California lode miner. He took to Owyhee a 25-stamp Chickahoming mill, powered by an eighty-horsepower boiler. Twenty-eight men were employed in running a new tunnel and operating the mill. Still, Gold Hill had to wait for future development before it became the major lode mine in Boise Basin.

By 1868 some of the important Basin placers were being worked out and the quartz finds were not rich enough to continue profitable working. New discoveries in White Pine in northeastern Nevada in 1868 and Loon Creek in the Upper Salmon River country in 1869 drew off some of the Basin's miners.<sup>2</sup>

In several instances, Boise Basin miners attacked the problem of deep gravel by hydraulic mining, a technique invented in California in the early 1850s and later used in Nevada. Hydraulicking was a device for bringing water under high pressure and aiming it, through a hose, at the hill believed to be underlain by a gold-laden channel of an ancient river.<sup>3</sup> The water was run through wooden flumes to the top of a hill so that, in falling, the water would build up a great deal of pressure. Conducted through iron pipes, the water when it reached the bottom of the hill was shot through a cannon-like nozzle or "monitor" or "hydraulic giant" to wash away the mountainside. Once washed loose, the soil was run through long sluices that separated and caught the gold behind riffles. This mass-production system could be applied where there were extensive deposits of buried gravels near large streams, with hills that would give the water sufficient fall. In some areas this became an important source of gold. Although the technique required the purchase of patented nozzles, pipes, and other equipment, it enabled water to do the work of men. Beginning in 1867 a big ditch at Centerville delivered sufficient water to operate hydraulic giants, working a great amount of ground for high returns.

Boise Basin continued to be worked both as a placer and as a quartz camp, although on a lesser scale, throughout the early 1870s. But the experience with stamp mills suggested that their introduction had been premature. Nearly all operations were closed down in 1875 and not resumed until 1884 when the completion of the Oregon Short Line Railroad allowed for more efficient shipment of ore.

Far more success was registered in what was called South Boise—mines south and east of Boise Basin, not south of Boise City. Placers had been traced up Feather River to some promising quartz leads on Bear Creek in May 1863. A stampede of 1,500 Boise Basin miners to that location occurred later in the month. They found high-yield placers on Red Warrior Creek and promising ground on Bear Creek near the quartz outcrops. But the placers were not extensive enough to hold all the rushees, and the quartz prospects could not be developed for a season or two. After the excitement had subsided, about 100 miners remained to work the Red Warrior claims; the future of the South Boise mines was in quartz lodes, not in placers.<sup>4</sup>

Discovery of the Idaho ledge on May 7, 1863, started South Boise quartz mining. Four lodes were being explored by the middle of June. One of these was the Elmore, promoted by Henry Thomas Paige Comstock, who gave his name to the famous Comstock lode of Nevada. "Old Pancake," as he was called, believed the Elmore was as rich as the Comstock.

South Boise was, however, inaccessible. There was no regular express serving the area in the spring of 1863, and miners were fearful of the Bannock on the nearby Camas Prairie. A difficult eighty-mile mountain trail connected the Bear Creek area with West Bannack or Idaho City. There was no road over which heavy equipment might be transported to facilitate quartz development, but quartz discoveries continued to be made. Arrastras, which could be constructed from local materials, were built and were operating by late summer of 1863. Seven tons of Elmore ore averaged \$347 per ton, four tons from the Golden

Digitized by Google

Eagle yielded \$1,480, and the Spanish company on the Ophir was thought to have done even better. Nevertheless, owners were not yet able to distinguish outcrops of important producers from rich surface seams that at greater depth were valueless.

Swept away by the astonishing prospects and fabulous claims, miners, merchants, promoters, and freighters invested in stamp mills and other heavy machinery but had to await completion of a wagon road from Boise to Rocky Bar. Meanwhile, they continued to use arrastras. Between June and August 1864, the number of South Boise arrastras rose from ten to eighty. The ore milled in these arrastras ranged from \$75 to \$300 per ton. By the fall of 1864, waterwheels had been installed to propel the arrastras. Larger arrastras, with a circumference of thirty feet, were milling one to one and one-half tons per day. The Wiley Ophir Company in a ten days' run cleared \$3,000 from the tubs of two arrastras. Total 1864 South Boise quartz production was \$132,000, of which the Confederate Star yielded \$51,000 and the Elmore \$15,000.

Some engineers mourned that the inefficient arrastras lost all the silver and part of the gold, and Comstock tried to prove this by finding \$10 in a single pan of tailings that were deposited one hundred feet below his arrastra. By the end of 1864 owners were anticipating the arrival of expensive and more efficient stamp mills from Chicago and San Francisco. But their success with arrastras was deceiving. Prospecting was limited to surface operations; they had not sunk shafts or driven tunnels sufficiently to explore their veins for stamp-mill purposes. Outcrops of ore, where weathering and fracturing had softened the rock and freed the gold, were worked easily and cheaply; timbering and hoisting were not required. Rich seams, weathered outcrops, and narrow veins were suitable for arrastra milling but could not supply sufficient ore to keep stamp mills running steadily. Arrastras were small and ground slowly enough to thrive on unsorted ore unsuitable for stamp mills.

South Boise promoters devoted 1864 to organizing substantial companies to procure stamp mills. Seven incorporations were filed in Idaho City during the week ending February 27, 1864, their capitalizations ranging from \$40,000 to \$160,000. The Ada Elmore Corporation, the largest, was capitalized at \$800,000, and the Victor Company was organized in San Francisco to develop Red Warrior properties.<sup>5</sup>

Wilson Waddingham went to South Boise in 1864 and secured rich samples of ore. Assured of the value, he sent 1,500 pounds to San Francisco for a test and recovered \$800 per ton. The Comstock had assayed \$7,112 per ton, the Confederate Star \$5,589, and the Elmore \$7,434. As a result of these early workings, Waddingham, reasonably confident because the Civil War was winding down, headed for New York to obtain eastern capital. Another South Boise agent in 1864 was S. B. Farnham, who represented the New York and Idaho Gold and Silver Mining Company. Others were Lafayette Cartee and a Mr. Gates, who rushed a five-ton stamp mill to Rocky Bar in August. This first stamp mill in South Boise reached the mines just as Julius Newberg's South Boise wagon road was finished on September 5, 1864.

The road ended the period of the arrastra. Two new stamp mills arrived before the close of the 1864 season; six others were on their way or being built. The Idaho Company's twelve-stamp mill arrived in November, with a freight tariff of \$8,400. Rocky Bar now looked forward to rivaling Virginia City. South Boise miners left their arrastras to be destroyed by the elements during the terrible winter of 1864–65. Miners with small arrastras simply tried to sell their mines to the capitalists with stamp mills: Idaho mining law, by act of February 4, 1864, limited quartz-mining claims to two hundred feet along the vein, so mining companies had to secure holdings from many owners in order to keep their mills going.

For a time South Boise prospered. The Idaho Company's

twelve-stamp mill and Cartee and Gates's five-stamp mill ran continuously during the summer of 1865. The former produced \$800 to \$1,000 each day; the latter, a custom mill, found ready patrons for \$25 per ton. Waddingham's company, capitalized at \$600,000, was buying mines recklessly regardless of cost, and the Pittsburgh and Idaho Gold and Silver Mining Company likewise paid out sizable sums—acquiring the Idaho mine and mill for \$140,000.<sup>6</sup>

A cloud soon appeared on the horizon. Dr. S. B. Farnham, superintendent of the New York and Idaho company, who had erected a magnificent building to house his ten-stamp mill, started operating August 3, 1865. Within two months the work had come to a complete stop. The unpaid teamsters who had hauled freight for the company took Farnham prisoner; the rest of the crew, miners, carpenters, and engineers barricaded the mill, refusing to let anyone in until they received their back wages.<sup>7</sup>

By the fall of 1865 the mines had been worked sufficiently to reveal problems. There was inadequate water to run the steam engines, and miners were plagued by low-quality ore. In the spring of 1866, as the work progressed below the surface zone of gold concentration that resulted from erosion and decomposition of the exposed quartz, company leaders began to realize that they had estimated values on the basis of exaggerated surface indications. They learned that their prized stamp mills were not recovering gold from the sulphurets (gold combined with sulfur). The cost of transportation sometimes exceeded the cost of goods carried to the mines. An enormous amount of hand work was involved and labor was expensive: wages in South Boise were \$7 per day, in Owyhee \$6 per day, and in the Comstock in Nevada, only \$3.50.

But in the spring of 1866 the stamp milling approach seemed to be still succeeding. Wilson Waddingham's Confederate Star cleared \$7,200 from a thirteen-day mill run, at an average of \$82 per ton, and his ten-stamp mill produced \$60,000 between December 1865 and March 1866. Others reported good production. By the spring of 1866 South Boise had more stamp mills than any other Idaho district. This was the peak of quartz mining excitement, not only in South Boise but throughout the West. Consideration was being given to establishing a branch United States mint in Boise, in the expectation that South Boise would produce \$4.5 million in 1866.<sup>8</sup>

There were other problems. The mining stock exchange in New York City was not doing well in 1865–66. Farnham's 1865 disaster, Victor, collapsed in May 1866, and the milling debacle worsened during the ensuing summer. Farnham's New York and Idaho company let its mill go to pay off debts. Even Wilson Waddingham was attacked as a reckless operator for spending too much. Only two of the well-established companies operated during the summer of 1866.

Yet Waddingham's mills continued to run until the fall of 1867. Major James P. Spear's Pittsburgh company started to sink a deep shaft in the Elmore lode in 1866, but incompetent management caused it to be suspended. Twenty years later, in 1886, it reopened with better equipment and superior techniques.

Meanwhile, operations were going on in Owyhee, in a mountain region seventy miles south of Boise City. Those who left Boise to work in the region encountered a dreary plain of sand and alkali, often too barren even for sagebrush. A little steamer plied the Snake River from Bruneau, below Salmon Falls, to a point about one hundred miles downriver.

Owyhee began with placer gold, continued with quartz gold, and ended up as rich silver-mining country. Albert D. Richardson, a national travel writer who visited Owyhee Country in November 1865, declared that the "Owyhee Region...[has] the richest and most abundant lodes of gold and silver-bearing rock ever found in the United States." What he said was true. Their

Digitized by Google

richness did surpass anything else yet found in the nation. Unlike the quartz ledges in Boise Basin and South Boise, Owyhee had mines so rich in depth that some operated for a decade or more before they played out. In the earliest days of Silver City, the War Eagle mines had richer ores and a larger initial production than those previously worked, partly because mines at Owyhee were able to take advantage of Comstock recovery methods that were developed just in time for use in Owyhee.

The process used in silver recovery, called the Washoe pan process, was developed by Almarin B. Paul, a California fortyniner who had been a merchant, publisher, miner, and land agent. He went to Washoe (the Comstock) in 1859. Interested in gold-milling techniques, he signed contracts to supply twentyfour stamp mills in Virginia City early in 1860 and furnished the first quartz mill in operation in the district. But Paul knew little about milling silver ores. Most of the world's silver is found in association with such base metals as lead, zinc, and copper and can be separated from them only by smelting, but the silver ores east of the Sierra Nevada were in association principally with gold and could be treated much like California gold ores. This was fortunate, but the owners were also lucky that the Comstock ores were almost as rich in gold as in silver, and they could usefully transfer to Nevada the techniques they were familiar with in California.

What Almarin Paul did was to improve primitive Mexican practices of separating the silver by dumping quicksilver, salt, and copper sulphate into pans and using the sun to provide the heat to stimulate the interaction. Instead Paul used steam. He adopted heavy iron mullers that would grind as well as mix the pulverized rock. The iron filings that wore off the muller and pan by friction provided another essential ingredient. By 1862 Paul and his associates had evolved these mechanical and chemical constituents into the Washoe pan process. Used with elaborate settling devices and traps, it was the final step in the

Original from UNIVERSITY OF MICHIGAN

Generated on 2013-11-19 17:40 GMT / http://hdl.handle.net/2027/mdp.39015032840459

process of separating out the gold and silver. The material mined went through rock breakers, then through the stamp mill, and finally through the Washoe pans.<sup>10</sup>

Mark Twain's humorous remark about the attempt to get the proper combination of chemicals to release the silver was this: "The object with many inventors of 'processes' appeared to be to physic the silver out of the rock, or at least make it so sick that it would be obliged to loose its hold upon its matrix and come out and be caught by the quicksilver lying in wait for it in the bottom of the pans."<sup>11</sup> Mark Twain could make the Washoe pan process interesting, and other colorful and picturesque names came out of Idaho's mining experience.

Mention was made in Chapter Nine of the Michael Jordan party that found placer gold in the Owyhee Mountains in 1863. That July R. H. Wade of the Jordan party found a quartz lode in Whisky Gulch two or three miles farther up the stream from Happy Camp. A few weeks later, a group of prospectors following gold up to veins on War Eagle Mountain discovered the Oro Fino Ledge. Another lode discovery in October occurred on Jordan Creek just below Whisky Gulch on the other side of the mountain from the Oro Fino. This one they called Morning Star. These discoveries were not immediately appreciated by the miners interested in placers, but they began to draw speculators during the winter of 1863–64. E. T. Beatty, of Rocky Bar, visited Owyhee in November and returned with specimens of Morning Star rock that ran \$2,800 in gold and \$7,000 in silver to the ton. These assays far surpassed those of Comstock.

Boonville, a little up the river from Happy Camp, became the placer center and had thirteen houses by November. Now, with the Morning Star discovery, another mining town above Boonville was built called Ruby City, and another built a mile up the creek named Silver City. Boonville and Ruby City each had a population of around 250 by February 1864. The *Boise News* of February 20, 1864, said that Boonville, located on the creek



between high and rugged hills, had narrow, crooked, and muddy streets that "resembled the tracks or courses taken by a lot of angleworms, and might have been laid out by a blind cow."<sup>12</sup> There were perhaps a dozen frame and log buildings. Ruby City, about twenty miles from the Oregon border, consisted of buildings erected quickly on a wooded hillside sloping down to Jordan Creek, near the bottom of a deep canyon. Looming over the city were several mountains that were gashed with gorges, pointed with turrets, and covered with snow in the winter. The king of these peaks was War Eagle, which, Richardson correctly contended, contained "the richest and most wonderful deposit of quartz yet discovered in the United States, even eclipsing the famed Comstock Lode."<sup>13</sup>

Preparations for working the quartz lodes continued during the winter of 1863-64; fifty-six whipsaws supplied lumber to build the towns. By February 1864 the population of Owyhee had risen to about 1,000. J. Marion More, who had led the Oro Fino District in Pierce City and then had founded Idaho City, acquired an interest in both the Oro Fino and Morning Star properties and attracted wide publicity by exhibiting a 1<sup>1</sup>/<sub>4</sub>pound rock from which he had recovered nine ounces of gold and silver. He began to extract ore and process it by hand mortaring. New veins of ore were located on War Eagle Mountain, and owners eagerly ordered stamp mills to work the many veins that had been discovered. The Oro Fino shaft had gone down eighty feet, and in that distance the vein had widened from six inches on the surface to thirty inches at depth. D. H. Fogus, representing the company that owned it, started to run a tunnel and to build a mill.14

Also owning Owyhee property was the Oregon Steam Navigation Company, holder of the Columbia River steamboat monopoly that had hauled thousands of miners to Idaho after 1860. Among the officers of the company were Simeon G. Reed, who later owned the Bunker Hill and Sullivan Mine in North Idaho and who endowed Portland's Reed College, and John C. Ainsworth, who later sold Oregon Steam Navigation to railroad magnate Henry Villard. Ainsworth's waterpower mill, built on Sinker Creek three miles below the mine it was to serve, went into operation in July 1864 after men had built a road to the newly installed ten-stamp mill. This mill, which cost \$70,000, yielded \$90,000 in its first forty-five working days. The mill was converted to steam in October. The mill was designed only to recover gold; when the men noticed that the ore was largely silver, they adapted to the Washoe process which was suited to their ores.<sup>15</sup>

By the fall of 1864 A. P. Minear had established a custom mill with ten 450-pound stamps, and More and Fogus were engaged in serious development of the Oro Fino and Morning Star properties. The More and Fogus ten-stamp mill, the best one in the district, began to operate October 3 with ore that was rich enough to compensate for the \$100,000 in rock that had to be hoisted by hand from company shafts. On November 27 More arrived in Portland with \$60,000 in silver bricks. The owners expected to add twenty-four stamps the next summer. By December 1864 the Morning Star shaft was down 115 feet and the ore was becoming increasingly rich. The mill was converted to the Washoe process in order to complete recovery of silver, and it produced about \$1 million in its first year of operation.<sup>16</sup>

One of the weaknesses in the "every man for himself" approach was the failure to consolidate bordering properties on the same vein. Some three hundred ledges had been found on War Eagle Mountain, and several adjacent independent mines were worked at higher cost than would have been incurred had they been combined in a single operation. Since their development would require outside capital, several promoters went to New York to solicit funds and found some investors sufficiently interested that they advanced money to buy stamp mills. Several were rushed in during the summer and fall of 1865. Packing in

the machinery for the large mills required several mule trains, described as having "more of the appearance of a cavalcade of mountain howitzers than anything else."<sup>17</sup>

Meanwhile, More and Fogus drilled day and night and kept their mill running during the winter of 1864-65. Both men thought they had enough good ore to keep them busy, and each of their enterprises employed thirty to forty men. The mines on Jordan Creek were closer to Silver City than to Ruby City, so Silver City boomed.

Inevitably there were conflicts over the drift of the veins. On August 5, 1865, a new lode, called the Hays and Ray, was located. Eight 200-foot claims made up the Hays and Ray property; this vein suddenly became the most prominent of the War Eagle lodes. A prospector named Peck secretly found a "pocket" or "chimney" of very rich float-rock (rock eroded from a lode and carried away by water) about 1,000 feet south of the Hays and Ray shaft. He covered up the pocket, said nothing, and learned from the Hays and Ray discoverers that their boundaries included the spot he had located. He tried to purchase the property and left Owyhee when they wanted too much, thinking they would come down by the time he returned. While he was gone, D. C. Bryan and his small company of prospectors found the same spot, called it the Poorman, and began to take out ore of great richness-80 percent gold and silver, mainly silver. Bryan located seven 200-foot claims and recorded them.

Hays and Ray claimed the ground, of course, but the Poorman Company refused to move. Were there two veins, separate and parallel, or was this simply part of the Hays and Ray vein? Hays and Ray gave Peck, now returned, a share for tracing it from their opening. The Poorman people quickly took out what ore they could in the six days that elapsed before Hays and Ray could get an injunction restraining them. In those six days they removed about \$500,000 in gold and silver.<sup>18</sup>

Aware that they were almost certainly on the Hays and Ray



#### QUARTZ MINES

vein, the Poorman owners combined with the Oregon Steam Navigation Owyhee interests to get the financial backing they would need to defend their case. A collision occurred on September 24. Armed with shotguns and sixshooters, the Poorman defenders held back the Hays and Ray forces and built a fort, Fort Baker, of logs with portholes and other means of defense. Knowing the law was on their side, Hays and Ray interests did not attack. Instead, they combined with George C. Robbins and the New York and Owyhee Mill Company to get increased financial backing. As it turned out, the Poorman was simply part of the Hays and Ray claim. A compromise was soon reached, however, and the New York and Owyhee organization and the Oregon Steam Navigation Company came out with a share in the consolidation. The Poorman remained closed, however, until July 6, 1866.<sup>19</sup>

Meanwhile, new mills using the efficient Washoe process were placed in operation in the fall of 1865. By the spring of 1866 Owyhee had ten mills with 102 stamps; the district was second only to South Boise, where larger mills had been installed around Rocky Bar. During the year 1865–66 More and Fogus, in 426 days, had taken \$1.1 million from the Morning Star alone. Other mills were in profitable operation. By the end of the summer of 1866 eighty-two stamps were going and production was up to \$70,000 a week.<sup>20</sup>

By reputation Ruby City and Silver City were both sober, respectable mining communities. The men worked hard and had no time to party half the night. The stamp mills usually observed Sunday closing. J. A. Chittenden, the leading Owyhee assayer, was also Idaho territorial Superintendent of Public Instruction and kept the Silver City school going. Regular church services were held, and a Sunday School was maintained. Silver City sponsored lectures on temperance and Darwinism, had a circulating library, was entertained by dancing schools and a city band, and had access to theatrical productions and lectures that featured Lisle Lester, Carrie Chapman Catt, and Charlotte Crampton. Patrons saw Shakespeare's *Hamlet* and *Richard III*, and *Retribution*, *Cincinnati Tragedy*, and Boucicalt's *Colleen Bawn*. The Silver City Amateur Theatrical Association put on a play to raise money for the town water tanks, held benefits for blind John Oliver, and presented scenes from Shakespeare's *Winter's Tale*.<sup>21</sup>

Whatever the development of community life, less than a month after the Poorman resumed work, More and Fogus, who had been responsible for most of the production in Owyhee, failed financially. Their collapse, which occurred August 24, 1866, was due to their involvement in other mines; they were overextended. By over-expanding and at the same time neglecting to pay their workers and other creditors, they had become insolvent. More, who owed \$200,000, announced that he was giving everything he owned to his creditors. He was absolved of any knavery. The creditors, mainly workers, organized the Morning Star and Oro Fino Gold and Silver Mining Company on September 13, 1866, resumed work in April 1867, and for a while engaged in profitable production at a higher output than under More and Fogus. The Poorman, although in actual production less than six months after its discovery, brought in a return of more than \$1 million.

There were other problems in Owyhee. Fed up with mismanagements and incompetency, workers in several plants met at the Owyhee County Court House in Silver City on October 1, 1867, to organize a miners' union—the only such union in western mines since the one organized at Comstock in 1863. The surprised mine owners, after a four-day strike, granted the most important demands of the workers: first, that the workers be given contracts instead of being hired informally, and second, that wages be paid in bullion rather than in depreciated greenbacks. The union did not continue as an active force because of the "every man for himself" fever of the boom. But as the camp became more settled, a union was organized again in the spring

Creative Commons Attribution-NonCommercial-ShareAlike / http://www.hathitrust.org/access\_use#cc-by-nc-sa

Generated on 2013-11-19 17:40 GMT / http://hdl.handle.net/2027/mdp.39015032840459

Digitized by Google

of 1872 and succeeded in driving out a foreman who had subjected them to "lavish abuse." The Fairview Miners' Union, as it was called, continued as an active organization until the failure of the mines in 1875.<sup>22</sup>

Some cooperation existed among mine owners, at least for a time. Two veins newly uncovered in 1867, both only a short distance from the Oro Fino, were the Ida Elmore, owned by D. H. Fogus and his associates, and the Golden Chariot, owned by the Hill Beachy syndicate. Rather than risk the heavy expenses connected with a protracted litigation, the interests agreed to share the discoveries, even leaving a neutral ground between their two operations so they would not run into each other. Everything proceeded well until late in February 1868, when Golden Chariot violated the neutral ground and broke into the Ida Elmore workings. Both sides armed for conflict. On March 25, the Golden Chariot forces advanced to the Ida Elmore shaft in an offensive marked by heavy firing that threatened to shatter and break up the timbering in the mine. Fogus sent for reinforcements to gain the upper hand on the surface, and several persons responded to his call. The Owyhee War, as it was called, began. The sheriff shut down all the local saloons. Fighting continued underground, where each party claimed its shooting was to protect its property from intruders.

The governor in Boise (sometimes referred to as Bossy Sitty) at the time was David W. Ballard, a native of Indiana who had replaced Caleb Lyon in June 1866. Ballard had crossed the plains on the Oregon Trail when he was thirty and settled in Lebanon, Oregon, where he practiced medicine. A Republican who served during the time that the unpopular Radical Reconstruction of the South was taking place, Ballard was the target of secessionist sympathizers who tried to drive him from office. Indeed, troops were called from Fort Boise to protect the territorial executive officers from attack. Ballard was dismissed from office four times by President Andrew Johnson, but he had not yet been replaced. He went unpaid as a governor for an entire year, supporting himself by fees from his Boise medical practice.

When word reached the governor's office about the Owyhee War, the mild-mannered but determined Ballard dispatched Idaho's renowned deputy marshal and Indian fighter, Orlando Robbins, with a proclamation ordering both sides to desist and settle the dispute by law. In a record six-hour trip Robbins reached Silver City, consulted the sheriff, rounded up the leaders of the two companies, and read them the proclamation. By late that night a new agreement was reached, formal deeds were drawn, and the matter never went to court. An unfortunate anticlimax just five days later was a drunken celebratory brawl during which J. Marion More was killed. More's friends were about to lynch their Golden Chariot opponents when Governor Ballard arrived, addressed the citizens of Silver City, and summoned troops from Fort Boise. Marching to Owyhee with a brass cannon, 95 soldiers occupied Silver City for four days. The Owyhee War was over. Both companies spent virtually all their earnings on the war effort.

Owyhee production went up to more than \$200,000 a month after the war. In the summer of 1868 an improvement in technology was introduced—the use of dynamite. Shipments of gold and silver from Silver City totaled more than \$3 million by July 1868, and the next year the amount increased by another million. By 1869 three companies had grossed more than a million dollars each: More and Fogus, the Poorman, and the Ida Elmore. Two other large operations, the Ainsworth and the Golden Chariot, had done well over half a million each. Approximately \$4.9 million of bullion shipments had been made from Owyhee by the end of 1869.<sup>23</sup>

The easily mined surface bonanzas had kept the stamp mills going, but the lack of investment capital now retarded development of the mines and the construction of more efficient mills. Work on the high-grade War Eagle properties continued until failure of the Bank of California brought about a general mining collapse in 1875. Then in the 1880s, with improved technology and transportation, stepped-up operations on lower-grade ores brought the major Owyhee boom that lasted for about thirty years until the primary producer became depleted around 1912.

Boise Basin, South Boise, and Owyhee were not the only areas in which quartz mining activity in Idaho occurred in the 1860s. There was some initial prospecting and working of guartz at Deadwood, many miles north of Idaho City; in the Volcano district on the Camas Prairie far south of Rocky Bar; in the Little Smoky district east of Rocky Bar; in the Banner District north and east of Pioneerville; in the Atlanta District on the middle fork of the Boise River east of Idaho City; at Warrens, which became a major lode mining district; along the Wood River in the Hailey Gold Belt; at Leesburg just west of Salmon on tributaries of the Salmon River in northeastern Idaho; and at Loon Creek, far to the north of the Stanley Basin and east and north of the Boise Basin operations, to which there was a significant rush in 1869. Unquestionably, Idaho earned its reputation as a mining territory in the 1860s and drew thousands of adventurers to its mountain-fast treasures.

The continued working of the Montana mines also had an impact on eastern Idaho. The rush to the diggings created serious food shortages. The closest supply of food was in the Mormon settlements in Cache Valley, Weber Valley, Davis County, and the Salt Lake Valley. Joseph and Charles Woodmansee drove four hundred miles to Salt Lake City for winter supplies. By way of Bannack Pass, they went down the Snake River Plain, up the Port Neuf River Valley (Port Neuf later modified into one word), down the Malad Valley, and on to Salt Lake City. Others followed them to East Bannack on the return trip. As the 1863 discoveries at Alder Gulch (Virginia City), seventy miles east of Bannack, brought in additional thousands of people, a new wagon road was constructed by way of Monida and Beaver Canyon into the Snake River Plain—a road that went over two hundred miles within what is now Idaho. This road served as the lifeline of food and supplies for the Montana mines, and for the shipping of gold dust to Salt Lake City and on to San Francisco until the Utah and Northern Railway crossed into Montana in 1880.

A regular traffic developed, with dozens of wagons on the road. A ferry established at Eagle Rock (later Idaho Falls) by Harry Richards and William A. Hickman was taken over in 1863 by a Mr. O'Neil, S. M. Hall, and G. F. Simpson and was granted a charter by the Idaho territorial legislature in January 1864. A similar charter was issued to Joseph Meek and John P. Gibson for a ferry on the Blackfoot River. Ben Holladay received a contract for tri-weekly mail deliveries from Salt Lake City to Virginia City by way of Cache Valley, Fort Hall, Eagle Rock, and Beaver Canyon. On January 22, 1864, the legislature incorporated all of this area, from the borders of Owyhee County east to the peaks of the Rocky Mountains, and from the Utah line north to Montana and beyond, as Oneida County.

Perhaps the most fascinating story of this "Idaho gold road," as it was called, was the use of caravans of camels, particularly on the north Idaho supply route between Washington and Montana. In 1855 Jefferson Davis, Secretary of War, sent a committee to the Near East to buy camels to be used in supplying military outposts in the American West. Over a two-year period seventy-seven Arabian camels-dromedaries-were purchased. Davis was informed that they could travel seventy miles a day and carry half a ton of supplies. Three camels could carry on their backs as much as six mules could pull in a wagon and cover the ground nearly twice as fast. The animals were good swimmers and could climb ascents impracticable to the horse. But there were difficulties. Nearly every horse and mule they met bolted in terror at the sight and smell of the beasts. Moreover, unlike the horses and mules to whom riders and drivers were accustomed, camels had a highly effective means of retaliating when they were not treated with care and respect. If a

Digitized by Google

muleteer should abuse a camel, as he might his mule, the camel would turn around and spit in his face a huge, foul-smelling wad of cud. The animal's moaning and groaning, voluminous sneezes, haughty and disdainful expression, and bad odor caused freighters to hate them to the point of obsession.<sup>24</sup>

Camels were used for a few years as pack animals in the mining districts of New Mexico, Colorado, Nevada, Idaho, Montana, and along the Cariboo Trail in British Columbia. The formation of the camel's foot, however, caused it to suffer when it worked constantly in rocky, mountainous country.

The story of an added hazard in the case of one of the Idaho caravans was told by Colonel Hugh McQuaid, a Midwesterner who went to Montana in 1864:

In 1866, the camels were taken to Montana. They were in [the] charge of an irascible Frenchman, who brought in a large quantity of miners' supplies from the south. Rocky roads ruined their feet, and when they reached the end of the journey it was necessary for the owner to give them a long period of rest in order that their bruised hoofs might heal. They were herded in the neighborhood of Blackfoot [at the base of Blackfoot Mountain just west of Helena, Montana] which was then a lively mining camp.

While there, Tom McNear, late arrival from Iowa, started out in search of game, as fresh meat was scarce. He had heard great stories of moose in the woods, and his hopes were high that he might bring down one of these rather rare animals. He had never seen a moose, of course, nor had he seen a camel for that matter. He had not proceeded far when he saw through the trees and undergrowth the head of one of the camels. The beast was lying down, and only its head was visible. "It's a moose," he thought, and slipped carefully along until he could get a good shot. He let the animal have it between the eyes, and the camel fell dead.

The Frenchman had been dozing under the trees, and his lamentations over the loss of his camel were loud and emphatic. McNear thought he had run across a crazy man, and as the other camels came into view, he yelled at the frantic Frenchman: "Keep still, you darned fool, and I'll get the rest of the herd." Not until the Frenchman calmed down did McNear get the idea into his head that he had made a blunder. He finally settled for \$300. McNear did not hear the last of his moose hunt for many a day, and it cost him many another dollar for drinks to quiet the joshers. The Frenchman lost no time in taking his humpedback animals out of the country.<sup>25</sup>

As the surface and easily worked quartz operations in Idaho Territory were played out in the late 1860s, many of the disappointing claims were sold to incoming Chinese. The Chinese began to work many of the low-grade and abandoned mines in the Clearwater and Salmon Mountain areas, and more and more of them drifted into Boise Basin, South Boise, and Owyhee. By 1870 there were 4,274 Chinese in Idaho, nearly all of whom listed themselves as miners. In fact, they constituted more than one-third of all the people in the territory and 60 percent of all the miners.

Chinese first began to move into Idaho, principally from California, Nevada, and British Columbia, when the early placer mines began to play out. After considerable opposition, the claim holders at Oro Fino, in September 1864, adopted a resolution to invite the Chinese into the camp. As other mining camps became less productive and laborers left to follow other diggings, they followed Oro Fino's example and invited Chinese labor. Within the next three years Chinese appeared in every mining district of northern Idaho, with as many as two thousand in the region. In the middle sixties the Chinese moved southward into the mining districts of central Idaho, reaching the Owyhee District in the spring of 1865. On June 23, 1866, the Owyhee Avalanche reported "Almost every abandoned claim or gulch in which the color of gold can be found has its gang of

Chinamen at work." More than 500 Chinese were said to have been working Jordan Creek.<sup>26</sup>

Chinese were moving into Boise Basin at the same time, buying up the "old, good-for-nothing claims" in the region. By 1869 there were perhaps two thousand Chinese in the Basin, accounting for almost half the population there. By 1870 they held most of the creek and gulch claims of the Basin. That year they also moved into the Warrens District, which had more than a thousand Chinese by 1871. According to a government report, the Chinese "monopolized the gravel workings, going over the mining grounds a second and a third time."<sup>27</sup> Rossiter W. Raymond reported in 1872 that two-thirds of all the claims being worked in Idaho that year were in the hands of the Chinese.<sup>28</sup> The following year he reported that for every paying claim worked by white men in Idaho, there were probably five or six that were returning a profit to the Chinese.<sup>29</sup>

With their exotic appearance, customs, sing-song chant, and language, the Chinese were very different from Idaho's diverse rabble of miners. In Silver City, where they numbered 700 in 1874, they were generally regarded as reliable and were respected by most of the townspeople. They had a Masonic temple, two joss houses (houses of adoration), four stores, three restaurants, two laundries, five gambling establishments, and many warehouses.<sup>30</sup>

Most of Idaho's Chinese belonged to a company, or tong, that assisted them in finding work, looked after them if arrested, cared for them if ill, and gave them a Chinese burial (transported their bones to China). By and large, they were industrious, patient, and loyal. They reworked the tailings left by quartz reduction mills, repanned gold placers which white men had abandoned, and, in Silver City at least, packed water from mountain springs for deposit in wooden barrels kept at each home and business establishment. As in medieval China, they

Digitized by Google

shouldered a yoke from which two five-gallon cans swung, and delivered one load of ten gallons to each patron daily, with an extra turn on Monday, the community washday. For this service the laborer was rewarded \$.50 per week.<sup>31</sup> Some Silver City elite employed Chinese servants at \$40 per month; other Chinese contracted to cut wood for residents and business establishments. Still others operated laundries.

If we count the Indians as one brotherhood, the Chinese were the second group to add to the cultural diversity of the territory as well as contribute toward its economic productivity. With their long black braids that swung under wide coolie hats, their baggy blue pantaloons that flopped as they trotted to and from their work, they were distinctive. So were their parades, the darling of which was the great dragon—a writhing, brightly colored monster that, amid a fusillade of firecrackers and the beating of gongs and the clashing of cymbals, twisted and undulated while "his" head turned from side to side hissing and breathing smoke.<sup>32</sup>

Whereas a white worker wanted from five to seven dollars a day, Chinese workmen were willing to earn from one to two dollars a day. They lived frugally, shared a hut in "Chinese row" with eight or ten companions, ate meagerly, and carefully hoarded their money to return to China. Subjected to ridicule and prejudice, often robbed and beaten, they did not fare well in American courts. "He doesn't have a Chinaman's chance" became an American expression. But like Idaho's miners, merchants, and farmers, they doggedly endured.

### CHAPTER ELEVEN: SOURCES

Nearly all the sources listed for Chapter Nine have been used for this chapter as well. That includes the Idaho, Northwest, and Western histories, the listed mining histories, and many of the dissertations and periodical articles.

For this chapter I have relied very heavily on Wells, Gold Camps


Digitized by Google

### QUARTZ MINES

and Silver Cities, and Beal and Wells, History of Idaho, 1:359-68. For the South Boise section I have made heavy use of Robert L. Romig, "Stamp Mills in Trouble: Quartz Miners Learned the Hard Way on the South Boise Ledges," Pacific Northwest Quarterly 44 (October 1953):166-76. Other sources include: Paul, Mining Frontiers of the Far West; H. Leigh Gittins, Idaho's Gold Road (Moscow: University Press of Idaho, 1976); Arthur A. Hart, Basin of Gold: Life in the Boise Basin, 1862-1890 (Boise: Lithocraft, 1986); Rossiter W. Raymond, Mineral Resources of the States and Territories West of the Rocky Mountains (Washington, D.C.: Government Printing Office, 1869); Betty Derig, "A History of Silver City, Idaho" (M.A. thesis, Montana State University, 1951); W. W. Staley, Gold in Idaho (Moscow, Idaho, 1946); Elliott West, "Five Idaho Mining Towns: A Computer Profile," Pacific Northwest Quarterly 73 (July 1982):108-20 (the five towns were Centerville, Idaho City, Pioneer, Placerville, and Silver City); Greever, Bonanza West, 257-73; and "Frisky Times in Silver City," in Hanley and Lucia, Owyhee Trails: The West's Forgotten Corner, 198-231.

References on camels in the West are found in Lewis B. Lesley, ed., Uncle Sam's Camels ... (El Paso, Texas: Rio Grande Press 1929, 1970); Robert Froman, "The Red Ghost," American Heritage 12 (April 1961):34-37, 94-98; William Lewis, "The Camel Pack Trains in the Mining Camps of the West," Washington Historical Quarterly 19 (October 1928):271-84; Thomas L. Connelly, "The American Camel Experiment: A Reappraisal," Southwestern Historical Quarterly 69 (April 1966):442-62; and an article in the Deseret Weekly (Salt Lake City), October 1, 1898, p. 496.

On the Chinese in Idaho in the 1860s and 1870s, I have used: Fern C. Trull, "History of the Chinese in Idaho" (M.A. thesis, University of Oregon, 1946); Betty Derig, "The Chinese of Silver City," *Idaho Yesterdays* 2 (Winter 1958–59):2–5; Randall E. Rohe, "After the Gold Rush: Chinese Mining in the Far West, 1850–1890," *Montana The Magazine of Western History* 32 (Autumn 1982):2–19; Betty Derig, "Celestials in the Diggings," *Idaho Yesterdays* 16 (Fall 1972):2–23; Gunther Barth, *Bitter Strength* (Cambridge: Harvard University Press, 1964); and Li Hua Yu, "The Chinese in Idaho" (Ph.D. dissertation, Bowling Green University, 1991).



48.

48. Chinese immigrants to Idaho in the 1860s surround themselves with carvings, paintings, and furniture from their distant homeland. ISHS 72-28.15.

Digitized by Google



49.

49. When the early gold mines played out, Chinese miners turned to gardening, peddling, cooking meals, and washing clothes. One-fourth of the population of Idaho in 1870 were Chinese. ISHS 3796.

Digitized by Google

Digitized by Google

## CHAPTER TWELVE

# Early Latter-day Saint Settlers in Idaho: Mormon Farm Villages

HE major force in the early history of Idaho Territory was mining, and the earliest isolated settlers made their living in part by supplying miners. But another influence became important and remains significant to this date—irrigated agriculture, commenced by Mormons and other farmers who entered the territory in the 1860s.

The first permanent non-Indian settler in what is now Idaho was Colonel William Craig, a Virginian fur trapper who established a home near Spalding's mission at Lapwai in 1846. He was respected by the Nez Perce (his wife was a Nez Perce) and assisted Oregon white leaders in negotiating treaties with the Nez Perce in the 1850s. For this he was given the title of lieutenant colonel. He was the first Indian agent at Lapwai and was buried there in 1869. His son-in-law, Albert H. Robie, in August 1864 in Boise established a large new sawmill that provided doors, molding, and other lumber for Boise's commercial structures and residences. Robie later expanded into central

Digitized by Google

Oregon, where he operated a large ranch with Alexander Rossi-also his partner in the mill.

A second early settler and close friend of Colonel Craig was "Doctor" Robert Newell, a trapper with the Smith-Jackson-Sublette party of the Rocky Mountain Fur Company, who spent twenty years in Idaho. In 1840 he led the small party that drove the first wagons over the Oregon Trail from Fort Hall along the Snake River Plain to Marcus Whitman's mission at Waiilatpu. Newell joined the rush of gold seekers who went to Pierce City and Oro Fino in 1861–62, served for a period as an Indian agent at Lapwai, helped with treaties with the Nez Perce, and died in 1869 in Lewiston.

After the establishment of the Lapwai Mission in the late 1830s, as we have seen, the first group settlement in what is now Idaho was by Latter-day Saints at Limhi. But the first permanent Latter-day Saint settlers founded Franklin in April 1860. They had already planted and harvested crops by the time of the initial discovery of gold at Pierce City. We have postponed a discussion of this first permanent Idaho settlement because the Franklin settlers thought they were in Utah. (Franklin is only one mile north of the Utah border.) They and their eventual neighbors continued to act on this assumption until an official survey was accepted in 1872.

The Organic Act of Utah Territory (1850) specified the Fortysecond Parallel as the northern border of Utah, but no one in the 1850s and 1860s knew its precise location. Until the official survey settled the matter in 1872, the people of Cache Valley paid taxes in Utah, and the Cache County Court created school districts and voting precincts and appropriated money for roads in northern Cache Valley communities. Residents voted in Utah elections and elected a representative who served in the Utah Legislature. The citizens of Oneida County, Idaho, created in 1864, suspected at least as early as 1866 that the Franklin and northern Cache Valley communities might be in their county, but they held no Idaho elections there and did not succeed in

collecting taxes. In 1870 federal census enumerators headquartered in Salt Lake City took a census of Franklin, Oxford, and other northern Cache Valley villages, assuming they were in Utah. At the same time, census enumerators from Boise took the census on the assumption that these communities might be part of Idaho.

Although Franklin was Idaho's first permanent settlement, its status was not officially ratified because of the boundary confusion until several years after the town was founded. Not until June 3, 1872, did Cache County, Utah, turn over its assessment records for Idaho towns to Oneida County. The same was true of Bear Lake communities, which were considered part of Richland County, Utah, until Idaho created Bear Lake County in 1875. After the survey was accepted in 1872 Charles C. Rich, founder of the Bear Lake communities, sat in the Legislative Council of Utah, while his son Joseph C. Rich, living nearby, sat in the Idaho Legislature in Boise. The Mormon settlers apparently preferred to have their civil structure follow the familiar Utah pattern. Idaho officials, preoccupied with mining districts in the Clearwater, Salmon Mountain, Boise Basin, and Owyhee regions, may not have cared whether the Mormons were part of "their" territory.

The area was settled partly as a result of the federal military presence in Utah. After the army established Camp Floyd south of Salt Lake City in the summer of 1858, people felt freer to move into areas where Indians were occasionally present. In the spring of 1859, under the guidance of Brigham Young and Peter Maughan (the Cache Valley presiding Mormon bishop), incoming groups planted colonies in Wellsville, Mendon, Logan, and Summit Creek (Smithfield). In the fall they settled Providence. Maughan was ecstatic about Cache Valley, which was about forty miles long and twelve miles wide, and advertised its facilities for irrigation and grazing in June 1859 through the Salt Lake newspaper, the *Deseret News.*<sup>1</sup>

Among those who were influenced by this and other news

Digitized by Google

about Cache Valley were five men from Weber Valley who went to reconnoiter the region north of existing settlements. Others followed. During the second week of April 1860 several homeseekers went to the confluence of Worm Creek and Cub River (originally called the Muddy), 110 miles from Salt Lake City. One group of thirteen families under the leadership of Thomas S. Smart, a brickmaker from Staffordshire and Normandy who had previously settled in Provo, Utah, arrived April 14; a second group followed on April 15. Still another group arrived on May 1. By the end of 1860 there were approximately sixty-one families, comprising more than one hundred persons. Most of them were young married couples from other Utah settlements-Payson, Provo, Slaterville, Kaysville, and Bountiful. All were Latter-day Saints. Presiding Bishop Maughan appointed three of them, Thomas S. Smart, Samuel R. Parkinson, and James Sanderson, to take charge of affairs until a formal organization, a "ward," was effected. There were Indians in the vicinity and their chief, Kittemere, welcomed the colonists to the land, water, and timber. The Mormons gave him presents of beef and grain.

The families placed their wagon boxes on the ground as temporary dwellings, grouped together as a means of protection from troublesome hostiles, and the undercarriages on the wagons were used to haul logs from the nearby canyon. Meals were cooked on campfires. The men immediately began to lay out a fort-style village, sixty by ninety rods, wherein log cabins were built with doors opening to the inside of the enclosure. The fort was ready for occupancy in August. Corrals for stock were outside the fort with hay ricks beyond the corrals. An important early task was building a pit-sawmill for preparing lumber. Within a year it was replaced by a water-powered sawmill. During the first summer five children were born in the wagon boxes.

On April 19 the settlers met to allot land. There was some discussion of whether unmarried men should be allowed to take part in the drawing, but with only three dissenting votes the group approved their inclusion. Ten-acre lots away from the campsite had been surveyed and numbered, using a rope for measuring distances, and direction determined by sighting on the North Star. The names of the persons were then placed in a hat with a drawing number. Number one had first choice on his lot, number two second choice, and so on. As it turned out, the first two numbers were drawn by single men. They chose their lots close together near the center of the plot. In the summer the men built a bowery as a place to hold church and village meetings. This was an enclosure of brush and boughs that could shelter an audience of 200 persons.

Although it snowed as late as May 12, the men had their land cleared, plowed, and planted to oats, barley, and wheat by the first of June. Next they planted their gardens. Finally, they made ditches to irrigate their land. Except for Spalding's irrigation in the Clearwater Mission in 1838, this was the first irrigation system in Idaho. First, water was conveyed from Spring Creek into the fort for their domestic use. They next dug a ditch from High Creek down to the south field where their crops were planted. Other ditches were made from Oxkiller and South canyons. Landowners worked on the ditches servicing their properties, and the ditches were finished about the middle of July. The next ditch was the city ditch that, enlarged many times, still furnishes water for the city of Franklin.

Most of their food during this first summer came from the Salt Lake Valley, where members of the colony returned from time to time to work on the Church Public Works (temple, theater, roads). For their work they obtained credits to pay for the withdrawals of foodstuffs and supplies from the church's general tithing office.

In early June Brigham Young made a visit to the village; gave it the name Franklin, after Franklin D. Richards, an apostle; and renamed the Muddy the Cub River, because it flowed into 263

the Bear. Young appointed Preston Thomas, a convert from Mississippi and proven pioneer, as bishop. Thomas, who was unpaid, was the principal connection between the central church in Salt Lake City and the settlers in Franklin. He introduced and directed spiritual and temporal programs, collected tithes and contributions, gave counsel, relayed doctrinal pronouncements and policy decisions, solicited volunteers for special missions, and, to use Brigham Young's expression, "notified everyone of his duties." Thomas supervised public works in Franklin; directed the community's common enterprises, including the provision of welfare assistance for the sick, needy, and visiting Indians; settled disputes and conflicts; and conducted Sunday and weekday meetings, funeral services, and marriages.

Thomas also managed the Franklin Tithing Office (the village's general store), which was the central coordinating agency in the village. A similar agency functioned in Mormon villages in Utah and was established in each LDS settlement founded in Idaho in the years that followed. The tithing office was the agency through which tithings of produce, livestock, and other items were received and expended. Above all, it was useful in Franklin in providing flour, beef cattle, grain sorghum, bullets, and other items to visiting Indians. The resulting friendship no doubt helped to prevent contemplated raids on the isolated and vulnerable settlement.<sup>2</sup>

By the fall of 1860, the Franklin settlers had completed their log cabins and dug a well inside the fort. Samuel Parkinson had opened a store, and Alfred Alder and Shem Purnell had started a blacksmith shop. Other early enterprises were a gristmill and creamery. Hannah Comish started a school in her own cabin; she had twenty students. The next spring a one-room combination schoolhouse-meetinghouse, located inside the fort, was completed. Like the log cabin homes, this structure had a sod roof, straw floor, benches made of slab lumber, and a fireplace; it also had the only window glass in the colony. The building was also Franklin's entertainment center, where readings, lectures, plays, dances, and special dinners were held during the almost four years the settlers lived in the fort.

The first season's harvest consisted of potatoes, onions, and forty-eight bushels of wheat. Although the harvest of 1861 was still small, the settlers felt assured that the land would support them. But with good reason the settlers were apprehensive of Indian depredations. Although Cache Valley was "swarming with Indians," no overwhelming dangers seemed to confront the white settlers—at least at the beginning.<sup>3</sup> Long before the whites came along as fur traders, overland emigrants, and settlers, the Indians had visited this green valley, well watered by many tributaries flowing down from the Bear River Range on the east into the Bear River. There they found an abundance of fish, game, berries, and roots for themselves and their horses.

The Indians of the Cache area were Northern or Northwestern Shoshoni, one of at least five major groups of Shoshoni.<sup>4</sup> The Northwestern bands had camps on Bannock Creek, just south of Fort Hall; near Kelton, Utah, at the northern tip of Great Salt Lake; near the confluence of Bear River with Great Salt Lake; along Logan River above its confluence with Little Bear River; and along Battle Creek, as it flows into the Bear River.

Although Mormons entered into treaty arrangements with various Indian bands and were generous in their gifts to Indians who passed through their villages, Indians became increasingly unhappy with the Mormon tendency to fill up the land with farms and livestock. On the one hand, the Mormons accepted Brigham Young's assertion that it was cheaper to feed Indians than to fight them; on the other hand, they believed they had a right to settle the land, grow crops, and make a living. They became impatient with the constant thievery and aggressive killing. Also, the Mormons suffered when thoughtless emigrant groups killed Indians quite wantonly, and the Indians, insisting on revenge, took it out on the Mormons. One band of Shoshoni established a winter camp near Ogden, Utah, and began to steal cattle and cut fences for firewood. When a Mormon leader, David Moore (who had been at Limhi), protested, Chief Little Soldier replied: "The grass the cows eat and the wood from which the fences are built belong to the Indians."<sup>5</sup>

Although Brigham Young, as Utah's Superintendent of Indian Affairs, and his successors tried valiantly to obtain government support for the Shoshoni, there was little response compared with what the government had done or was doing for other Indian nations. Frequent incidents threatened both whites and natives. In July 1860 an Indian was captured for stealing horses and shot while attempting to escape. The Indians retaliated by shooting John Reed, father of the first child born in Franklin. The settlers had to guard their stock constantly but nevertheless lost many horses and cattle. Raids, kidnappings, and "audacious outrages" provoked the Cache Valley settlers, and pitched battles occurred between local militiamen and angry Indians.

In 1862 President Abraham Lincoln, to insure protection for the overland mail, telegraph, and emigrants (and to keep an eye on the Mormons who, government officials felt, might threaten to secede), called seven hundred California Volunteers to establish Camp Douglas in the hills overlooking Salt Lake City. They were under the command of Colonel Patrick E. Connor, a veteran of the war of 1846 and a California forty-niner. Connor and the Volunteers were disappointed that, instead of being ordered to the front in Virginia, where honor and glory might be won, they had been consigned to a desert area where they might "freeze to death around sage brush fires" while they chased "nondescript bands of Indians away from the mail stations."<sup>6</sup> As historian Brigham Madsen writes: "The stage was set for confrontation between a group of westerners who looked upon all Indians as nuisances at best and the Shoshoni who had aban-

doned any pretense at peace and were attacking settlers and their herds, and emigrants and miners, with uninhibited determination to stop white encroachment and to secure food and supplies for their families."<sup>7</sup>

During the early winter of 1862–63 a group of miners from the Grasshopper Creek diggings at Bannack, Montana, was attacked by Shoshoni-Bannock, and one of them was killed. A surviving miner asked federal officers for help. Chief Justice John F. Kinney of Utah Territory (a non-Mormon presidential appointee) issued a warrant for the arrest of Chiefs Bear Hunter, Sandpitch, and Sagwitch, along with a request that Colonel Connor support the United States marshal in serving the warrant. Having heard that a large band of Northwestern Shoshoni under the three chiefs was camped in a ravine near the Bear River about twelve miles north of Franklin, the flinty Irishman was glad to oblige and marched his men from their base at Camp Douglas by night so as not to frighten away the Indians. They took fifteen supply wagons and two howitzers. The Indians, as it turned out, had no intention of leaving. Four hundred warriors were prepared to defend their camp. The weather was sub-zero. Connor's troops crossed the ice-choked Bear River on the early morning of January 29, 1863. The colonel did not ask for and was not offered any assistance from the Cache Valley Mormons, who were prepared to flee in the event of an Indian victory.

The ensuing battle, variously called the Battle of Bear River and the Bear River Massacre, resulted in more casualties than did any other Indian disaster in American history. Whereas the notorious Wounded Knee massacre of December 29, 1890, resulted in 146 Oglala Sioux deaths and that at Sand Creek in 130 Cheyenne deaths, the one at Bear River may have cost as many as 368 Indian lives. The battle was important because it brought about a significant change in Indian-white relations.

The Indians fought ferociously, and the battle was deadly. At



the beginning the Indians were very confident, and most of the white casualties occurred as the infantry descended from the mountain toward Bear Hunter's redoubt. When Connor's men determined that a frontal assault would probably fail, they began a flanking movement to attack the Indians from either side and from the rear. Near the end of the four-hour battle, when the Indians realized they were not going to win, they began a wholesale attempt to escape. Following Connor's instruction that they take no prisoners, the troops rushed in and began a methodical slaughter. While the Volunteers counted 22 of their own dead, 49 wounded, and 79 disabled by frostbite, the colonel reported 224 Indian deaths (a Mormon observer reported 368) including almost 90 women and children. Some 160 women and children were saved, and a few Indian boys and men escaped via Bear River. The troops destroyed 70 tepees, captured 175 horses, and confiscated 1,000 bushels of grain. Although modern historians now consider the killing of the men, youths, women, and children at the end of the battle as unforgivable, the destruction of this band of Shoshoni was regarded at the time as proper punishment for a group that had terrorized emigrants and citizens of northern Utah and southern Idaho for more than twenty years. Colonel Connor was advanced to the office of brigadier general, and the troops were commended for their "heroic conduct and brilliant victory."8

Franklin residents became involved after the battle when they took teams and sleighs and helped remove the wounded soldiers and Indians and the Indian women and children. Many on both sides had frozen feet. Those in need of care were taken to Franklin, and some of the orphaned Indian children were adopted by Cache Valley families. Sagwitch, who Connor had reported was among those killed, was instead seriously wounded. He was nursed back to health and later became a baptized Mormon.

Two sequels affected Idaho history. First, surviving Indians

(perhaps 1,500 Northwest Shoshoni were not at the massacre site) sought revenge and booty to replace their losses. The Mormon settlers in Cache Valley suffered heavy losses in cattle and horses, despite their continual handouts of beef, grain, and vegetables. A near disaster occurred at Franklin in September 1863 when a settler shot a drunken Indian who was trying to ride his horse over a white woman. The Shoshoni seized a hostage, demanded that the man who had fired the shot be turned over to them, and resisted all pleas by the Mormon bishop to settle the affair peaceably. The prompt arrival of 300 militiamen from other Cache Valley villages prevented bloodshed and led to a conference with Chief Washakie of the Eastern Shoshoni, who was able to end the affair amicably.

Second, James Duane Doty, the government-appointed superintendent of Indian affairs of Utah Territory, negotiated treaties with the various groups of Shoshoni in July 1863. A treaty was signed with Chief Washakie and the Eastern Shoshoni at Fort Bridger on July 2 and with the chiefs of the Northwestern Shoshoni on July 30 at Box Elder (Brigham City). The signing chiefs solemnly promised an end to plunder and killing, and the government was given permission to construct telegraph lines, overland stage routes, stage stations, and railroads through Indian territory. When the government failed to carry out its promises to provide help to the tribes, the indignant Indians continued to bother local farmers by stealing livestock, grain, and clothing. The Indians were less daring in their raids, however, because Colonel Connor had established a post at Soda Springs. In 1867 the Fort Hall Indian Reservation was established and most of the Cache Valley Indians eventually went there to live.<sup>9</sup>

The Mormons continued their policy of helping the Indians through their Tithing Office. The 1864 "Indian Account" of the Cache Valley Tithing Office shows the following disbursements to Indians:

Digitized by Google

Date	Item Disbursed	Value
Apr. 15	104 lbs. flour to Sagwich	\$ 6.25
Apr. 19	216 lbs. flour to Weber Jack	12.96
May 2	50 lbs. flour to Indian George	3.00
July 23	500 lbs. flour to Indian Bannacks	30.00
July 5	102 lbs. flour to Indian Charles	6.12
July 31	760 lbs. flour to Indian Washakie	45.60
Aug. 16	300 lbs. flour to Indian Madagin	18.00
Sept. 8	One beef ox per P. Maughan to Washakie	70.00
Oct. 7	One beef ox per T. Tarbet to Washakie	35.00
Oct. 7	One beef steer per T. E. Ricks to Washakie	e 35.00
Oct. 7	116 lbs. beef to Sagwich	6.95
Nov. 24	5 bu. wheat (\$10.00); 5 bu. corn (\$7.50)	17.50
	to Sagwich	
Nov. 24	10 bu. potatoes (\$10.00); 10 bu. carrots	15.00
	(\$5.00) to Sagwich	
Nov. 24	1 bu. corn (\$1.50); 5 bu. potatoes	6.50
	(\$5.00) to Sagwich	
Nov. 24	5 bu carrots to Sagwich	2.50

Source: "Logan General Tithing Office Account Book, 1864–65," 12–13. This record is in the LDS Church Library-Archives, Salt Lake City.

Obviously, Cache Valley contributions toward the welfare of the Indians were not insubstantial. The accounts also contain such notations as "Fixin' gun for Indian George" and "Bullets for Indian Alma."

Whatever the justification for the "battle" or "massacre," the consequence of that encounter and the signing of the Treaty of Box Elder signalled to the settlers in what had become Idaho Territory in July 1863 that there was now less risk in settling new and choice localities. That is precisely what happened. Franklin became "mother" of many settlements in southeastern Idaho.

Digitized by Google

Reasons for the spread of settlement are not hard to determine. Mormons had a high birth rate, the supply of easily irrigated land was scarce, additional convert-immigrants were coming each summer from England and Scandinavia, and many families were looking for better land to farm. In 1860 Cache Valley had 2,605 people; by 1870 it had 8,299. A. J. Simmonds has estimated that Cache Valley's population had increased about 50 percent between 1861 and 1864, the very years when Indian resistance precluded the establishment of new settlements. As he suggests: "The genocide at Bear River must have seemed a heaven-sent opportunity to break out of the strait jacket into which Shoshoni resistance had placed valley residents."<sup>10</sup>

Brigham Young had asked Colonel James H. Martineau, the Cache County Surveyor, to explore Bear Lake Valley in 1862, and after the Treaty of Box Elder, Young moved quickly. At a meeting held Sunday evening, August 23, 1863, in Logan, "to take into consideration the immediate possession of Bear Lake Valley," Brigham asked for fifty men from Cache Valley to go over to Bear Lake Valley, about a day's horseback ride to the east, to build up a fort before winter. Several hundred Saints would be sent the next year under the direction of Apostle Charles C. Rich to establish settlements north, south, and west of the lake. The president did not want a "single soul" to say anything about the enterprise—"otherwise it will be telegraphed to old Abe Lincoln by some of these officers, and then it will be made a reservation of immediately to prevent us from getting it." "Is the Bear Lake Valley in Utah Territory?" asked one person. "I don't know," responded the president, "neither do I care." He then asked the Cache Valley leaders to make a road to Bear Lake so he could visit the new settlements the next year. "Lay low, watch for 'black ducks,' " he concluded, meaning presumably federal military personnel. "We calculate to be kings of these mountains. Now let us go ahead and occupy them."11

Among those assigned to make the journey to Bear Lake were

settlers from Providence, Logan, and Franklin. One of them wrote, on the day of leaving, "Our desire is to build the cities of Zion and by the help of the Lord we hope to accomplish it."<sup>12</sup>

While in Logan, Young picked sites for settlement and negotiated a treaty with Washakie of the Shoshoni and Tagi of the Bannock that allowed Mormon settlement north of Bear Lake. The south end of the lake was a traditional gathering place for the Shoshoni where, among other activities, they engaged in trade with the Utes, which may explain why American fur trappers held two great fur-trade rendezvous there in 1827 and 1828.

General Rich (he had been a Mormon general during the Utah War) led the advance group of settlers across the mountains for Bear Lake Valley on September 18, taking nine wagons. They were eight days in traveling the forty-six miles since it was necessary to cut a road through the timber and construct dugways along steep hillsides until they reached what they later called Paris Creek. (The town was laid out by Surveyor Frederick Perris, but someone misspelled his name when they applied for a post office, and so it became Paris.) The advance company, reinforced by others who arrived in October, built twenty cabins of aspen logs to house the settlers who would remain for the winter. The structures had dirt floors and roofs. Wild hay was cut from the meadows and stored to feed the animals during the winter, which proved to be mild. Between twenty and thirty families spent their first winter at Paris.

The settlers were not without entertainment. Among other things, the drama *William Tell* was presented. Because music was necessary, two men made the winter trip to Franklin to replace some broken violin strings. The men carried back forty pounds of mail to Paris, each with twenty pounds on his back. They were the first in a regular weekly mail service carried by tithing labor, residents donating one day in ten as "public labor."

When the snows melted in the spring 700 additional settlers arrived, and nine more settlements were established: Laketown, Garden City, St. Charles, Ovid, Fish Haven, Bloomington, Bennington, Liberty, and Montpelier. Most of these settlers were from Cache, Davis, and Utah counties. They built homes, erected fences, plowed land, and planted crops.

Brigham Young and other church officials went to Bear Lake Valley in May 1864 to inspect the settlements. As the party left Franklin there were 153 persons, 86 riding in vehicles and the remainder mounted on horses. They had difficulty climbing the mountains separating Franklin from Bear Lake Valley, found themselves struggling through deep mud as they reached the Bear Lake side, and finally arrived at Paris at three o'clock in the morning. At the time Paris consisted of thirty-four log huts with dirt roofs. The Bear Lakers gave the president and company an early breakfast of lake trout fried in butter, after which they understandably took a nap.

The next day the party visited the various settlements in the valley. On Sunday, they held a meeting in front of Apostle Charles C. Rich's cabin in Paris. Young named one settlement, seven miles south of Paris, St. Charles after Apostle Rich. Rich asked Young to name the creek as well. Young replied: "You may call it big water, tall water, large water, big creek, pleasant water, or rich water." With no attempt at poetry or euphony, it was called Paris Creek. Asked about a new-found settlement ten miles northeast of Paris, he said he wished to name it Montpelier, after the capital of his native state of Vermont.

Young was full of advice:

Make your fences strong and high at once, for to commence a fence with three poles will teach your cows and other stock to be breachy [fence jumpers]. They learn to jump a three-pole fence, you add another pole and they learn to jump that, and thus they are trained to leap fences which would otherwise be sufficient to turn them.<sup>13</sup> Little children should not be sent out from the settlement to herd cattle or sheep, he admonished, but kept at home or (if old enough) entered in school.

Following the meeting, the pioneers formed St. Charles, dividing the farmland between them by lot, and surveyed the townsite into ten-acre blocks. Twenty-five families built cabins on their village lots in 1864. In 1865 they erected a log meetinghouse-schoolhouse and in 1866 added a flour mill. Also in the spring of 1864, north of St. Charles, the town of Liberty was founded where twenty families built cabins, planted crops, and set out an orchard. In the northern end of the valley Montpelier was also established in 1864, and water was brought from Montpelier Creek to irrigate the farms.

For at least two years early frosts damaged a large part of the Bear Lake crops, so many settlers were forced to journey across the mountains to Cache Valley to acquire foodstuffs. Some colonizers ground up their frost-bitten wheat or oats in coffee grinders and sifted out the coarser particles with sieves. In 1865 Francis Pomeroy built a flour mill at the mouth of a nearby canyon, and in 1866 a sawmill was built in Paris Canyon.

The experiences of each of the nine towns founded in 1864 were similar: the colonists laid out townsites, built log cabins, irrigated the land, and tilled the soil. The early years were hard —a plague of grasshoppers damaged the crops in 1867—but the settlers persevered and gradually turned to livestock production.<sup>14</sup>

In 1865 a few settlers violated Rich's instructions about not settling the south end of the lake and began to build fences and make farms. The Shoshoni destroyed their crops and sent the settlers scurrying back to the relative security of St. Charles. This confrontation caused other pullbacks in northern Cache Valley and northern Bear Lake Valley. Not until 1867 were the towns in northern Cache Valley and Bear Lake Valley permanently reoccupied.

In addition to the new colonies in Bear Lake Valley in July 1864, Cache Valley leader Ezra T. Benson, a church apostle, sent an exploring company of seven men under the leadership of Marriner W. Merrill of Richmond to locate sites in northwest Cache. The towns and farm plots were laid out by surveyor Martineau in September.

The first settlers arrived that fall in Stockton and Oxford, in what was called Round Valley, at the far north end of Cache Valley just south of Swan Lake—about twenty miles north of Franklin. Oxford was named, not for the university or city in England, but for a settler's animal that became mired in the little creek. Stockton was named for the herds of Cache Valley cattle that were grazing in Round Valley in 1864. Other settlers arrived in the spring of 1865, most of them settling in Oxford. They built log houses in fort style. When the Indians threatened in the spring of 1866 the settlers removed to the "mother settlement" of Franklin, but in the spring of 1867 they returned to their lots in Oxford. They raised fruit and berries as well as garden-stuffs and grain.

Additional towns established in 1865 by Franklin and other Cache Valley settlers were Rushville, Weston, and Malad. Rushville was on the headwaters of Deep Creek, four miles south of Oxford; its name came from the bushes in the Oxford Slough. The settlement expanded and after an 1869 survey was named Clifton—the name deriving from a high cleft of rock west of the settlement.

Weston, so named because it was on the west side of the valley and was the maiden name of Peter Maughan's wife, Mary Ann Weston Maughan, was settled in April 1865. Lars Frederickson described in his diary the process of settlement, a story quite typical of all the 1863-65 settlements:

They all dug a hole in the ground and put a roof on (called a dugout); this was the kind of houses they lived in, with an open fire place and chimney for heating and cooking. They had no stoves in those days...

They planted some crops mostly wheat this year. Each man had a little strip of land on the creek bottom separated with a ditch. I still remember the names of some of those ditches. There was the Beeswax ditch, the Sheepskin ditch, the Gopher ditch and others.<sup>15</sup>

After planting the crops—later destroyed by crickets—the settlers began the construction of a dam to bring the water onto the farmlands. Frederickson described the dam-building as follows:

Men started to put in willows, dig sods, and carry them onto the dam. They had to carry all the dirt because they had no other way. They made a rack with two poles and wove it in with small willows so it would hold dirt, load that up, then a man to each end to carry the load over on the dam and unload, then repeat. That was the only kind of wheel scrapers they had. The creek was full of Beavers, so as soon as the Beavers understood that there was going to be a dam built, they would work at night. They would cut willows into three or four foot lengths, sometimes longer, weave these together in the water where the dam was to be, and plaster the whole thing up with mud; the beavers run the night shift, so they were a great help to the first settlers, so in about four weeks they had the water out and getting their grain irrigated and growing fine.<sup>16</sup>

In the summer of 1866, as the crops were growing, the Indians posed a threat, so the settlers left their homes and lands and returned to Richmond. Early in the fall, the men returned to the Weston fields but took refuge again in Richmond after their harvesting was done.

In the spring of 1867 the settlers returned again to Weston, bringing others with them. James Mack completed a gristmill on Weston Creek. Two years later the settlers built log houses to

Generated on 2013-11-19 17:40 GMT / http://hdl.handle.net/2027/mdp.39015032840459

replace the dugouts that had housed them for four years. These log houses had large, open fireplaces and chimneys at one end for cooking and heating. The furniture was, of course, all homemade.

Five miles north of Weston and five miles south of Clifton was Dayton, settled in 1867 by Joseph Chadwick and others of Franklin. The settlement was on the road that led to the Montana mines, and Chadwick opened a store in his home to sell supplies to freighters. By 1882 twenty families were living in Dayton.

When the residents of Franklin moved out of their fort onto their city lots in 1864, they lacked meadowlands for raising hay and pasturing their livestock. Some miles north and west were the Worm Creek bottoms—the flat lands between Worm Creek and the Bear River. This land was covered with wild grasses and had plenty of water. It was tempting to others as well, and herds were driven in from many locations, so the Franklin residents built herd cabins to protect their squatter claims. At first remaining there only in the summers, they later decided to stay. Other settlers joined them. The place was called Worm Creek until 1881, when it was renamed Preston.

At the same time that northern Cache Valley and Bear Lake Valley were being colonized, Mormon families also moved to settle Malad Valley. At this point, one must recognize that Idaho has two Malad River valleys: the tributary of the Snake in central Idaho, with the famed Malad Gorge, and the tributary of the Bear River in southeastern Idaho, with which we are now concerned. Both rivers apparently received their names from French fur trappers who became sick after imbibing the water or after eating the beaver they found in the water.

The Malad Valley in southeastern Idaho was frequented by trappers, mountain men, and explorers in the 1820s and 1830s. Overlanders passed through, particularly those headed for California. John C. Fremont explored the region in 1843, as did Captain Howard Stansbury in 1849. As we have seen, members of the Salmon River Mission went through Malad Valley on their way to Limhi in 1855. It was along the route of miners and freighters going to and from western Montana in the 1860s.

Mormons used Malad Valley as a herd ground for several years in the early 1850s. In 1855, a colony of fifteen families led by Ezra Barnard located on the east side of the Malad River, built an adobe fort enclosing about an acre of ground in which they dug cellars and erected log houses, and attempted farming. The crops were destroyed by grasshoppers. The little settlement was abandoned in 1858, at the same time as the Salmon River Mission, because of the aggressions of the Shoshoni.

The first man to settle permanently in Malad Valley was A. W. Vanderwood, in 1863. He kept the mail station at Mt. Springs on the east side of the Malad River. The next spring Henry Peck and Judson Stoddard established a livestock ranch opposite the present site of Portage. In the same year Peck and three of his sons settled there to fulfill a contract to cut and sell wheat grass and meadow hay to Ben Holladay's stage line. Peck established his cabin at what he called Deep Creek, the present site of Malad City. He found Chief Pocatello and his band camped there but built his log cabin that fall. About a dozen settlers followed Peck and settled on the present townsite, and the families of Peck and Stoddard went there to live in the spring of 1865. About four hundred horses and many cattle were kept in Peck's large corral.

In the summer of 1865 ten additional families moved to Malad from northern Utah, starting a tradition of settling Welsh converts in the Malad Valley. The names commonly found in Malad Valley throughout its history are mostly Welsh: Williams, Jones, Hughes, Davis, Evans, Waldron, James, Tovey, Thomas, Lewis, Daniels, Parry. As in many Mormon villages, the founders of Malad City patterned their settlement after Salt Lake City, with ten-acre plots, eight lots to the plot.

In 1866 there was an influx of Reorganized Latter Day

Saints—members of a church organized in 1860 with Joseph Smith III, son of the founding prophet of the Church of Jesus Christ of Latter-day Saints, as its leader. The RLDS Church, headquartered at the time in Plano, Illinois, and now in Independence, Missouri, sent missionaries to the Utah church in 1866, and some of those converted went to Malad to settle. Malad thus began as a pluralistic society, with some non-Mormon ranchers, Welsh Latter-day Saints, "Josephite" Latter Day Saints (as the RLDS were called), assorted national groups (Danish, English, Irish, Scottish, German), and some Native Americans (Shoshoni, Bannock, and Northern Paiute).

From Malad City new settlers moved to other areas in the valley. In the spring of 1865 a dozen families moved to Cherry Creek, on Willow Springs, four miles south of Malad. The same year another group went to Woodruff, twelve miles south of Malad but still two and one-half miles north of the present Utah-Idaho line. In 1868 another group settled in Samaria, nine miles southwest of Malad. Most of these also were Welsh Latter-day Saints. St. John, three and one-half miles north of Malad City, was settled in 1869.

As we have seen, the Idaho territorial legislature passed the act creating Oneida County on January 22, 1864. Soda Springs, the post of Colonel Connor, was designated as the county seat. In 1866, when Connor's troops left Soda Springs, the county seat was moved to Malad, where both Mormon farmers and non-Mormon stockmen had settled. In contrast with Franklin and the northern Cache Valley and Bear Lake Valley communities, settlers in the Malad Valley always acknowledged they were in Idaho, not in Utah.

These, of course, were only the first of a steady influx of Mormons into Idaho Territory that eventually spread throughout the Upper Snake River Valley, over to Goose Creek and Cassia Creek, and later into most agricultural regions of southern Idaho. Idaho, as they learned for certain in 1872, was their home, and they sought to make the best of it.

## CHAPTER TWELVE: SOURCES

Basic references for this chapter are: Beal, History of Southeastern Idaho; Marie Danielson, History of the Development of Southeastern Idaho (Preston, Idaho: Daughters of Utah Pioneers, 1930); Joel E. Ricks and Everett L. Cooley, eds., The History of a Valley: Cache Valley, Utah-Idaho (Logan, Utah: Cache Valley Centennial Commission, 1956); Hunter, Brigham Young the Colonizer; Leslie L. Sudweeks, "Early Agricultural Settlements in Southern Idaho," Pacific Northwest Quarterly 28 (April 1937):137-50; A. J. Simmonds, "Southeast Idaho as a Pioneer Mormon Safety Valve," Idaho Yesterdays 23 (Winter 1980):20-30; Lawrence G. Coates, "Mormons and Social Change Among the Shoshoni, 1853-1900," Idaho Yesterdays 15 (Winter 1972):2-11; and Leonard J. Arrington, "The Mormon Tithing House: A Frontier Business Institution," Business History Review 28 (March 1954):24-58.

The LDS settlement in Franklin is treated in James Ira Young, "The History and Development of Franklin, Idaho, During the Period 1860–1900" (M.A. thesis, Brigham Young University, 1949); Marlow and Zelma Kunz Woodward, A Brief History of Franklin: First Permanent Settlement in the State of Idaho (Franklin: Idaho Pioneer Association, 1960); M. D. Beal, "Cache Valley Pioneers: The Founding of Franklin in 1860," Idaho Yesterdays 4 (Spring 1960):2–7; and Leonard J. Arrington and Richard Jensen, "Lorenzo Hill Hatch: Pioneer Bishop of Franklin," Idaho Yesterdays 17 (Summer 1973):2–8. A basic source is "Manuscript History of Franklin, Idaho," Ms., LDS Library-Archives, Salt Lake City.

On the Bear River Massacre, the principal sources include: Brigham D. Madsen, The Shoshoni Frontier and the Bear River Massacre (Salt Lake City: University of Utah Press, 1985); "The Battle of Bear River," in Madsen, The Bannock of Idaho, 111-39; Edward J. Barta, "Battle Creek: The Battle of Bear River" (M.A. thesis, Idaho State University, 1962); Newell Hart, The Bear River Massacre (Preston, Idaho: Privately published, 1982); Young, "History and Development of Franklin, Idaho," 104-49; Edward W. Tullidge, "The Battle of Bear River," Tullidge's Quarterly Magazine 1 (January 1881):190-


Digitized by Google

98; Trenholm and Carley, The Shoshonis: Sentinels of the Rockies; "Slaughter at Bear River," in Harold Schindler, Orrin Porter Rockwell: Man of God, Son of Thunder (Salt Lake City: University of Utah Press, 1966), 316-27; Fred B. Rogers, Soldiers of the Overland, Being Some Account of the Services of General Patrick Edward Connor and His Volunteers in the Old West (San Francisco: Grabhorn Press, 1938); J. H. Martineau, "The Military History of Cache County," Tullidge's Quarterly Magazine 2 (April 1882):122-31; Joel Edward Ricks, Forms and Methods of Early Mormon Settlement in Utah and the Surrounding Region 1847-1877 (Logan: Utah State University Press, 1964). A splendid short summary that has been enormously helpful is Brigham D. Madsen, "The Northwestern Shoshoni in Cache Valley," in Douglas D. Alder, ed., Cache Valley: Essays on Her Past and People (Logan: Utah State University Press, 1976), 28-44.

The settlement of Bear Lake Valley is described in Russell R. Rich, Land of the Sky-Blue Water: A History of the LDS Settlement of the Bear Lake Valley (Provo, Utah: Privately published, 1963); Edith P. Haddock, F. Ross Peterson, and Dorothy Matthews, eds., History of Bear Lake Pioneers (Salt Lake City: Daughters of the Utah Pioneers of Bear Lake County, 1968); "Settling the Bear Lake Valley" and "Development of the Bear Lake Colony," in John Henry Evans, Charles Coulson Rich: Pioneer Builder of the West (New York: The Macmillan Co., 1936), 252-301; "Founding the Bear Lake Colonies" and "Life in the Bear Lake Settlements," in Leonard J. Arrington, Charles C. Rich: Mormon General and Western Frontiersman (Provo: Brigham Young University Press, 1974), 247-70.

The principal source on the history of Malad Valley is Glade F. Howell, "Early History of Malad Valley" (M.A. thesis, Brigham Young University, 1960).

Digitized by Google




51.

50. Cattle ranching was a primary source of income and employment in Idaho Territory in the 1860s and 1870s. ISHS 1277.

51. Early farmers cut their grain by hand and threshed it, as did farmers from ancient times, by having it trod by oxen and the chaff dispersed by the wind. In the early years of the twentieth century, many farmers used a binder like this one, which was later improved so it could bind the stalks into bundles. ISHS 74-75.3.

Digitized by Google



52.

54.

52. General Charles C. Rich was the founder and religious leader of sixteen communities in southern Idaho in the 1860s and 1870s. ISHS 59-A.

53. Daniel Sylvester Tuttle, Episcopal bishop of Idaho, Utah, and Montana, 1867-86, wrote a reminiscence that details life in early Idaho communities. UIL 3-57C.

54. Statehood for Idaho was facilitated by the large influx of Latterday Saint settlers in the 1880s. An impression of their number is conveyed by this photo of a Mormon Sunday School in front of their meetinghouse in Burley. LDS CHURCH ARCHIVES PH 2384.

Digitized by Google

## CHAPTER THIRTEEN

## Economic and Political Trials and Indian Conflicts

HE Civil War impacted Idaho in several ways. First, many people came to the territory to escape the war and its consequences in the states where they had lived, particularly Missouri and Arkansas. Second, wartime taxes and financial problems made it difficult for Idaho promoters and developers to raise money to exploit potentially rich mining deposits. Third, the preoccupation of federal personnel with the war effort meant only peripheral interest in remote territories like Idaho. Little attention was given to the government of the territory, to white and Chinese miners, and to Idaho's Native Americans.<sup>1</sup>

As in other wars, there was a heightened demand for many commodities and prices soared. Textiles quadrupled in price; groceries and flour doubled; meat, fuel, and rents increased more than 50 percent. Real wages and salaries lagged far behind; but prices farmers received almost kept pace with the general price increase, rising 86 percent. Because of the mild inflation, gold became more valuable and was seldom used as

285

Digitized by Google

payment. Banks suspended payment in coin, the government issued \$450 million in irredeemable greenbacks (the first government paper money in the nation's history), and the government also distributed short-term Treasury notes that passed almost like money. Paper money thus replaced metallic money as means of circulation. In terms of gold, the greenbacks did not circulate at par; in the summer of 1864, just before war's end, they dropped as low as 39 cents on the dollar.

After the war prices declined, not only because of the drop in demand for many commodities on the part of government and war contractors, but also because of the expansion of agricultural and mineral production that had resulted from the spread of settlement and opening up of new lands and resources west of the Mississippi. Large numbers of farmers, mine owners, and small businessmen had contracted debts during the war to increase production. One would suppose that, in all fairness, the government would now attempt to maintain stability and supply the currency needed for continued industrial and agricultural expansion. Instead, the government was determined to do precisely the opposite: restore prewar "normality" by contracting the paper currency and reducing prices. The government's goal was to resume use of coin as currency and return to the gold standard, a goal finally achieved in 1879 at the cost of substantial injury to farmers, miners, small businessmen, and other pioneer debtors and producers. Those who had borrowed to buy land, livestock, and machinery at 50 cents on the dollar now had to pay their obligations with an 80- or 90-cent dollar. Farm prices declined by 12 percent in 1869, by 30 percent in 1870, and by 35 percent in 1873.

Those who had been hurt by the contraction—and this included nearly all Idahoans—proposed that the government, so anxious to get back to a metal basis, inject more silver into circulation. The ratio of gold to silver had been fixed in 1837 at 16 to 1 (actually 15.98 to 1). This decision overvalued gold slightly,

Digitized by Google

so silver disappeared from the market. Since the silver dollar in 1873 was worth only \$1.02 in gold, it was not profitable to coin, and Congress dropped the further minting of the silver dollar. In the eyes of those wanting an expansion—or at least maintenance—of the circulating medium this demonetization of silver was denounced as the "Crime of '73." Idahoans and nearly all westerners attacked this act. Silver, they said, had always stood guard to prevent any considerable rise in gold, and the effect of demonetization was an inordinate rise in gold and further drop in the general price level. The price of silver plunged sharply. By 1876 a silver dollar was worth only 90 cents in gold.

Not only were the financial policies of the nation damaging to the interests of many Idahoans, but the general tenor of federal postwar policy was objectionable, both politically and morally. After the assassination of Abraham Lincoln, a coalition of northerners sought to punish the South and diminish its influence by continuing the hate and abolition idealism that had accompanied the war. The southerners were not compensated for the freeing of their slaves, they were not reimbursed for their holdings of Confederate bonds, they were deprived of voting rights if they had given aid and comfort to the Confederacy (this included virtually all of the South's prominent citizens), they were placed under military rule, and they were punished. (Congress's treatment of the conquered South was far more severe than its treatment of conquered Japanese and Germans after World War II.) This was the intent of Radical Republicans who held control of the national government for seventy years after the Civil War, with the exception of eight years when Democrats achieved a majority in the voting. Those in control, symbolized by Southhating Thaddeus Stevens, sought to establish and maintain northern supremacy. The election of Ulysses S. Grant in 1868 assured the domination of the Radical Republicans and his reelection in 1872 continued the same rule for another four years. Rutherford B. Hayes, elected in a disputed vote in 1876,

removed troops from the South in 1877, but Radical Republicans continued to dominate national policies. The setting of national monetary policy was thus largely in the hands of Republican agents of eastern and midwestern industrial and financial interests, to the detriment of Idaho's farmers, miners, and merchants.

A sample of the problems in Idaho Territory occurred at the Fourth Session of the territorial legislature in 1866–67, the first to meet after the death of Lincoln and the end of the Confederacy. On July 2, 1862, Congress had passed a measure imposing an "iron-clad oath" on all federal officials and practicing attorneys, requiring them to denounce the Confederacy as a domestic enemy.<sup>2</sup> That the oath remained in effect after the war was over was interpreted by Idaho's Radical Republicans to mean that the territory's Confederate Democrats were prohibited from serving in the legislature. Since all but five members of the legislature were Confederate sympathizers, the legislators enacted over the veto of David W. Ballard (the Radical Republican governor from 1866 to 1870) a statute specifying that in Idaho at least, the odious test oath applied only to presidential appointees—the governor, secretary, and Supreme Court justices.

That Ballard and the legislature would not get along was clear. The legislature sent an economy bill to the governor suggesting that the governor's salary be cut in half. The governor responded, asking for a "slight amendment" that would cut legislative salaries in half as well. The governor and the legislature agreed that the Supreme Court salaries should be cut in half. (In Idaho, half the pay for the governor and the legislature came from the federal treasury and half from the territory.) The legislature's response to the governor's amendment was that when the governor's advice was required, it would be requested.

Regardless of the act that the legislature had passed over his veto, Ballard insisted that the legislators must sign the required test oath before receiving their pay. When the Radical Republican territorial secretary, Solomon R. Howlett, appealed to Washington, the Secretary of the Treasury instructed Howlett not to pay any legislators who refused to sign the loyalty oath. When Howlett transmitted a copy of the order to the legislators, "[t]he indignation of the Honorable gentlemen was absolutely uncontrollable for some time, and most of them were totally unable to express themselves in terms sufficiently indignant."<sup>3</sup> In actuality, Howlett's predecessor as secretary had absconded with the funds, and there was no Idaho money to pay out anyway.

Some of the legislators expressed their resentment by throwing lamps and chairs out the windows and smashing the furniture. One member threatened to set the town on fire. Others decided upon a concession. They would sign the hated oath and would return their pay if the Washington examiners disallowed the transaction. But Howlett would have none of it. Deciding that a show of force was necessary, he asked for military aid from Fort Boise. Twenty-two soldiers marched up to the legislative hall, loaded their arms, and assumed a belligerent attitude. Meanwhile, legislators hurled epithets and insults at Howlett. Some walked up to him with fists at the ready, while others drew them back. The military intimidation reminded Confederate sympathizers of what the South was experiencing: Reconstruction was being practiced in Idaho as well. Historian John Hailey, who was an observer of these events, reported: "Some of the members [of the legislature] were rather high tempered and fractious, while Secretary S. R. Howlett might be put down as a would-be aristocratic, cranky, old granny. He seemed to think things must go or come his way."4

Howlett was finally persuaded by two Supreme Court justices to risk compensating the legislature although that payment was contrary to Treasury instructions. Confederate members, for their part, agreed to his stipulation that they sign the detested oath, which they did on January 14, 1867. Ironically, on that

very date, the United States Supreme Court rendered a decision that the test oath was unconstitutional at least when applied to attorneys and teachers. Also on that day, President Andrew Johnson notified the Senate that he had removed Ballard as governor and nominated John M. Murphy of Idaho City to take his place. Murphy was not confirmed by the Senate, however, and Ballard remained as governor for three more years.<sup>5</sup>

Both sides were bitter. Idaho Confederates continued to denounce "the proven villainy, the shameless perjury, the absolute dishonesty, and utter moral rottenness of Secretary Howlett, who had...played the knave and pimp continuously... [and who was] atrociously corrupt, and totally unworthy of any position under the Government, save as a condemned felon in a Government prison." In another blast, the legislature's press organ continued in the same vein: "Lying and deceit and troublebrewing come as naturally from the perjured old scoundrel [Secretary Howlett] as poison from an adder or slime from a toad. How long is this old wretch to be permitted outside the penitentiary walls?" Friends of the governor and secretary were equally venomous. The legislators, according to the Sacramento Daily Union, were "true and actual representatives of second class hurdy-gurdy houses. . . . The third session was by all good men-irrespective of party-pronounced infamous, but this one is Satanic. With a few harmless acts expected, the present body has made every enactment from a vile motive.... The demoniacal Fourth Idaho Legislature has denounced and abused [the governor]... in a spirit of constant and fiendish ecstacy."6

Something far more damaging than name-calling between Unionists and Confederates occurred in September 1873 when the nation's leading brokerage firm, Jay Cooke & Company, failed. This firm had been principal financier of the Union in the Civil War and in 1873 was engaged in building the Northern Pacific Railroad. Its failure precipitated the most severe panic in the nation's history to that time. Prices of mineral and agri-

cultural products continued to go down, numerous banks closed, and a severe depression ensued that lasted through most of the 1870s. Bank deposits dropped by one-third during the twelve months following the panic. As difficult as it had been for Idahoans to make a living in the late 1860s and early 1870s, it was now even more critical.

Idaho mining had begun its decline as early as 1867. Most of the rich placers had played out. The quartz properties, remote from railroads, lacked access roads for transporting large stamp mills. There were important placer discoveries in Leesburg in 1866, Loon Creek in 1869, and Caribou Mountain in 1870, and some of the richer mines continued to be worked until the failure of the Bank of California in San Francisco in 1875. As a result of the national depression and the slowing of its earlier momentum, Idaho mining production went into a tailspin from which it did not recover until the 1880s.

Idaho's farming communities, at least the largely selfsufficient Latter-day Saint communities in northern Cache Valley, Bear Lake Valley, and Malad Valley, were not affected by the postwar recession and the depression following the Panic of 1873 to the same extent as mining communities, whose products were subject to the whims of government policy and national and international markets. Making a living was nevertheless a struggle. The Mormons' solution, one that was hardly an option to the individualistic mining towns in the Clearwater, Salmon Mountain, Boise Basin, and Owyhee regions, was group cooperation. The central institution was the tithinghouse, which served the community much like a central bank except that there was little coin or currency. By their labor, individuals would accumulate credits that were then used in withdrawing produce that had been brought in by families producing more than they needed. Through this organized barter system the community not only furnished assistance to needy families but also supported persons constructing roads, telegraph lines, and schoolhouse-meetinghouses. By this means also Latter-day Saints supported the establishment of tanneries, woolen mills, tailor shops, carpentry shops, and shingle mills. Each village maintained community herds of cows and sheep, supported a creamery and cheese plant, and patronized craftsmen drafted by the group to do tinwork and make boots, shoes, harness, and furniture. As the village grew, in 1869 in most instances, the bishop established a cooperative store that dovetailed with the tithinghouse in retailing goods—particularly those obtained from the church's central wholesaler in Salt Lake City, Zion's Cooperative Mercantile Institution (ZCMI). All of the Idaho Mormon communities had cooperative general stores, the profits of which, if any, were distributed "in kind" among the residents.

After the Panic of 1873, witnessing the failure of many enterprises in Idaho and elsewhere, villages formed United Orders, formally organized community cooperatives under central leadership that controlled the major economic enterprises in the village and ran them as parts of one integrated operation. The organization supplemented but did not supplant the private economic activities of residents. The members elected a general manager, usually the bishop, and persons were assigned to run each of the various shops and industries. For example, community leaders in Bear Lake Valley soon recognized that their future lay in dairying (many Swiss families had settled in Bear Lake Valley), so the community pooled its resources, built up its herd of cattle, acquired additional pastureland, purchased new pasteurizing and cream-separating equipment in the East, and established a flourishing tannery and leather-working shop. Supported by about 125 families (650 persons), the Bear Lake Cooperative continued to expand until the Oregon Short Line Railroad completed a branch line through the valley in 1882. The lowering of transportation costs meant that outside products of superior quality could be acquired more cheaply. In the 1880s, therefore, the cooperative leased out or liquidated its assets. As a result, Bear Lake Valley became more attuned to the rest of the territorial and nationwide economy—as did, for similar reasons, the Mormon cooperatives in northern Cache Valley and Malad Valley.

Nevertheless, the communitarian experience did not die out; there remained a strong group spirit among the Latter-day Saints that continued into the twentieth century. The *History of Idaho Territory* published in 1884 paid tribute to the residents of Paris and other cooperative communities with this observation: "Probably nowhere in the civilized world is cooperation carried on so successfully as it is among this peculiar people." The authors continue:

This institution has demonstrated that by judicious management, cooperative institutions can be made the means of increasing the wealth of the people; that the citizens of moderate means, and even the poorer classes can, by a combination of their efforts, do their own merchandising and manufacture their own necessities and share the profits among themselves, and thus prevent the growth of monopolies, which become, in many instances, the tyrants of their patrons.<sup>7</sup>

With mining activities declining and Mormon communities operating on an exclusivist basis, merchants, bankers, and freighters in Idaho attached most of the blame for their reverses to continued contraction of the supply of money in circulation nationally. They joined other western interests in insisting that the government do something. In particular, westerners demanded that the government expand the circulating medium by putting silver into circulation. After much urging, with the depression continuing, Congress in 1878 passed the Bland-Allison Silver Purchase Act. The Treasury was required to buy between \$2 and \$4 million in silver each month to be converted into silver dollars. Although the bill was vetoed by President Rutherford B. Hayes, Congress voted to override his veto. During the next twelve years, 78 million silver dollars were coined. But the nation was going through such a period of industrial expansion that silver dollars and certificates were absorbed without difficulty and prices of minerals and agricultural products continued to fall. One year after the passage of the Bland-Allison Act the Treasury went back to specie payment.

The impact of the Republican Radicals on Idaho politics is easily demonstrated by reduced appropriations for the territory, particularly during the retrenchment that followed the Panic of 1873, and by the caliber of federal appointees. During the years that the mild-mannered David Ballard was governor, the territory declined in population. The population in 1870, exclusive of Indians, was only 17,804, of whom 4,274 were Chinese. Placer miners, having skimmed the cream of the discoverable gold, left for richer gleanings in other areas or for more comfortable living elsewhere. Ballard, who had won some measure of acceptance from his anti-Radical Idaho constituents, returned to Oregon in 1870 and resumed his medical practice in Lebanon.

Ballard was not replaced until 1871, a year after his term expired. The new appointee, Thomas M. Bowen, served only from July to September 1871. Born near Burlington, Iowa, he was an attorney in Iowa, then in Kansas; served as a general in the Civil War (many of Grant's appointees were generals); and then was a Supreme Court justice in Arkansas. Bowen's objective in accepting the Idaho governorship was to make a fortune in mining. After wandering over the territory, however, he returned to Arkansas, then went to Colorado, where he practiced law, became a judge, and was finally elected to the United States Senate. Certainly qualified by training to be a governor, he had no influence on Idaho because of his short stay.

President Grant was unsuccessful in getting a replacement for Bowen until his sixth appointee, Thomas W. Bennett, accepted



and remained for almost four years. Born in Indiana and a graduate of the college that became DePauw University, Bennett practiced law, served in the state senate, became a Civil War general, was elected to another senate term, and served as mayor of Richmond. A "jovially reckless gentleman," according to one observer, Bennett was personally popular with many Idaho residents. Although he tried to get a railroad built in Idaho by inducing the legislature to offer exemptions to railroad corporations, the nationwide depression that followed the Northern Pacific collapse continued to delay Idaho's railroad construction for several years. Bennett also attempted territorial reforms but found Congress to be utterly indifferent. In 1874 he decided to run as Idaho's delegate to Congress. Although he received fewer votes than his opponent, as governor he threw out many ballots on the basis of spelling errors and declared himself elected. He held both offices for a year but finally resigned the governorship in December 1875. He served out most of the term in Congress before his method of counting the vote was rejected and his opponent was seated in his stead. He was then reappointed governor; but when leading Idaho Republicans filed charges of excessive absence from office, theft of public funds, and selling pardons, he decided to return to his home in Indiana.

Bennett was replaced by David P. Thompson, a native of Ohio who had gone in 1853 to Oregon, where he became a surveyor and businessman. He owned or partially owned transportation companies that had contracts with Idaho Territory. When it became evident that he would have to divest himself of these to avoid conflict-of-interest charges, he resigned—after serving only four months as Idaho's governor. For their part, Idahoans rather admired his aggressive business ethic and hated to see him go.

Thompson was replaced in August 1876 by Mason Brayman, who served as governor for four years. Brayman was from Buffalo, New York, and had been editor of the Buffalo Bulletin before he decided to practice law. He became city attorney for Monroe, Michigan; moved to Illinois, where he served as a special commissioner for Governor Thomas Ford in writing the terms for the agreement under which the Mormons left Nauvoo, Illinois, in 1846; served on the planning staff of the Illinois Central Railroad, the nation's first land-grant railroad; and was a general with the Illinois Volunteers in the Civil War. After the war he edited the *Illinois State Journal* in Springfield. Seemingly well qualified, Brayman had never been in the Far West and had no experience in territorial politics. He was a strict legalist who went by the book. Pompous in manner, he was not respected by the Idaho citizenry, who found him just another carpetbag outsider.

Clearly, Idaho's experience with Grant's appointees was not particularly satisfying—nor was it unique. Federal regulations were made all the more burdensome by the limited understanding of administrative and congressional officials in Washington. Most of Idaho's governors refused to serve long: the opportunities for amassing fortunes on the side were not great, particularly during the period from 1866 to 1880, and the pay and "honor" were not tempting.

Not all of the inadequacies of Idaho government can be laid at the door of the carpetbag governors. The governmental structure was so poorly arranged that—as had been true in early Washington Territory—even divorces had to be obtained from the legislature. W. J. McConnell, in his *Early History of Idaho*, gives an example of the manner in which divorces were formally granted in Idaho Territory:

## AN ACT

To Dissolve the Bonds of Matrimony now Existing Between Martin Fallon and Mary Fallon, his Wife.

Be it enacted by the Legislative Assembly of the Territory of Idaho, as follows:

Section 1. That the bonds of matrimony heretofore and

now existing, between Martin Fallon and Mary Fallon, his wife, be, and the same are hereby dissolved, and declared void.

Section 2. This act shall take effect and be in force from and after its passage.

Approved February 9, 1881.8

There were a number of such acts in Idaho Territory.

The single biggest problem facing the governors was Native Americans' resentment of the intrusion of whites onto their ancestral lands. Until white men came, bands of Shoshoni and Bannock Indians had roamed at will over southern Idaho, regarding the land as theirs, however rarely used. They often levied tribute on traveling emigrants, begging in the daytime and driving away their stock at night. There were a few instances in which entire parties in small trains were murdered. Such violence was more common in southwestern and southeastern Idaho than in the Clearwater country because the Nez Perce were more carefully controlled by their chiefs, some of whom at least were protective of whites. The Boise Basin, on the other hand, was frequented by scattered bands of Shoshoni and Bannock (often called Snakes, Weisers, Malheurs, and Bruneaus) hostile to white invasion.

In March 1863 the thievery and attacks on white invaders had reached the point that miners, freighters, packers, merchants, and saloonkeepers formed a company of eighty men under the leadership of Captain Jefferson J. Standifer to confront the Indians who had killed George Grimes and who had continued to plague the miners. Their guide was "Mountain Jack," a young white who did not know his real name but who had been captured (or found) by Snake Indians when he was a baby and was raised by them, he said, as a slave. The Standifer company killed a number of Indians and captured some of the horses that had been stolen. This campaign, directed entirely at combatants, halted the raids at least temporarily.<sup>9</sup> Another such company was raised in Owyhee in 1864 after a group of Indians killed Michael Jordan, discoverer of the original Owyhee mine, and wounded his partner. The party found the Indian raiders, killed several of them, and then disbanded.<sup>10</sup>

Governor Caleb Lyon attempted to relieve tension with the Bruneau Treaty, signed April 12, 1866. Meeting with 300 Indians across the Bruneau River, he concluded an agreement promising a reservation for them in place of the Boise Valley and assured the natives that whites would stop their aggressive acts if the tribesmen would discontinue theirs. Congress, however, preferred a military solution and did not ratify the treaty. Predictably, a series of encounters followed, usually referred to as the Snake War of 1866–68. Fort Boise was the operating base for army engagements in Oregon and Owyhee until General George Crook took over in December of 1866. An Ohio farm boy who graduated from West Point, Crook had been assigned to the Fourth Infantry on the Pacific Coast and had learned to live off the country, to understand the plight of the Indians, and to mistrust the motives of the volunteer militia. Having served in the Rogue River War, the Yakima War, and (with distinction) the Civil War, he was delighted when he was allowed to return to the Pacific Northwest in charge of southwestern Idaho and eastern Oregon.

During the year and a half after he assumed control, General Crook used Indian allies, undertook night marches, and conducted a devastating winter campaign that kept the hostiles busy. By 1868 he had pacified the region. Crook's subsequent career also has an interest to Idahoans. Assigned in 1871 to Arizona, he forced the first surrender of Geronimo and put pressure on roving bands of Apache. In 1875 he was put in command of the military Department of the Platte, where he led expeditions against the Sioux. He believed that Indian troubles were often the result of tardy and broken faith on the part of the general government. After retirement he gave lectures and wrote pamphlets for Indian-rights organizations. His death in 1890 saved

Digitized by Google

him from witnessing the shame of the Battle of Wounded Knee.<sup>11</sup>

The Nez Perce, influenced as they were by the missionaries in the 1830s and 1840s, were basically friendly toward the whites, even though they had suffered indignities and encroachment by miners in the 1860s. Their land was between the Bitterroot and Blue mountains in north central Idaho, northeastern Oregon, and southeastern Washington, with the Salmon River on the south and the northern Palouse on the north. One group favored their homeland in the Wallowa Valley, east of the Grande Ronde River and west of the Snake at the base of the Blues. White settlers also liked the valley and by force and fraud began to move in; they interpreted Nez Perce patience with their illegal action as a sign of indifference. They fenced in the water and cultivated the valleys. The Nez Perce found it more difficult to find forage for their ponies. White cattlemen began to herd their stock there.

The Yakima were equally alarmed at the swarm of squatters occupying their land in Washington and attempted to form an Indian confederacy to drive out the whites. The Nez Perce refused to join it. General Isaac I. Stevens, governor of Washington Territory and its superintendent of Indian affairs, had assembled all the Indian tribes at Walla Walla in 1855 to arrange for the purchase of Indian lands and sign a treaty. Old Joseph, father of the Joseph noted in Idaho history, and his associate Lawyer, principals of the Nez Perce, were present but did not sign the treaty, which had little effect on their land. After the gold discoveries of the early 1860s, however, whites began to settle the Wallowa Valley and other Nez Perce lands. The government sponsored a treaty session in 1863 to purchase land and reduce the reservation. Old Joseph again refused to sign, although a number of other Indian groups' leaders-including Lawyer-did so. In 1873, President Grant issued an order giving back the ceded land to the Indians. Two years later, under the influence of white lobbyists, Grant revoked the order and

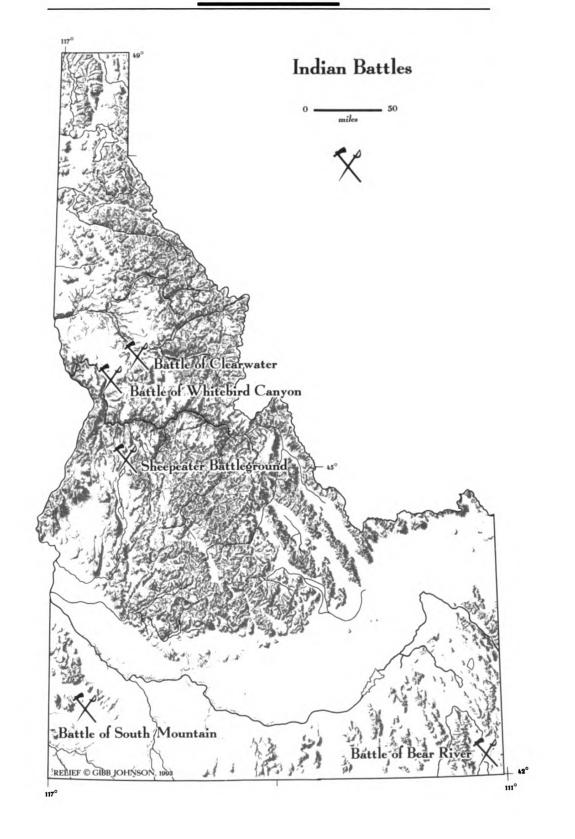


made Wallowa a part of the public domain. Just before that action, Old Joseph died and his son, Joseph, became leader. On his deathbed, Old Joseph admonished young Joseph not to give up Wallowa.

In 1877 the Bureau of Indian Affairs in Washington, D.C., ordered the Nez Perce in Wallowa to move to the Lapwai Reservation in Idaho. The Nez Perce replied that they had not signed the treaty and did not consider themselves bound to leave Wallowa. On the third day of the conference at which they were told to move, Too-hul-hul-suit, the religious leader—"tu-at"—defiantly shouted that he would not move to the reservation. He was promptly arrested and placed in the guardhouse by General Oliver O. Howard, commander of the Army's Department of the Columbia. Highly incensed, the Indians contemplated violence but were restrained by young Joseph and his parallel leader, White Bird.

On June 14, 1877, the day set by the government for moving from Wallowa, rebellious Indians—in revenge for personal grievances—went on a rampage and killed several white settlers. Although the Nez Perce were clearly resigned to making the move, however repugnant to their feelings, and although the older Nez Perce were annoyed by the behavior of the young hoodlums, General Howard chose to regard the youthful forays as an indication of major tribal resistance. He sent two cavalry companies to the scene. In doing so he transformed a minor dispute into a full-scale confrontation. Fearful of what Howard's men would do to them, Joseph and White Bird sought to escape his jurisdiction by fleeing to Montana in hope of being welcomed by the Crow. When they were met at the head of White Bird Canyon by Howard's troops, the Nez Perce defeated the troops, inflicting heavy losses.

Howard then took personal charge of the campaign. He was a native of Maine and 1854 graduate of West Point and had fought with distinction in the Civil War, during which he lost his right



Digitized by Google

arm. Howard had then served as the first director of the Freedmen's Bureau. He helped found and then served as president of Howard University in Washington, D.C., before returning to active duty and was sometimes referred to as the "praying general" and later as the "humanitarian general." Howard assembled a force of about 600 troops and located Joseph's men in a forest region southeast of Kamiah. In a fierce battle the Nez Perce were overwhelmed. They fled across the Clearwater and headed for the Lolo Trail. Although they took along women, children, old men, camp equipage, and livestock, the Nez Perce worked their way quickly over the high mountains, deep canyons, swift currents, and tangled underbrush. On July 18, only eleven days after they began their flight from Idaho, the Nez Perce neared the Montana end of the pass across the Bitterroots. Howard, aware that his troops would never catch the elusive band, wired General W. T. Sherman in Montana to send an intercepting force to capture Joseph.

In Montana, Joseph assured the white settlers in his path that he was fleeing, not on the warpath, and that his group if left alone would not bother the whites. Surprised by a federal force at Big Hole River, Joseph headed for Lemhi Valley, Camas Meadows, and the Henry's Lake country in southeastern Idaho, then eastward into Wyoming through Yellowstone Park. Realizing that the government would not permit him to enjoy the protection of the Crow, he headed north through Montana for Sitting Bull's community in Canada.

On September 17, Colonel Nelson A. Miles, who had earlier accepted the surrender of Crazy Horse, received an order from General Howard to intercept the fleeing Nez Perce. White Bird and 300 of his people had managed to reach Canada; but just thirty miles short of the border, at Bear Paw Mountain, Joseph was captured by Miles on October 4. Joseph's surrender was dramatic. Riding slowly up the hill to where General Howard and Colonel Miles were waiting, he dismounted gracefully and

offered his rifle to Howard, who magnanimously motioned him to Miles. Joseph's message in connection with the surrender, as related by one observer, was as follows:

Tell General Howard I know his heart. What he told me before—I have it in my heart. I am tired of fighting. Our chiefs are killed. Looking-Glass is dead. Too-hul-hul-suit is dead. The old men are all dead. It is the young men now, who say "yes" or "no." He who led on the young men [Joseph's brother, Ollicut] is dead. It is cold, and we have no blankets. The little children are freezing to death. My people—some of them—have run away to the hills, and have no blankets, no food. No one knows where they are perhaps freezing to death. I want to have time to look for my children, and to see how many of them I can find; maybe I shall find them among the dead. Hear me, my chiefs; my heart is sick and sad. From where the sun now stands, I will fight no more forever!<sup>12</sup>

Joseph won the respect of many Americans, including Howard and Miles. Despite Miles's assurance that Joseph and his band would be returned to the reservation at Lapwai, the Secretary of the Interior thought it was risky to return them to a place so close to their former haunt and sent them instead to Fort Leavenworth in Kansas, and then on to Indian Territory (present Oklahoma). After many years of petitioning, Joseph and the surviving members of his band were transferred to the Colville Reservation near Spokane, where Joseph died in 1904.

The Nez Perce War had cost the United States government \$930,000 and the lives of 127 soldiers and 50 civilians, with 110 soldiers and 40 civilians wounded. The Nez Perce, who had 191 fighting men and 450 women and children, suffered 151 killed and 80 wounded, mostly warriors.

The year after the war, 1878, there was a skirmish with the Bannock. They had been assigned to the Fort Hall Reservation in 1869, but they continued to roam over southern Idaho. Every



Creative Commons Attribution-NonCommercial-ShareAlike / http://www.hathitrust.org/access\_use#cc-by-nc-sa

Generated on 2013-11-19 17:40 GMT / http://hdl.handle.net/2027/mdp.39015032840459

summer they went to Camas Prairie. The men hunted while the women dug camas roots, which they ground into meal. They were incensed by the incursions of white cattlemen who grazed their livestock there. Some whites had gone so far as to take swine, which dug up and destroyed the camas, onto the prairie. Inspired by the Nez Perce War, the Bannock followed as their leader young Buffalo Horn, who had been a scout under General Howard in the Nez Perce War and had also had scouting experience under Colonel Miles and General George Armstrong Custer in their Montana wars.

That the Bannock were in a desperate condition, and that much of it was the fault of the government for failing to furnish them promised provisions, is indicated by General Crook—now of the Department of the Platte:

They have never been half supplied. The agent has sent them off for half a year to enable them to pick up something to live on, but there is nothing for them in that country. The buffalo is all gone, and an Indian can't catch enough jack rabbits to subsist himself and family.... What are they to do! Starvation is staring them in the face.... There remains but one thing for them to do—fight while they can.... Our treatment of the Indian is an outrage.<sup>13</sup>

During the night of May 30, 1878, Colonel Reuben F. Bernard hurried to Camas Prairie from Fort Boise when he heard of the preparations for war and convinced many of the Bannock to return to the reservation. But Buffalo Horn and a group of about 200 dissidents wanted war and started westward across the Snake River, killing settlers, taking provisions, and destroying property. At South Mountain, a mining camp south of Silver City, they were met by a company of volunteer militia. Although the whites failed to win a decisive battle, they killed Buffalo Horn, leaving the Indian militants without a leader. The warriors nevertheless advanced on to Oregon, where they hoped to form an alliance with the Northern Paiute, Umatilla, and

Yakima. General Howard, however, assisted by some companies of volunteers, engaged and succeeded in scattering them.<sup>14</sup>

A third dispute was with the Sheepeater, or Tukuarika, a small band of Shoshoni who, joined by a few families of Bannock and Nez Perce, hid out in the fastnesses of the Salmon River Mountains. Without horses or guns, they lived much as their ancestors had for thousands of years except that, because of the scarcity of mountain sheep and other game, they moved out occasionally and white settlers wrongly blamed them for occasional raids by other Indians on remote white settlements. The Sheepeater were not numerous-perhaps 200 or 300. In 1878 several unwary prospectors and emigrants were killed, their property burned, and their equipage stolen by some group of Indians. In the winter of 1878-79 local Indians were accused of attacking a Chinese camp working on placers at Loon Creek, killing all but one. The Sheepeater afterward denied the attack, and historians now believe they had no connection with it.

In 1878 belligerents in the Nez Perce and Bannock areas escaped to the mountains in the vicinity of the Sheepeater camps and continued to steal horses and cattle. In May 1879, some of these vagabond Indians went to the ranch of Hugh Johnson on the South Fork of the Salmon River, killed Johnson and Peter Dorsey, burned their buildings and haystacks, and drove off the livestock. Under orders issued by General Howard at Vancouver, Colonel Bernard, with sixty men from Fort Boise; Lieutenant Henry Catley, with forty men from Fort Lapwai; and Lieutenant E. S. Farrow, with twenty men and a few Umatilla scouts from the Umatilla Agency, pursued the guilty Indians cautiously in different directions through the Salmon River country. Catley's detachment was surprised by two Sheepeater (yes, only two), one of whom went on to defeat them and capture their pack train and supplies. (Hard to imagine but apparently true.) Lieutenant Farrow's detachment succeeded in flanking the Sheepeater position and, on Loon Creek near its junction with the

Middle Fork of the Salmon, on August 20 got into a battle from which their adversaries retired into rough country. A few weeks later the army contingent, having destroyed most of the Sheepeater supplies, was able to persuade the entire band of about fifty-one, of whom fifteen were "warriors," to move to Fort Hall. Ironically, the armament of this formidable foe, as Sven Liljeblad wrote, "pursued for three months by the United States cavalry, mounted infantry, and enlisted Umatilla scouts, totaled four carbines, one breech-loading and two muzzle-loading rifles, and one double-barrelled shotgun."<sup>15</sup> After the pathetic group was placed on the Fort Hall Reservation, they merged with other Indians there, and the Sheepeater Indians disappeared. This was the last "Indian War," for such it has been called, in Idaho history.<sup>16</sup>

#### CHAPTER THIRTEEN: SOURCES

Most of the general histories of Idaho and several of the histories of the Pacific Northwest cover, in a general way, the political life of Idaho Territory and the conflicts between whites and Indians during the territorial years. Particularly useful are the chapters in Hailey, *History of Idaho*, 201-54, and "Radical Reconstruction in Idaho 1866-1870" and "The Ride of Idaho's Independent Political Tradition, 1872-1876," in Beal and Wells, *History of Idaho*, 1:269-91, 440-93. A carefully researched article is Merle Wells, "Idaho and the Civil War," *Rendezvous: Idaho State University Journal of Arts and Letters* 11 (Fall 1976):9-26.

The political situation in Idaho Territory in the 1870s is covered in Limbaugh, Rocky Mountain Carpetbaggers; "Territorial Governors of Idaho," Idaho Yesterdays 7 (Spring 1963):14–23; Earl S. Pomeroy, "Running a Territory: They Had Their Troubles," Idaho Yesterdays 14 (Fall 1970):10–27; W. Turrentine Jackson, "Indian Affairs and Politics in Idaho Territory, 1863–1870," Pacific Historical Review 14 (September 1945):311–25; and Merle W. Wells, "David W. Ballard, Governor of Idaho, 1866–1870," Oregon Historical Quarterly 54

(March 1953):3-26. There is also splendid background in Pomeroy, The Territories and the United States.

Many books and scholarly articles deal with Idaho's Indians and the conflicts of the 1860s and 1880s. Those particularly useful for this chapter have included:

General. Angie Debo, A History of the Indians of the United States (Norman: University of Oklahoma Press, 1970); William T. Hagan, American Indians (Chicago: University of Chicago Press, 1961); Robert M. Utley, The Indian Frontier of the American West, 1846–1890 (Albuquerque: University of New Mexico Press, 1984); R. Ross Arnold, The Indian Wars of Idaho (Caldwell: Caxton Printers, 1932); "Idaho's Indian Wars," Idaho Yesterdays 5 (Summer 1961):22–25; Liljeblad, The Idaho Indians in Transition; and Haines, Indians of the Great Basin and Plateau.

Nez Perce. Books include: "The People of the Plateau," in Alvin M. Josephy, Jr., Nez Perce Country, Handbook No. 121 (Washington, D.C.: National Park Service, 1983); Haines, The Nez Perces: Tribesmen of the Columbia Plateau; Josephy, The Nez Perce Indians and the Opening of the Northwest; Merrill D. Beal, "I Will Fight No More Forever": Chief Joseph and the Nez Perce War (Seattle: University of Washington Press, 1963); Lucullus Virgil McWhorter, Yellow Wolf: His Own Story (Caldwell: Caxton Printers, 1940, 1986); Alvin Josephy, The Patriot Chiefs (New York: Viking Press, 1961); Oliver Otis Howard, Famous Indian Chiefs I Have Known (New York: Century Company, 1908); and Mark H. Brown, The Flight of the Nez Perce (Lincoln: University of Nebraska Press, 1967).

Articles on the Nez Perce include: Haruo Aoki, "Footnote to History: Chief Joseph's Words," *Idaho Yesterdays* 33 (Fall 1989):16–21; Duncan MacDonald, "The Nez Perces: The History of Their Troubles and the Campaign of 1877," *Idaho Yesterdays* 21 (Spring 1977):2– 15, 26–30, (Winter 1978):2–10, 18–26; Merle W. Wells, "The Nez Perce and Their War," *Pacific Northwest Quarterly* 55 (January 1964):35–37; and Robert H. Ruby, "Return of the Nez Perce," *Idaho Yesterdays* 12 (Spring 1968):12–15.

Shoshoni-Bannock-Paiute. Madsen, The Bannock of Idaho; Trenholm and Carley, The Shoshonis: Sentinels of the Rockies; George F.



Brimlow, The Bannock Indian War of 1878 (Caldwell: Caxton Printers, 1938); Corless, The Weiser Indians: Shoshoni Peacemakers; Gae Whitney Canfield, Sarah Winnemucca of the Northern Paiutes (Norman: University of Oklahoma Press, 1983); W. C. Brown, The Sheepeater Campaign (Caldwell: Caxton Printers, 1926); and John Carrey, ed., Sheepeater Indian Campaign (Grangeville: Idaho County Free Press, 1968).

Articles on the Shoshoni-Bannock-Paiute and the Coeur d'Alene include: David L. Crowder, "Nineteenth-Century Indian-White Conflict in Southern Idaho," *Idaho Yesterdays* 23 (Summer 1979):13-18; George M. Shearer, "The Battle of Vinegar Hill," *Idaho Yesterdays* 12 (Spring 1968):16-21; Jack Dozier, "The Coeur d'Alene Indians in the War of 1858," *Idaho Yesterdays* 5 (Fall 1961):22-32; Stewart, "The Shoshoni: Their History and Social Organization"; and Carl Yeckel, "The Sheepeater Campaign," *Idaho Yesterdays* 15 (Summer 1971):2-9.

### ECONOMIC AND POLITICAL TRIALS



55.


55. Tendoy, chief of the Shoshoni tribe on the upper Salmon, was friendly to white miners and settlers. UIL 3-1291.



56.

56. Chief Joseph, the highly regarded military and political leader of the Nez Perce, led his nation across Idaho passes in 1877 but failed to reach his intended destination in Canada. ISHS 691.


#### ECONOMIC AND POLITICAL TRIALS



57. This map shows the route of the Nez Perce through Idaho in 1877. ISHS 77-2.67.

58. The Bannock were assigned to the Fort Hall Reservation in 1869, but the government failed to furnish promised provisions. Here is a group at the fort in about 1900. USHS.

Digitized by Google



59.

59. Chief Pocatello is shown with a group of his Northwest Shoshoni tribe about 1878. USHS.

Digitized by Google Original from UNIVERSITY OF MICHIGAN

## CHAPTER FOURTEEN

# **Railways and New Settlements**

OMPLETION of the transcontinental railroad, with the joining of the rails at Promontory Summit in northern Utah in 1869, meant that Idaho and Montana farmers and miners could now obtain supplies from Ogden, and later Salt Lake City when a connecting branch was completed in January 1870. Construction of the connecting link between Utah and Montana furnished immediate railroad service for Idaho communities, and many families from northern Utah and elsewhere moved to sites along the Utah-to-Montana railroad to farm and engage in other business. The first railroad into Idaho Territory was the Utah Northern, a narrow-gauge line built from Ogden to Franklin in 1873-74. Many Idaho communities owe their existence to the construction of it and other railroads. With the further construction of the Utah Northern-renamed the Utah and Northern—and the arrival of the Oregon Short Line and Northern Pacific railroads in the late 1870s and early 1880s, the population of Idaho almost doubled.

313

Digitized by Google

As suggested in Chapter Eleven, the discovery of gold at Grasshopper Creek in western Montana had led to a flood of traffic from northern Utah through eastern Idaho to Montana. Northern Utah settlements—and Franklin and Malad—soon were involved in hauling much-needed supplies to the mining districts. The completion of the transcontinental railroad in 1869 created a new freighting and transportation center on the Central Pacific line at Corinne, at the north end of the Great Salt Lake approximately seventy-five miles north of Salt Lake City. Prior to this connection, freighting was limited to overland or water routes that were less than dependable and influenced by weather conditions. An obstacle in Idaho was the Snake River, finally bridged at Eagle Rock in 1865.

Along the "Gold Road" the most formidable barrier was the Monida (Montana-Idaho) Pass through the Continental Divide, the gateway to Montana. The pass was not usable during winter months of blizzard and freezing weather. Montana could, of course, be supplied from the Midwest by the Missouri River route, but the river was unreliable—usable only during the few months of high water. A few pack trains, some of them camels, moved supplies from Washington Territory via the Mullan Road. But approximately half of Montana's imports during the late 1860s and early 1870s came by ox- and mule-team over the Montana Road in eastern Idaho. From Corinne, the road cut north almost 500 miles to Malad, Marsh Creek, Fort Hall, Eagle Rock, and Pleasant Valley and finally on into Montana.

Many of the freightings used army surplus teams and wagons auctioned off by the government after the U.S. Expedition left Utah to fight, some for the North and some for the South, in the Civil War. Passengers on this route often traveled in stagecoaches operated by Ben Holladay until he sold out to Wells Fargo in 1866. The drivers or "jehus" of the coaches, the bullwhackers with their plodding ox-teams, and the mule-skinners with their heavy freight wagons were occasionally Mormons from Franklin and other Cache Valley settlements, but more often men from Nevada and the Great Plains states.

The most commonly freighted product was flour, but eggs, butter, and potatoes were carried from Franklin; salt from the Oneida Salt Works on the Lander Emigrant Road eighty-five miles southeast of Eagle Rock; and tobacco, coffee, tea, and mining supplies and equipment from Corinne. On their return from Montana to Utah the freighters took not only mail and passengers, but also gold dust and ores to be refined in Colorado. No reliable figures exist as to the amount of the freight in the 1860s, but in 1872, the earliest year of estimate, 5,000 tons of freight were shipped north from Corinne. Perhaps a thousand or two thousand additional tons were shipped from Ogden, Logan, Franklin, and other northern Utah and southern Idaho points.

The trade was lucrative, particularly in the early years before large freighting outfits dominated. Alexander Toponce recalled that in 1864 he bought a pig in Box Elder (Brigham City) for \$36, transported it north to the mines, and sold it for \$600. In the same year he bought a train of flour in Ogden, paying \$24 per hundredweight, and saw the price in Montana that winter rise to \$125 per hundred. On one occasion he loaded up half a dozen six-mule teams with eggs from Franklin and other Cache Valley communities to sell them in Montana for \$12 per dozen—a dollar apiece! In 1872, more than \$100,000 in butter and eggs and about \$250,000 worth of wheat were shipped out of Cache Valley.

#### UTAH AND NORTHERN RAILROAD

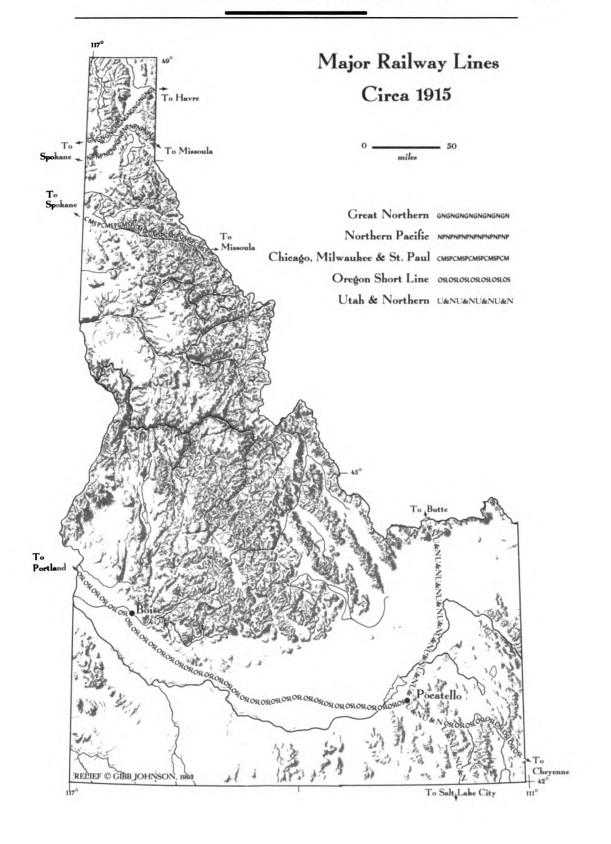
The transcontinental railroad skirted the north side of the Great Salt Lake, bypassing Salt Lake City. In response, Brigham Young organized the Utah Central Railroad to build a thirty-six-mile line from Ogden to the capital city. Constructed on the cooperative plan by Mormons situated along the line, it

was completed on January 10, 1870. The Utah Southern was built in a similar manner to serve Mormon settlements south of Salt Lake City. By 1871 enough freighting business existed to support construction of the railroad north from Ogden to serve the rich agricultural area in Cache Valley and beyond.

William B. Preston, the presiding bishop of Cache Valley, expressed to Brigham Young the local willingness to build the road; the president's son, John W. Young, who had assisted in construction of the Union Pacific, negotiated with Joseph and Benjamin Richardson of New York City to finance the construction north from Ogden to Soda Springs, a distance of about 125 miles. The Richardsons agreed to furnish the rails and equipment if Mormons would build the roadbed and lay the track. On August 23, 1871, seventeen Mormon ecclesiastical and business leaders of northern Utah met in Logan and organized the Utah Northern Railroad Company, with John W. Young as president and superintendent; William B. Preston, vice president and assistant superintendent; and Moses Thatcher, secretary. The directors consisted mostly of bishops of the settlements along the route of the line.

The construction plan called for the bishops to recruit local men to work on the road for stock in the company and some "ready pay" consisting of vouchers redeemable in the local tithing office. There was no government aid. The road was to be narrow gauge, at a cost about one-third that of the standard gauge. The worth of the three-foot road in mountainous terrain had been proven by the narrow-gauge Rio Grande Railway in Colorado.

The road was completed to Logan on January 31, 1873. A month later, on March 3, 1873, Congress passed an act granting the road a right-of-way to build north to Montana "by way of the Bear River Valley, Soda Springs, Snake River Valley to a connection with the Northern Pacific Railroad in Montana."<sup>1</sup> The road was finished to Franklin on May 2, 1874, making the Utah



Digitized by Google

Northern the first railroad to be constructed in Idaho Territory. Fourteen miles of grade were built northeast out of Franklin toward Soda Springs during the summer of 1874. That portion of the track was not completed because of financial problems connected with the Panic of 1873 and because of the realization that the Soda Springs route to Montana was impractical. The road had cost about \$1.4 million, of which \$700,000 were put up by the Richardsons and the remainder was borne primarily by Mormon farmers along the route working with their teams, wheelbarrows, and scrapers.

As the northernmost point of the line, Franklin now became a principal freighting center for the Montana traffic. Several important freighters, including Diamond R Fast Freight and Express Company, owned by E. G. Maclay of Montana, and the California and Montana Transportation Company, owned by Edward Creighton of Omaha, moved their warehouses and headquarters from Corinne to Franklin. An estimated 600 freighters hauled goods from Franklin to Montana in 1874, with an average of perhaps 80 wagons on the road night and day. The Diamond R alone is said to have had 100 wagons and 600 mules. The freight included hardware, brick, molasses, and clothing. One driver reported having hauled at one time sixty barrels of whiskey. Hauling charges were usually \$7 per hundred pounds or \$140 per ton. A postal-car system was established to carry the Montana mail to Franklin for forwarding north.

The terminus of the Utah Northern remained at Franklin from 1874 to 1877 because Joseph Richardson failed to furnish additional money after he suffered heavily from the Panic of 1873. Mormon leaders, who were completing the sale of their Utah Central and Utah Southern railroads to Union Pacific, solicited the cooperation of Sidney Dillon, president of Union Pacific, and Jay Gould. Sometimes held up as a "robber baron," Gould grew up in a poor New York family and received little formal education, but he unquestionably had a talent for making money. After he acquired control of the Union Pacific, he worked with

Digitized by Google

Richardson, Dillon, and Mormon officials to complete the road to Montana. He gave Joseph Richardson \$400,000 for his interest in the Utah Northern, paid the Mormon leaders \$80,000 (about 10 percent of their investment), reimbursed Mormon laborers at the rate of forty cents on the dollar, and induced church officials to help select the location of the route north and obtain local labor and supplies.

Gould then persuaded the Union Pacific backers to purchase his interests. Under their direction a new corporation, called the Utah and Northern Railroad Company, was formed on October 4, 1877. It represented a coalition between the old Utah Northern and leading stockholders and directors of the Union Pacific. Contracts were let to construct the road from Franklin to Fort Hall and beyond. In December 1877 the Utah Northern was permitted to default on the \$1.5 million due on bonds and interest, and the assets were sold at auction for \$100,000 to S. H. H. Clark, general superintendent of the Union Pacific. A new operating entity, the Utah and Northern Railway Company, incorporated on April 30, 1878, could now issue new bonds to finance construction to Montana. Congress granted the company the right-of-way to Helena.

As work resumed, the company employed Washington Dunn, a veteran Union Pacific engineer, as general superintendent of construction. Prefabricated houses were set up at the various stations, and the road, "the little bantam rooster," crowed merrily as it moved north.<sup>2</sup> Wells Fargo moved along with the road to freight from successive termini the remainder of the way to Montana. The Mormon laborers, now paid in hard U.P. cash, took along wives as cooks, their sons to work on grading crews, and cows to provide milk. Logging camps and sawmills were set up where needed. Construction stations were located, in succession, at Battle Creek, Dunnville (Banida), Oxford, Oneida (a little west of Arimo), Black Rock (near present Inkom), Pocatello Creek, and Tyhee.

The surveyors ran the road right through the Fort Hall Indian

Reservation. Sidney Dillon went to Washington, D.C., to obtain specific authority to cross the reservation and was advised to obtain the consent of the Indians. Eventually, negotiations were successful: the Indians received a cash settlement and members of the tribe were given free passes and other special benefits.

Construction was completed to Pocatello in August 1878, to Blackfoot in December 1878, to Eagle Rock in April 1879, to Camas in July 1879, to Beaver Canyon (Spencer) in September 1879, to Red Rock at Monida Pass in May 1880, to Dillon (Beaverhead), Montana, in September 1880, to Silver Bow Junction in October 1881, to Butte in December 1881, and to the Northern Pacific connection at Garrison, Montana, in 1884.

The distance from Ogden to Garrison was 466 miles. The Utah and Northern, with its "galloping gooses," was one of the longest narrow-gauge railroads in the world and one of the most profitable of western railroads. Some 206 miles of U&N track were in Idaho, all at the time of construction in Oneida County —a county as large as Maryland and Delaware combined. Eagle Rock replaced Logan as a center of maintenance and repair. The whole road was rebuilt to standard gauge in 1887 and was incorporated into the Oregon Short Line system in 1889.

Most of the workmen along the U&N line were Mormon farmers from Franklin and other Cache Valley settlements. General construction superintendent was Marriner W. Merrill, bishop of the northern Cache Valley ward of Richmond. Thomas E. Ricks and William D. Hendricks were in charge of grading and tracklaying. Ricks in particular became an important figure in eastern Idaho, and after the completion of the U&N road he also played a role in the construction of the Northern Pacific. The cash received by the laborers was of incalculable advantage in building the already established settlements in Cache Valley. But the road's greatest impact on Idaho was in setting the stage for the explosion of Mormon settlement along its Upper Snake River Valley route in the 1880s.

#### THE OREGON SHORT LINE RAILROAD

As early as 1844 Asa Whitney had advocated construction of a railway over the Oregon Trail, and in 1865 Governor Caleb Lyon suggested in his annual message to Idaho's legislators that Whitney's railroad ought to be built to connect the Snake River Valley with the Pacific Northwest and with the western-bound transcontinental railroad. In the years that followed Idaho journalists, politicians, and businessmen continued to agitate for such a road that would "unlock the rocks" of the mining regions. Union Pacific engineers did a reconnaissance through Idaho in 1867, but plans did not jell until June 1879, when Sidney Dillon discussed with his directors Henry Villard's proposal to organize a new enterprise "to build a road from Snake River to Oregon which shall secure to the Union Pacific the trade of the Columbia Valley."<sup>3</sup>

Villard was at the time engaged in constructing the road of the Oregon Railway and Navigation Company. This successor to the Oregon Steam Navigation Company was being built on the south bank of the Columbia River from Portland to a junction with the Northern Pacific, then pushing westward across Montana. Born Ferdinand Heinrich Gustav Hilgard in Bavaria, student at the universities of Munich and Wurzburg, Villard migrated to America when he was eighteen and changed his name to avoid military service in his homeland. He learned English well and reported to European newspapers on the Lincoln-Douglas debates, the Colorado gold rush, and the Civil War. In 1874 he became the American representative for a group of investors in the Oregon and California Railroad, was named its president in 1876, and also became president of the Oregon Steamship Company and the Oregon Steam Navigation Company.

Although Dillon's directors declined the purchase of a halfinterest in Villard's Oregon Railway and Navigation Company,

Digitized by Google

Dillon and his friends decided to form their own company, the Oregon Short Line. Government regulations prevented the Union Pacific Railway from building the road for the new line, so holders of Union Pacific stock and their friends subscribed privately for half the bonds and stock on O.S.L. The remainder was held in the U.P. treasury.

One venture vital to the enterprise was the formation of the Idaho and Oregon Land Improvement Company, which, on the basis of O.S.L. plans, purchased lands, laid out townsites, and promoted towns. These activities set the stage for an influx of settlers following the railroad's completion.

Construction of the Oregon Short Line began in 1881. The road would connect with the main U.P. road at Granger, Wyoming, and then angle northwestward toward the Idaho border and on to Montpelier, Soda Springs, Pocatello, Minidoka, Shoshone, King Hill, Mountain Home, Nampa, Riverside, and Weiser. It would then stretch to Huntington, Oregon, to connect with the O.R. & N. The contractors built fifty miles in Wyoming in 1881. By the end of 1882 the track was completed to Shoshone, Idaho, 321 miles from Granger. At that point, work on the main road was suspended while a branch from Shoshone to the Wood River mining district, as far as Ketchum, was built. The main track was extended another 100 miles in 1883, but completion had to await the erection of the 740-feet-long steel bridge across the Snake River just three miles east of Huntington. The road was ready for service on November 17, 1884. Passengers could now board the train in Omaha at eight o'clock Monday evening and reach Portland by eight on Friday morning. Both Pullman and emigrant sleeping cars were furnished, with no extra charge for the latter.<sup>4</sup> The entire track, including the 70-mile Wood River branch, was 542 miles, of which 92 miles were in Wyoming, 434 in Idaho, and 16 in Oregon. In 1889 a consolidation created the Oregon Short Line and Utah Northern Railway Company, and in 1898 both routes were formally merged into the Union Pacific Railroad Company.

The completion of the road stimulated the development of crop agriculture along its route, expansion of the livestock industry, and immigration. One western writer was particularly pleased that, echoing a strangely popular theme, the rails would bring in an independent non-Mormon population that would reduce the influence of the Mormons in Idaho's agricultural development.<sup>5</sup> Actually the Mormons had thrived under the stimulus of the construction. One firm contracted to supply 75,000 ties for the road, while other Mormon workers were employed for the road-grading.

The construction was not simple. The terrain was rocky, water often scarce. Builders encountered rattlesnakes and scorpions, flies and woodticks. Historians have made much of the "hell on wheels" atmosphere—fighting, quarreling, profanity, drunkenness, gambling, prostitution, and crime. Certainly there was some of this, but the speed of construction suggests that the vast majority worked laboriously and effectively. The mighty Snake was spanned four times. Still, the haste of U.P. officials and their desire to conserve costs by not building down to the river bottom is indicated by the beeline road bypassing Boise, going straight from Mountain Home to Nampa. (The twenty-mile branch from Nampa to the capital was completed in 1887 and was referred to by proud Boiseans as "The Stub.") The road created divisional headquarters at Montpelier, Pocatello, and Glenns Ferry, as well as at Granger and Huntington.

The portion of the road connecting Pocatello to American Falls was built by the Utah and Northern Railway, and the steel girders spanning the Snake River at that point were supplied by U&N. Since the entire road from Granger to Huntington was standard gauge, there was a problem in transferring cargo at the junction with the U&N narrow gauge at Pocatello. It was solved by a device called a Ramsey, which raised the car from the standard pair of trucks or wheel carriages and lowered it on the



323

narrow-gauge trucks and vice versa. Hundreds of cars were changed daily, as the procedure required only a few minutes per car.<sup>6</sup>

When the Oregon Short Line was built, it was logical that Pocatello, where the two lines intersected, should replace Eagle Rock as the Gate City. The 2,000-acre townsite of Pocatello, located at the mouth of the Portneuf River, was on the Fort Hall Indian Reservation. Under the influence of Fred T. Dubois and others, the Shoshoni-Bannock agreed to sell the land for \$8 an acre. The name of the city came from the noted Shoshoni chief, Pocatello, who died in 1884. With a population of about three thousand residents, mostly railroaders, the village was surveyed and incorporated in 1889. In 1893 the city, now the leading townsite in southeastern Idaho, became the seat of Bannock County.

#### THE NORTHERN PACIFIC RAILWAY

The Northern Pacific grew out of a survey made for the War Department in 1853 by Isaac I. Stevens, shortly thereafter appointed governor of Washington. After the Civil War the Northern Pacific was incorporated with the financial assistance of Jay Cooke and Company. Construction began at Thompson Junction, near Duluth, Minnesota, in February 1870. One hundred miles were built that year. In 1871 the westward-moving track reached Fargo, Dakota Territory. The Franco-Prussian War of 1870–71, however, dried up foreign sources of capital, and eastern writers began to refer derisively to the Northern Pacific as "a railroad from no place through nothing to nowhere."<sup>7</sup> In acquiring a controlling interest in other companies, the company overextended itself, and Northern Pacific and Jay Cooke toppled in September 1873, launching the national Panic of 1873.

A subsequent reorganization by General Lewis Cass and others led to a resumption of work. The road reached Bismarck, Dakota Territory, before the end of 1873. Construction then remained dormant for five years before a reorganization by Frederick Billings in 1878 led to further building. With much cutting, filling, and bridging, the road reached Glendive, on the Yellowstone River in eastern Montana, in December 1880. Inspired by the approach to Butte of the Utah and Northern, Billings concluded an agreement with Henry Villard for the use of the Oregon Railway and Navigation tracks to permit Northern Pacific to construct a road eastward from Wallula, Washington, the site of the old Fort Walla Walla, and at the same time run trains westward to Portland. Villard had previously extended the rail lines of O.R.&N. from Portland to Puget Sound and up the Columbia to Wallula. This layout meant that North Idaho's first railroad would enter the territory from west to east.

Construction proceeded from Wallula northeast across the Palouse through Spokane Falls and Westwood (Rathdrum), reaching Lake Pend Oreille in 1882. Between this lake and the Yellowstone River were 400 miles of alternating mountains and canyons, requiring extensive trestle work. Construction from Sandpoint eastward to Missoula was completed in 1883, and the entire line was in operation just in time for the Coeur d'Alene mining stampede the next year.<sup>8</sup>

Much of Northern Pacific's construction money was supplied by Henry Villard through a secret stock pool of \$18 million that secured control of Northern Pacific and facilitated Villard's assuming the presidency of the company. Villard energetically pushed the construction. Boom towns sprang up at the various termini. The railroad bridged the Snake at a temporary town called Ainsworth, not far from the connection of the Snake with the Columbia River, and then headed northeast to Sprague, Cheney, and Spokane. The next stop was Westwood, a town of 200 or 300 people on the westward edge of Idaho that the 189mile track had reached by the fall of 1881.

To speed construction Villard insisted that 6,000 men be

Digitized by Google

employed on the western portion of the line as it went through Idaho. The thousands of workmen included Swedes and Norwegians from the Dakotas, Mormon farmers under Hendricks and Ricks from Cache Valley, and itinerants from other states and territories. Unable to get enough Swedes and Mormons, Villard hired 4,000 Chinese, mostly direct from China. Apparently most of them returned to China after the job was completed, for few if any of them remained in North Idaho.

The long road crossed an extremely narrow strip of Idaho, going from Westwood through Cocolalla, Sandpoint, Kootenai, and Hope to reach the territory's eastern boundary at Clark's Fork. George Bird Grinnell, a famous ethnologist and historian of the American West, visited the site of construction in late 1881. Taking the dusty road from Westwood to Dry Lake, near Lake Pend Oreille, Grinnell found an enormous construction camp about ready to lay rails. He wrote:

It was a veritable canvas city, and its inhabitants white men, Chinamen, horses, mules, and dogs. Everything here is on an enormous scale. The eating tents cover an area equal to that of a large hotel, the sleeping tents are numbered by hundreds; there are great forges, and watering troughs at which twenty-five horses could drink at one time; the bread pan in the cook tent was large enough to serve a full grown man for a bath tub.<sup>9</sup>

From Dry Lake to Lake Pend Oreille, Grinnell wrote, there were several railroad camps, each in a different stage of the construction process. First, the carpenters and bridgebuilders; further along, the road graders; and then the "right of way men," who were cutting their way through the forest, chopping and burning to clear the road of timber for a width of fifty feet. Fifteen miles down the Pend Oreille River (Clark's Fork), west of present Sandpoint, was Siniaqueateen (near Laclede), an ancient crossing place for Coeur d'Alene Indians that had served

as a stopping place for traffic headed from the Columbia to British Columbia and Montana during the gold rush of 1864–66. There the Northern Pacific Commissary depot supplied engineer parties laying out the line over the Coeur d'Alene Mountains. Beyond was Clark's Fork, on the eastern border of Idaho, from which the road went southeast to Missoula, and then to Melrose, south of Butte, to the westbound terminus.<sup>10</sup>

The road was completed between St. Paul and Portland in September 1883. Near the end, tracklaying had proceeded at the rate of a mile per day. The joining-of-the-rails celebration was held on September 8 on Gold Creek in Hell Gate Valley near the summit of the Rocky Mountains, scene of the first discovery of gold in Montana. Four palatial trains carried the distinguished guests, who included General U. S. Grant, Secretary of the Interior Henry Teller (formerly U.S. Senator from Colorado), British Minister Sir James Hannon, several governors, and numerous others. More than 5,000 onlookers observed the grand celebration. Among these were a crowd of hitherto unfriendly Indians whose cries of "Grant! Grant! Grant!" (the only name with which they were familiar) were annoying to Henry Villard, who gave the principal address.

#### EXPANSION OF SETTLEMENT

Railroad companies were right in expecting the railroads to promote the immigration of families, establishment of settlements, and further development of resources. With substantial federal land grants, railroads offered tempting incentives for location along the line. Each company encouraged settlement in order to develop local traffic.

Not much encouragement was required to induce northern Utah residents, particularly those in Cache Valley, to move into the Upper Snake River Valley. Many of them had worked on construction crews and had seen abundant and fertile land. Their leaders in Salt Lake City encouraged them to move into the "north country." In a lengthy letter from Mormon President John Taylor to William B. Preston, dated December 26, 1882, the message was:

Go into the Snake River Country, found settlements, care for the Indians, stand upon an equal footing and cooperate in making improvements. Gain influence among all men [and women], and strengthen the cords of the Stakes of Zion.<sup>11</sup>

In the years between the commencement of construction in 1878 and the final completion of Utah and Northern in 1884, hundreds of Mormons established farms and villages along the 150-mile frontier between Pocatello and Victor.

The settlement process began on February 10, 1879, when John R. Poole of Ogden, who had been on a Mormon U&N grading crew, went deer hunting on lake bottom land north of the present town of Roberts. The land had been occupied since 1867 by John and William Adams and other Virginians who pastured livestock on land watered by the annual overflow from Snake River. Israel Heal ran a large herd on adjacent land, referred to as Heal's Island. Wanting to homestead, Poole asked the permission of Heal, who replied: "I don't believe God intended that a few men should have all this great country to raise horses and cows in." Poole urged friends to visit the "island," and they also were impressed. The first to move was Joseph C. Fisher, grandfather of Idaho novelist Vardis Fisher. Other families followed, and an irrigating ditch was cut. Poole and others informed Apostle Franklin D. Richards of Ogden, who called a meeting to urge settlement by other Latter-day Saints. Heal's Island became Poole's Island, then Cedar Buttes, then Menanan Indian word meaning "island."

Menan was the parent colony of nine separate communities founded in the 1880s: Egin (Parker), 1879; Louisville (Lewis-



Generated on 2013-11-19 17:40 GMT / http://hdl.handle.net/2027/mdp.39015032840459

ville), 1882; Bannack (Rexburg), 1882; Lyman, 1883; Salem (Sugar City), 1883; Teton, 1883; Wilford, 1883; Rigby, 1884; and Victor, 1889. These settlements were founded by individual families rather than by group movements. They adopted the cooperative pattern of work characteristic of Franklin, Paris, and other Mormon villages but did not settle fort-style, as was necessary during the period of Indian unrest. Since these homesteaders lived on their 160-acre farms rather than in a village, the communities had a scattered appearance. They were organized into wards or congregations beginning in 1882. Thomas Ricks was chosen the first bishop of Rexburg (named for him), which would become the headquarters ward. By 1884 there were 1,400 Latter-day Saints in the area. Meanwhile, large numbers of Latter-day Saints joined non-Mormon settlers in Pocatello, Blackfoot, and Eagle Rock. This migration suggests both the push of overcrowding in Utah and the attraction of Idaho's fertile volcanic soils.

In time, with the need for getting crops to markets, these new settlements were anxious to obtain railroad service. The Utah and Northern (and the Oregon Short Line that merged with it) was not long in building branch lines. These included a line from Idaho Falls to St. Anthony, built in 1900; Blackfoot to Mackay, 1901; St. Anthony to Yellowstone Park, 1908; Moreland to Aberdeen, 1910; and Yellowstone to Ashton, 1910. Lines were also extended from Montpelier to Paris, Driggs to Victor, and Preston to Cache Junction, Utah.

Settlement also stretched along the route of the Oregon Short Line, occasionally by Mormons but mostly by non-Mormon stockmen, crop farmers, miners, and small-town businessmen from the Great Plains and Midwest. Charles Francis Adams, who became president of Union Pacific in 1884, was particularly interested in building up this "Union Pacific Country." The railroad was not only a means of marketing cattle, gradually replacing the buffalo on the Snake River Valley range, but also



a means of stocking the range. In the spring of 1885, a single consignment of cattle comprising 160 cars moved from Wyoming to Idaho.<sup>12</sup>

When the O.S.L. was completed through the upper Portneuf in 1882 and finished the next year to Pocatello, Portneuf Valley north of Soda Springs and east of Pocatello became ready for occupancy. Alexander Toponce, a French-born freighter, had moved a large herd of cattle into the valley in the 1870s to supply his freighting to Montana. Cache Valley Mormons also pastured stock in the area. In 1879 Chester Call, a highly respected bishop in Bountiful, Utah, established a ranch at Chesterfield (named for a city in England). Persuaded that irrigated and dryfarm agriculture was possible, Call began homesteading, and he was joined in 1881 and 1882 by other families from Bountiful. They sold logs for ties and produced grain that was marketed via the railroad. They formed a typical Mormon village, close-knit and with a strong church orientation. Among the early Mormon settlers was William Robertson, father of future Idaho novelist Frank Robertson. Later colonies were established in the vicinity, at Bancroft, Hatch, and Lund.

Another colony near the Montpelier to Pocatello route was Trout Creek (Grace), on the southeast side of Bear River twelve miles southwest of Soda Springs. The town was first settled by Mormon families in 1893.

Several settlements were served by the O.S.L. at the Minidoka station, some fifty-five miles west of Pocatello. Mormon farming settlements in Cassia County included those at Beecherville (Elba), Albion, Sublett, Almo, and Goose Creek (Oakley). Oakley became the principal Latter-day Saint settlement in the region.

Still farther along the line was Shoshone, which provided connection not only with the Wood River area but also with Shoshone Falls. The single most striking natural phenomenon in the Snake River Valley, Shoshone Falls was located about twenty-five miles south of the Shoshone O.S.L. depot. The Snake River there plunged 212 feet over a great basaltic horseshoe rim nearly 1,000 feet wide. Charles S. Walgamott, who worked on the Kelton-to-Walla Walla stage line in the 1870s, posted a squatter's notice on the land below and above the falls, excavated a dugout to "prove up" on his claim, and erected a crudely built "hotel." He then bought a stagecoach and transported tourists from the Shoshone station to the falls. Among those he guided on trips to the Falls were Homer Pound, register of the United States Land Office in Hailey and father of Ezra Pound, poet and leader of America's expatriate literary revolution of the 1920s; Jay Gould; Theodore Roosevelt, not yet president; William Jennings Bryan, later a presidential candidate; Idaho's governor, Mason Brayman; and, in 1898, Edward H. Harriman, who had become president of Union Pacific, and his party of more than one hundred. In the group was seven-yearold Averell Harriman, son of E. H., who later replaced his father as chairman of the board of Union Pacific and became the founding father of the Sun Valley resort.

Another of Walgamott's guests was Edward Roberts, a noted travel writer employed by Union Pacific president Charles Francis Adams to promote the O.S.L. with a series of articles, later published in a book entitled *Shoshone Falls and Other Western Wonders* (New York, 1888). But as far as the development of the Snake River Valley was concerned, Walgamott's most important achievement was inducing I. B. Perrine to establish the latter's Blue Lakes Ranch below the falls. Walgamott also encouraged Perrine in eventually opening the Twin Falls and Northside tracts to irrigation. More about that in Chapter Twenty.

The O.S.L. could do little about developing the agriculture of southwest Idaho, though it tried. Farms had been established in the area as soon as the mines in Boise Basin and Owyhee had created a demand. The 1870 census shows only 414 farms in all of Idaho Territory (not including the Mormon farms in Franklin



and Bear Lake, not yet acknowledged to be in Idaho). About 65 percent of those, 269 farms, were in Ada County. Practically all the 76,000 bushels of wheat and 65,000 bushels of potatoes produced in Idaho in 1869 were raised in the Boise Valley. The further development of farming, even with the presence of the nearby railroad, required water. Although easily dug diversion canals were built in the 1860s and '70s, the means of constructing longer, more expensive highline canals had not yet been found. Mormons accomplished this by means of cooperative irrigation companies owned by the farmers, but elsewhere the adoption of legislative devices for the creation of irrigation districts proceeded slowly.

Despite the supposed independence of Idahoans, they asked for federal help. The editor of the Boise *Idaho Daily Statesman* wrote on November 14, 1889, that, following proper surveys,

The entire Northwest will not only ask, but demand liberal and generous government aid for building reservoirs and opening ditches for irrigating these immense areas of arid government land. It is a pretty state of affairs indeed, if a government which can legally appropriate scores of millions annually for the improvement of harbors and rivers, may not set aside from the surplus a few million for making its own land saleable, and fit for American homes.... We are determined to prove that what has been good for the Eastern gander these many years, will be equally good for the Western goose.<sup>13</sup>

If irrigation were expanded, Idahoans contended, more farms could be created, the government could sell more land, and the nation as a whole would benefit. They were on the right track: when the federal government established the U.S. Reclamation Service in 1902, agricultural production in southwestern Idaho rose spectacularly. One of the export industries then developed was fruit. Apples, cherries, peaches, and prunes came to be grown in immense quantities in Caldwell, Payette, Emmett, Weiser, New Plymouth, Parma, and Council. In the meantime, many mines opened up along the track. The Seven Devils mines above Hells Canyon, for example, hauled tons of ore to the O.S.L. station at Weiser. Weiser was also a gateway for prospectors going to Warren, Roosevelt, and other Salmon Mountain mines.

Branch lines built by the Oregon Short Line or by companies it later absorbed in the years after 1882 include: Nampa to Boise, 1887; Murphy to Emmett, 1902; Weiser to New Meadows, 1902; Blackfoot to Mackay, 1902; Payette to New Plymouth, 1906; Minidoka to Buhl, 1907; New Plymouth to Emmett, 1910; Moreland to Aberdeen, 1910; Twin Falls to Rogerson, 1910; Rupert to Bliss, 1910; Burley to Oakley, 1910; Richfield to Hill City, 1912; and Burley to Declo, 1912.

Henry Villard was forced out of the presidency of Northern Pacific shortly after that line was finished. His successors constructed several branch lines to serve portions of north Idaho and, at the same time, encourage the establishment of new enterprises that would provide traffic. A 112-mile line was built in 1888 from Spokane to Genesee and later from Spokane to Lewiston, thus serving the grain- and pea-growing lands of the Palouse and Camas Prairie areas as well as an increasingly productive timber area. Lewiston, with about 700 people in 1880, was the largest town in north Idaho; Moscow, with about 400, was the second largest. A branch was constructed in 1890 from Pullman, Washington, to Moscow, Troy, Kendrick, and Julietta, following the Potlatch River to the Clearwater. The line was completed to Lewiston in 1898 and to a point adjacent to Camas Prairie in 1899.

In 1886 a thirteen-mile road was built to connect Coeur d'Alene, a city of 200 or 300, with the village of Hauser Junction on Idaho's western border. In 1887, a thirty-mile branch line was extended under the aegis of D. C. Corbin to serve Kingston, Wardner, Osburn, Murray, Wallace, Burke, and Ryan. (The stretch through the narrow section of Burke Canyon did not have room for both the creek and the railroad, so the rail bed was built directly over Canyon Creek.) Corbin then bought the shipping line that operated from Coeur d'Alene to Cataldo and built a narrow-gauge up the South Fork of the Coeur d'Alene River to the Montana line. The road reached Kellogg in 1887, Wallace in 1888, and Mullan in 1889 and was at the Montana summit in 1891. The entire system was later leased to and eventually purchased by Northern Pacific.

In 1892 North Idaho began to be served by the Great Northern Railway, which stretched from St. Paul to Puget Sound. Under the dynamic leadership of James J. Hill, a Canadian-American, the Great Northern went south of Glacier National Park in Montana, through Bonners Ferry and Sandpoint into Washington, then south to Spokane. The construction continued during the depression of 1893, its payroll thus mitigating the impact of the depression on the region. The railroad was responsible for much of the immigration into the area north of Sandpoint in the 1890s and early years of the twentieth century.

A final transcontinental road was the Chicago, Milwaukee, St. Paul, and Pacific Railroad, which crossed north Idaho in 1909 and is notable as the first railroad to electrify a major segment—a 438-mile section from Harlowtown, Montana, to Avery, Idaho.

The Utah and Northern, Oregon Short Line, and Northern Pacific railroads of the later 1870s and early 1880s, financed as they were by eastern and European capital, brought income to Idaho workers and supplied them with goods and services. The roads facilitated colonization and settlement; stimulated the development of cattle grazing, mining, and other industries that required transportation for their profitability; and encouraged the development of local manufacturing. They brought a larger population that furnished new markets close at hand for the produce of Idaho's farms. By outrunning the course of settlement,

the railroads also changed the nature of pioneering. Farmers could now travel with comparative ease to the Snake River Valley and other areas to homestead cheap land, secure provisions and supplies while the land was put under cultivation, and grow specialized products for markets in thriving metropolitan areas on the Pacific Coast and in the Midwest. The railroads were likewise the foundation of Idaho's potato industry; they were also the foundation for the exciting mining developments at Wood River and the Coeur d'Alene region. Within twenty years, stimulated by these railroads, the population of Idaho spiraled from 32,610 in 1880 to 88,548 in 1890 and 161,772 in 1900.

In short, the railroads were catalysts that speeded up the processes of settlement and greatly increased Idaho's income from agriculture, mining, forestry, and commerce. They were mediums of cultural interchange, for they brought visitors from Boston, New York, London, and Berlin who appreciated and publicized Idaho's natural wonders.

#### CHAPTER FOURTEEN: SOURCES

Most of the histories of Idaho and of the Pacific Northwest have sections on the topics of this chapter. More specialized studies used in preparing the chapter are given below.

Utah Northern and Utah and Northern Railroads. Merrill D. Beal, Intermountain Railroads: Standard and Narrow Gauge (Caldwell: Caxton Printers, 1962), 1–140; Robert G. Athearn, Union Pacific Country (Chicago: Rand McNally & Company, 1971), 237–63, 279, 299; and Beal and Wells, History of Idaho, 1:494–518, the last largely a reprint of Merrill D. Beal, "The Story of the Utah Northern Railroad," Idaho Yesterdays 1 (Spring 1957):3–10, and (Summer 1957):16–23. See also [Merle Wells], "Utah Northern Railroad," Idaho Yesterdays 22 (Spring 1978):26–28; "The Northern Railroad Right of Way," in Madsen, The Bannock of Idaho, 231–48; Leonard J. Arrington, "Mormon Railroads," in Great Basin Kingdom: An Economic History of the Latter-day Saints, 1830–1900 (Cambridge, Mass.: Harvard University Press, 1958), 283–89; and Arrington, "Railroad Building and Cooperatives, 1869–1879," in Ricks and Cooley, eds., *The History of a Valley*, 170–86; Robert L. Wrigley, Jr., "Utah and Northern Railway Co.: A Brief History," Oregon Historical Quarterly 48 (September 1957):245–53; Robert G. Athearn, "Railroad to a Far-Off Country: The Utah and Northern," Montana The Magazine of Western History 18 (October 1968):2–23; Harry Edward Bilger, "A History of Railroads in Idaho" (M.A. thesis, University of Idaho, 1969); and "The Northern Railroads," in Clarence A. Reeder, Jr., "The History of Utah's Railroads, 1869–1883" (Ph.D. dissertation, University of Utah, 1970), 211–56. Recent studies include Maurey Klein, Union Pacific (Garden City, N.Y.: Doubleday & Co., 1987); and George W. Hilton, American Narrow Gauge Railroads (Stanford, Calif.: Stanford University Press, 1990).

Oregon Short Line. Beal, Intermountain Railroads, 141-95; Beal and Wells, History of Idaho, 1:519-39; Athearn, Union Pacific Country, 305-29, 356-57, 373-74, essentially the same as his article "The Oregon Short Line," Idaho Yesterdays 13 (Winter 1969-70):2-18; Bilger, "A History of Railroads in Idaho"; Ross R. Controneo, "Snake River Railroad," Pacific Northwest Quarterly 56 (July 1965):106-13; Dorothy O. Johansen, "The Oregon Steam Navigation Company: An Example of Capitalism on the Frontier," Pacific Historical Review 10 (June 1941):179-88; James H. Kyner and Hawthorn Daniel, End of Track (Caldwell: Caxton Printers, 1937; reissued, Lincoln: University of Nebraska Press, 1960); James Blaine Hedges, Henry Villard and the Railways of the Northwest (New Haven, Conn.: Yale University Press, 1930).

Northern Pacific. Beal and Wells, 1:540-52; "Transportation Development," in Livingston-Little, An Economic History of North Idaho, 74-80; George Bird Grinnell, "Building the Northern Pacific," originally published in Forest and Stream, February 9, 1882, and republished in Idaho Yesterdays 16 (Winter 1972-73):10-13; Bilger, "A History of Railroads in Idaho"; August C. Bolino, "The Big Bend of the Northern Pacific," Idaho Yesterdays 3 (Summer 1959):5-10; William Harland Boyd, "The Holladay-Villard Transportation Empire in The Pacific Northwest, 1868-1893," Pacific

Digitized by Google

Historical Review 15 (December 1946):379-89; John Fahey, Inland Empire: D. C. Corbin and Spokane (Seattle: University of Washington Press, 1965); Eugene V. Smalley, History of the Northern Pacific Railroad (New York: G. P. Putnam's Sons, 1883); Oscar O. Winther, The Transportation Frontier: Trans-Mississippi West, 1865-1890 (New York: Holt, Rinehart and Winston, 1964); and Robert E. Riegel, The Story of the Western Railroads (New York: The Macmillan Co., 1926).

Regional settlement is discussed in Beal, A History of Southeastern Idaho; Danielson, History of the Development of Southeastern Idaho; Ricks and Cooley, eds., The History of a Valley; Sudweeks, "Early Agricultural Settlements in Southern Idaho"; Richard Sherlock, "Mormon Migration and Settlement after 1875," Journal of Mormon History 2 (1975):53-68; Merrill D. Beal, The Snake River Fork Country (Rexburg: The Rexburg Journal, 1935); Davis Bitton, "Peopling the Upper Snake: The Second Wave of Mormon Settlement in Idaho," Idaho Yesterdays 23 (Summer 1979):47-52; Dallas E. Livingston-Little, "An Economic History of North Idaho, 1800-1900: Agricultural Developments," Journal of the West 3 (April 1964):175-98; David L. Crowder, Tales of Eastern Idaho (Idaho Falls: KID Broadcasting Corporation, 1981); Kate B. Carter, comp., Pioneer Irrigation: Upper Snake River Valley (Salt Lake City: Daughters of Utah Pioneers, 1955); "Pioneer Irrigation in Southeastern Idaho," in Beal and Wells, History of Idaho, 2:119-35; and Janet Thomas, This Side of the Mountains: Stories of Eastern Idaho (Idaho Falls: KID Broadcasting Corporation, 1975).

Community studies include: Eugene B. Chaffee, "Boise: The Founding of a City," *Idaho Yesterdays* 7 (Summer 1963):2-7; Bird, *Boise, The Peace Valley*; R. L. Wrigley, Jr., "Early History of Pocatello, Idaho," *Pacific Northwest Quarterly* 34 (October 1943):353-65; Davis Bitton, "The Making of a Community: Blackfoot, Idaho, 1878-1910," *Idaho Yesterdays* 19 (Spring 1975):2-15; Frederickson, *History of Weston, Idaho*; David L. Crowder, *Rexburg, Idaho: The First One Hundred Years, 1883-1983* (Caldwell: Caxton Printers, 1983); Young, "The History and Development of Franklin, Idaho, During the Period 1860-1900"; Arrington and Jensen,

Digitized by Google


"Lorenzo Hill Hatch: Pioneer Bishop of Franklin"; Mrs. James D. Agnew, "Idaho Pioneer of 1864," Washington Historical Quarterly 15 (January 1924):44-48; Paul L. Murphy, "Early Irrigation in the Boise Valley," Pacific Northwest Quarterly 44 (October 1953):177-84; Lawrence G. Coates, "Mormons and Social Change Among the Shoshoni, 1853-1900," Idaho Yesterdays 15 (Winter 1972):2-11; A. McKay Rich, "The Two Montpeliers," Idaho Yesterdays 3 (Winter 1959-60):8-14; Leonard J. Arrington, "The Mormon Settlement of Cassia County, Idaho, 1873-1921," Idaho Yesterdays 23 (Summer 1979):36-46.

Additional references include: Betty M. Madsen and Brigham D. Madsen, North to Montana: Jehus, Bullwhackers, and Muleskinners on the Montana Trail (Salt Lake City: University of Utah Press, 1980); James Knox Polk Miller, The Road to Virginia City: The Diary of James Knox Polk Miller, Andrew F. Rolle, ed. (Norman: University of Oklahoma Press, 1960); Carrie A. Strahorn, Fifteen Thousand Miles by Stage: A Woman's Unique Experience (1912; reissued in 2 vols., Lincoln: University of Nebraska Press, 1989); Alexander Toponce, Reminiscences (Salt Lake City: Deseret News Publishing Co., 1934); and Peter J. Valora, "A Historical Geography of Agriculture in the Upper Snake River Valley, Idaho" (Ph.D. dissertation, University of Colorado, 1986).

In 1990 the Idaho Humanities Council and the History Committee of the Idaho Centennial Commision funded a project on "Mormon Migration and Idaho" that included papers by Lawrence Coates, Ron Hatzenbuehler, and Peter Boag; copies in possession of the writer.

Digitized by Google

#### RAILWAYS AND NEW SETTLEMENTS



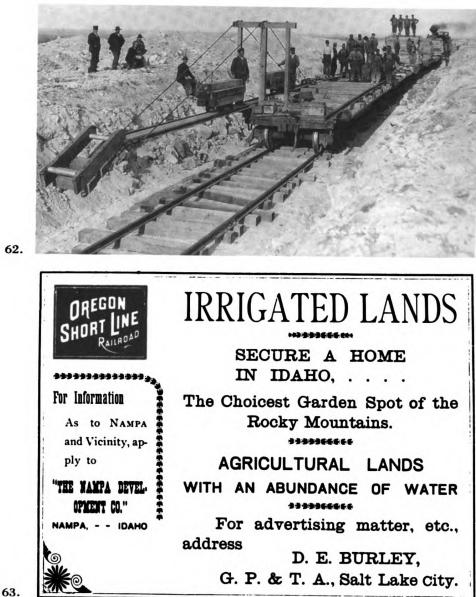
60.

61.

60. Famous Mormon photographer Charles R. Savage took this photo of a Utah and Northern construction train crew working in Portneuf Canyon in 1878. LDS CHURCH ARCHIVES PH 1373.

61. As the Utah and Northern moved north from Franklin to the Montana border, Latter-day Saints settled along its route in southeastern Idaho, especially in the early 1880s. Here are Charles Erastus and Martha Liljenguist with their children and a friend in front of a cabin at Moreland. LDS CHURCH ARCHIVES PH 1228.





62.



62. This Oregon Short Line Railroad crew worked on the Buhl extension in 1906. ISHS 73-221.178.


63. The completion of the Oregon Short Line Railroad in 1884 initiated a campaign to secure settlers along the route. ISHS 6773.57B.



64. This Northern Pacific construction gang was busy near Green Mountain, west of Lake Pend Oreille, in 1885. ISHS 71-204.0.



Digitized by Google





65. A Northern Pacific train crosses a trestle in Idaho. ISHS 66-15.13.

66. Potatoes were a prime export, as illustrated in these wagons from which sacks were loaded into a train near Twin Falls. PHOTO BY CLARENCE BISBEE. ISHS 73-221.18.

Digitized by Google



67.

67. This trainload of potatoes was consigned to Wichita, Kansas, by an Idaho Falls shipper. ISHS 64-109.3.

Digitized by Google

Digitized by Google

### CHAPTER FIFTEEN

# The Lead-Silver Mining Rush of the 1880s

DAHO enjoyed another mining boom in the 1880s and 1890s. This was the product of spectacular new discoveries along the Wood and Coeur d'Alene rivers plus the service provided by the Utah and Northern, Oregon Short Line, and Northern Pacific railroads and their branches, and substantial technological innovation and improved scientific understanding. The new mines, and the rejuvenated old mines, became massive industrial enterprises in which millions of dollars were invested by easterners, British, and Europeans. As sophisticated syndicates took charge, workers responded by organizing unions, calling strikes, and eventually engaging in industrial warfare.<sup>1</sup>

Placer mining continued in the 1870s. Pockets of men with burros, picks and shovels, rockers and long toms, sluices and arrastras, trying to make a strike or trying to make earlier strikes pay off, peppered Idaho's mountains. In 1869 Nathan Smith and "Doc" Wilson found gold at Loon Creek (later named Oro Grande), on the Middle Fork of the Salmon River, and a stam-



Digitized by Google

pede followed. The next year gold was discovered on Caribou Mountain in southeastern Idaho, an area that eventually produced \$1.2 million. A major quartz lode was located at Yankee Fork in the Salmon Mountains in 1876, and the principal mine was named the General Custer—who had met his nemesis just two months earlier on the Little Big Horn. In 1878 finds at Vienna and Sawtooth City on the upper Salmon and at the Black Jack at Silver City sustained the momentum. Idaho was achieving a deserved reputation for its wealth in minerals.

The territory was also contributing to American folklore by the imaginative names given to its mines. Governor James Hawley once made up a list of some of the names. There were names of mothers, sisters, daughters, and sweethearts: Esmeralda, Ruby Jackson, Floreta, Henrietta. Others bore the names of admired men, such as Abe Lincoln, General Joseph A. Lane, Light Horse Harry Lee. Still others carried controversial titles: Southern Confederacy, Rattling Jack, Big Cheat. Some names came from phenomena connected with the discovery: Blazing Star, Silver Cloud, Lone Tree, Stormy Hill, Noonday, Twilight. Many of the titles represented a hope that the mine would live up to its name: Home Ticket, Hidden Treasure, Paymaster, Golden Star.<sup>2</sup>

While continuing the search for gold placers and adding considerable lode-mining of gold and silver using the newly developed technology of the time, Idaho mining also came to include lead, zinc, and copper. In doing so, the territory depended more heavily on professionally trained engineers, metallurgists, chemists, and geologists. With the proximity of railroads and the availability of coal from mines in nearby Wyoming and Utah, smelting and refining of base metals became financially feasible. By 1885 the scale of operations exceeded any previous Idaho records.

Advanced technology and expertise led to more hydraulicking and dredging, in which deeply buried and low-paying grav-

Digitized by Google

els along the Clearwater, in the Salmon Mountains, in the Boise Basin and Owyhee were worked on a grand scale. But no one could have predicted what was in store on the Wood River and Coeur d'Alene.

#### WOOD RIVER MINES

In 1864 Warren Callahan, on his way from Rocky Bar to Montana, discovered galena outcroppings along the Wood River. Returning in 1871-73, he decided silver-lead carbonates were a poor alternative to the free-milling gold he sought. In the summer of 1879, with the Bannock and Sheepeaters no longer a threat and the promised construction of the Oregon Short Line, 3,000 prospectors fanned out from the Rocky Bar, Yankee Fork, Loon Creek, and other locations to comb the gulches and streams in the lower reaches of the Wood River. They found rich veins one to two feet thick, running 40 to 60 percent lead, with silver worth from \$80 to \$150 per ton. By fall, some 230 miners, including David Ketchum, who built the first cabin in the town originally called Leadville and later Ketchum, located claims. With the coming of spring some prospectors rushed in, coming on foot, on horseback, by wagon, and by stagecoach. Camps were founded at Galena, Ketchum, Deer Creek, Warm Springs Creek, Hailey, and Broadford (at first named Jacobs City). Bellevue had two stores, two restaurants, and four saloons as early as 1880. The principal mine, as it turned out, was the Minnie Moore, located at Broadford across the Wood River from Bellevue. The Minnie Moore produced gold, but its principal wealth was in galena (lead-silver) ore. All told, some 2,000 mines were claimed in 1880. Nearly 200 families and 1,000 single men spent the winter of 1880-81 on Wood River, holed up, as one man wrote, "like a bear."<sup>3</sup>

Like the rushes to Pierce, Florence, Idaho City, and Silver City two decades earlier, the Wood River rush produced acute shortages of supplies. Cats (to keep down mice and rats) sold for \$5.00; eggs were \$1.50 a dozen; potatoes, \$8.00 a hundred; flour, \$7.00 a hundred. Sometimes from fifteen to forty deer were killed in a day. No one starved; everyone was counting on the yield of the mines.

In the spring of 1881, hundreds more descended into the region. By the end of April the new town of Hailey (named for John Hailey, who donated the land) had 100 tents and 75 buildings, including five "first class" saloons. Other locations settled in 1881-82 included Muldoon (named for a champion wrestler), which had a peak population of 1,500; Doniphan (named for the Mexican War general), fifteen miles southwest of Hailey, which serviced the Big Camas and Tip Top mines, both of which had stamp mills; Bullion, seven miles west of Hailey, with a population of 700 servicing the Mayflower, Bullion, Jay Gould, May Queen, and Idahoan mines; and Ketchum, with a newspaper, post office, and about 100 businesses. The Philadelphia Mining and Smelting Company near Ketchum had the largest mill in Idaho; it operated until 1893, ran on waterpower from Wood River, and had four tall stacks, electric power, and twenty kilns to feed it with charcoal. By the summer of 1893 there were between 3,500 and 5,000 people on the Wood River, half in towns and the remainder out prospecting.

The branch of the Oregon Short Line reached Hailey in May 1883 and Ketchum by the next year. Wood River was now only fourteen hours from Salt Lake City. The railroad made possible importation of concentrating mills, smelters, tunneling, timbering, shafting, ventilating, and ore hauling. The separation of base metals from gold and silver, as had been developed a few years before in Nevada and Colorado, was now technically possible if the capital were available.

The richness of the finds helped make fortunes. Enos Wall and a partner acquired the Mayflower from its locators for \$25,000 and soon sold it to a Chicago group for \$375,000. The

#### LEAD-SILVER MINING RUSH

discoverer of the Minnie Moore sold his quarter interest for \$10,000; in 1884 a British combine bought it for \$500,000. Ultimately \$8.5 million were taken from this mine. Many Wood River mines were sold to companies in Salt Lake City, Denver, San Francisco, Philadelphia, New York, and London. Among the purchasers of mines in Wood River were George Hearst, noted investor in Nevada, Utah, and Dakota mines and smelters and later U.S. Senator from California; and David Eccles, later Utah's first millionaire, who got his big start by establishing a sawmill operation in Gray's Gulch and supplying lumber to nearby Hailey as well as to other camps in the area. He supplied lumber to the Oregon Short Line as it moved through the Snake River Valley and later profited from the completion of the road by establishing the Oregon Lumber Company, an immensely lucrative enterprise.

Since the ore was principally galena, carrying both lead and silver in paying quantities, it had to be smelted. With no smelter in the district, the first products of the mines were taken by freight teams 170 miles to Kelton and then shipped to Salt Lake City or Denver to be processed. When the Oregon Short Line branch was completed, smelters were built at Bellevue; near Hailey at the mouth of Indian Creek; at Ketchum; at Galena; and across the Little Wood River at Muldoon. Each smelter was provided with twenty or more charcoal kilns for fuel.

Prosperity brought amenities not available in many western communities. The telegraph came with the railroad in 1883. By October, Hailey had a telephone system, the first in Idaho; within a month Hailey, Bellevue, Bullion, and Ketchum were all linked by telephone circuit at a cost of \$8 a month to the householder. Ketchum's Philadelphia Smelter had electric lights in 1882, thanks to Idaho's initial electric plant. Hailey's town waterworks, opened late the next year, were likewise the first in Idaho. At one time Hailey had three daily newspapers.<sup>4</sup>

The mines drew seasoned miners and novices. Most of the Wood River miners were from California, Nevada, and Boise Basin; in addition to "Old Americans," there were Chinese, blacks, Bohemians, Latin Americans, and a number of Utahans, including some Mormons. The Land Office Receiver was Homer Pound, father of poet Ezra Pound, born in October 1885 in Hailey. Carrie Strahorn, who left a marvelous personal history, described Hailey-which replaced Rocky Bar as the county seat of Alturas County in 1882-as "the most orderly mining town imaginable, and its citizens were largely a class superior to those of frontier settlements."5 In an article in Idaho Yesterdays (Summer 1979) Clark Spence, an Idaho-grown historian, has described the recreational patterns: snow-shoeing (and some skiing) in the surrounding hills, sleighing clubs, bicycle riding, the new (to Idaho) game of baseball, cockfights, and social dancing. Ketchum had a silver cornet band, Bellevue a twelve-piece brass band. Hailey had a quartet and a choral association, and Bullion conducted a dancing school. Ketchum had a debating club and literary society, Bellevue a minstrel group and a liar's club. There were churches, lectures, dramas, and circuses. In 1884 5,000 persons jammed Hailey to watch W. W. Cole's Colossal Shows featuring Samson, a five-ton elephant that broke loose from his trainers and nearly wrecked the town.

One incident marred the harmony in Wood River and presaged problems in the Coeur d'Alenes. In 1884 owners of the Minnie Moore tried to cut wages. Freight rates were unfavorable, and the prices of lead and silver were declining. A neighboring property had shut down two weeks before because of the unfavorable cost-price ratio. The company was unsuccessful in obtaining lower freight rates, and low prices for lead and silver continued. The miners resisted and stopped work on July 20, and the company was forced to resume its customary payments. The company made a second attempt to cut wages, prompting

Digitized by Google

another strike on February 4, 1885. Some strikers were arrested for interfering with company attempts to work the mines with strikebreakers, but public sentiment favored the strikers. When the sheriff provided armed guards to help the mines reopen on February 28, there was resistance. A battle raged for two months. Idaho was without a governor at the time; Governor John Nichol Irwin had come to the territory from Iowa in April 1883, became ill while he was on his first inspection trip, and returned to Iowa to recuperate. He later resigned. The acting governor for the period was Edward L. Curtis, the territorial secretary and son of Edward J. Curtis, a California forty-niner who had come to Idaho in the early 1860s, had become territorial secretary in 1869, and was now an elder statesman of Idaho's Republican Party. Young Curtis and General J. S. Brisbin, of the federal army at Fort Boise, went to Bellevue (and Broadford) to put down the strike by force. Although President Grover Cleveland refused their request for martial law, they provided sufficient military protection for the strikebreakers to continue operating the mines. The strike failed, but angry miners, resentful in their defeat, would later spark the bitter Coeur d'Alene mining wars of the 1890s.<sup>6</sup>

Silver and lead made the Wood River towns, but in the late 1880s both declined in value, silver dropping from \$1.50 an ounce in 1880 to \$.59 in 1894 and lead from \$5 per hundred in 1880 to \$3 in 1894. As some of the veins pinched out or were lost, wages were cut and workers drifted on to Coeur d'Alene or elsewhere. By the 1893 depression the Wood River mining region was "deader than a lime fossil."<sup>7</sup> Several of the settlements —Bullion, Galena, Muldoon—had become ghost towns.

### THE COEUR D'ALENE MINES

In the 1850s Captain John Mullan had employed a group of men to build a military road in north Idaho. Some of them were

Digitized by Google

California forty-niners, and they found placer deposits and "likely looking quartz" along the North Fork of the Coeur d'Alene River, but Mullan, determined to complete the road, persuaded his crew to forget the gold. Charles Wilson prospected the Coeur d'Alenes in the 1860s and found "color." News of the strike spread, and one hundred or more miners followed him back, but he was unable to find the site. Another expedition into the area in 1873-74 was led by John Vollmer, a leading merchant in Lewiston, but that group also failed. In November 1878, however, A. J. Prichard, on his way from New Mexico to Fort Sherman (Coeur d'Alene), found quartz lead on a location he called Evolution. He returned to Evolution from the fort in January 1879, erected a cabin, did some sluicing in Prospect Gulch, and earned sufficient money in 1880 to finance work on his lode claim. He panned along the North Fork of the Coeur d'Alene in 1881, most successfully at a site later called Murray. Apparently Prichard wrote friends about his finds, for in the spring of 1882 several prospectors showed up with a demand that he take them with him. Crossing the North Fork, they were successful in finding gold along Prichard Creek, about three-quarters of a mile below Murray.

The news quickly spread. During the winter of 1882–83 Prichard wrote friends less guardedly, and miners rushed to the area in the spring of 1883. Eagle City emerged. The Northern Pacific Railway passed within thirty miles of the region, and its officials now distributed a circular advertising the "very rich" claims along the creeks running into the Coeur d'Alene: "Nuggets have been found which weigh \$50, \$100, \$166, and \$200." They also mentioned the "valuable quartz lode" that Prichard had found. The Coeur d'Alene mines, the circular asserted, "surpass in riches and volume the most fabulous quartz and placers ever discovered, even the famous deposits of Potosi... Although thousands may work them, there will be room for thousands more."<sup>8</sup> Approximately 10,000 people descended on Eagle, Murray, and the North Fork area in 1883, 1884, and 1885. Production ran between \$250,000 to \$500,000 per year.

Adding to the excitement was the discovery of silver-lead ores in the region. On May 2, 1884, John Canton and Almeda Seymour filed on the Tiger claim on Canyon Creek, a tributary to the South Fork of the Coeur d'Alene, at a place later known as Burke. Three days later Scott McDonald and George P. Carter staked the Poorman claim on the same lode on the other side of the canyon. That same month J. G. Hunter filed on the Gold Hunter silver-lead lode about a mile northeast of Mullan. In July the Morning and Evening lode claims were staked by G. S. Good and C. C. A. Earle two miles north of Mullan and two miles south of Burke. Other locations were identified in August 1884, including the Polaris, across the South Fork canyon two miles south of Evolution, by W. B. Heyburn (later U.S. senator) and others. In September, True and Dennis Blake, brothers, staked the Yankee Lode, destined to become the Sunshine Mine.<sup>9</sup>

The best was still to come. In the summer of 1885, as the placer boom was subsiding, carpenter Noah S. Kellogg found himself unemployed. Kellogg secured a grubstake from O. O. Peck, a Murray contractor, and Dr. J. T. Cooper, a physician. The supplies, obtained at Jim Wardner's store near Murray, consisted of seven pounds of bacon, fifteen pounds of flour, eight pounds of beans, four pounds of dried apples, two pounds of coffee, a dollar's worth of sugar, one pair of shoes, and half a dozen location notices altogether worth about \$18.75. Setting out with his burro on August 1, Kellogg prospected in several locations, including Milo Creek. He returned four weeks later, obtained more "stake" from a new set of partners, and returned to Milo Gulch (now Wardner), where he staked out the Bunker Hill and Sullivan claims. The Bunker Hill was named for the Revolutionary War battle; the Sullivan was apparently named

for Kellogg's partner, Cornelius Sullivan, although another partner later claimed it was in honor of heavyweight boxing champion John L. Sullivan. Kellogg and his partners were joined at the site by Jim Wardner, who filed on the waters of Milo Creek and 10,000 miners' inches of the South Fork of the Coeur d'Alene. After litigation, Cooper and Peck obtained a judgment awarding them a 25 percent share of the mines.<sup>10</sup>

Wardner took samples to help conclude an agreement with a San Francisco firm to smelt the ore. He also built a wagon road to the head of navigation, and by December 1885 the first shipment of ore was loaded on the steamer *Coeur d'Alene*, transported by water to the city and by wagon from there to Rathdrum, then loaded on Northern Pacific Railway cars for Portland and thence by steamer to San Francisco. Wardner was able to obtain financial help from Governor S. T. Hauser in Montana, D. C. Corbin in Spokane, and others and erected a concentrating mill at Wardner. Obtaining an option for sale in 1887, Wardner sold the mine, mill, and milling contracts to Simeon G. Reed, pioneer Portland industrialist, for \$650,000. The mine was destined to become the nation's largest lead-silver mine. Milo was renamed Kellogg.<sup>11</sup>

Meanwhile, D. C. Corbin built a branch-line railroad fifteen miles from Hauser Junction on the Northern Pacific to Coeur d'Alene and a narrow-gauge line from the head of navigation at Cataldo to Wardner Junction. The line was pushed eastward to meet the Northern Pacific standard-gauge line at Lookout Summit on the Montana border. Ores were then shipped to Wickes (Helena), Montana, and later to Denver, Omaha, and Tacoma.<sup>12</sup>

The Tiger and Poorman mines also shipped ore to Helena and Denver, some 440 tons weekly in December 1888. Other leadsilver and gold mines as well were producing and paying dividends. Ten lead-silver mines each had mills of at least 100 tons daily capacity, and the Bunker Hill and Poorman had mills of 150 tons daily capacity. The Bunker Hill and Sullivan became

Digitized by Google

north Idaho's most important economic enterprise of the nineteenth century.<sup>13</sup>

Another mine of great importance was the Hercules, discovered by Harry Day and F. H. Harper in 1889. Henry L. Day, father of Harry, had gone from Maine to California in 1854. He engaged in mining for five years, freighted for another three, and then traveled east to the Comstock Lode in Nevada for four years. Moving back to Truckee and Sacramento, California, he worked in freighting, stagecoaching, and supplying lumber to mines and railroads. In 1886 Henry moved to Wardner, founded a general store which he and Harry operated until 1904, and engaged in dairying and cattle raising. Meanwhile, Henry encouraged Harry to prospect. In 1889, when he was twenty-three, Harry Day and his partner Harper located a rich silver-lead vein near Wallace. They did development work during the next few years; Harper sold his interest and Henry became involved. In 1902 the mine began to pay dividends. During the next twenty-three years the gross output was approximately \$75 million, with dividends in excess of \$20 million. Harry's assistant, his younger brother Eugene Day, succeeded Harry as general manager in 1912.

There were other mines of this magnitude in the Coeur d'Alenes in the 1890s and early years of the twentieth century. The Bunker Hill and Sullivan Mine, however, was one of the great mines in the history of western civilization, and certain legends have been popularized about its discovery. Most have given credit to Noah Kellogg's jackass. Here is the story told by Jim Wardner:

Looking across the creek we saw the jack standing upon the side of the hill, and apparently gazing intently across the canyon at some object which attracted his attention. We went up the slope after him, expecting that, as usual, he would give us a hard chase; but he never moved as we approached. His ears were set forward, his eyes were fixed upon some object, and he seemed wholly absorbed. Reaching his side, we were astounded to find the jackass standing upon a great outcropping of mineralized veinmatter and looking in apparent amazement at the marvelous ore-shoot across the canyon, which then, as you now see it, was reflecting the sun's rays like a mirror.<sup>14</sup>

T. A. Rickard, a distinguished mining engineer who repeated this tale, was much amused. Argentiferous galena exposed to the atmosphere, he pointed out, becomes a dull sulphate or carbonate, colored dark red by the oxidation of associated iron pyrite. "The talk of a glittering mass of silvery ore sticking out of the mountain-side so brilliantly as to mesmerize the ass, and others not any wiser, is pure moonshine." What did happen, he thought, was that the donkey, in looking for fodder, strayed through the pine forest above the creek toward the outcrop, near which was an open space covered with bunchgrass.<sup>15</sup>

The Coeur d'Alene mining districts, often referred to simply as the Coeur d'Alenes, inaugurated a new era in Idaho mining a new level of maturity in mine operation and management. Bunker Hill and Sullivan, Tiger, Poorman, and other lead-silver mines employed professionally trained engineers to direct their work, and the Coeur d'Alenes became world leaders in the industry.

Mining engineering in the 1890s and early years of the twentieth century was not as specialized as it has become in recent years, but was already a complex art involving the professions of geologist, surveyor, lawyer, mechanic, chemist, metallurgist, mineralogist, and electrician. The mining engineer located, developed, exposed, measured, and removed ore from the ground; reduced metal from the ore and marketed it; devised intricate machinery; became an expert in mining litigation; and sometimes engaged in corporate promotion and investment.<sup>16</sup> He became a central figure in the production of the silver-lead-zinc ores of the Coeur d'Alenes. He also introduced hydraulicking

and gold dredging in Idaho, as he had done in California and Nevada.

Five mining engineers, in particular, participated in the Coeur d'Alenes, where the great Bunker Hill and Sullivan served as a proving ground for western engineers. When Simeon Reed became owner in 1887 he employed Victor Clement, who had been manager of the Empire Mine in Grass Valley, California. Clement was so busy taking charge of the property, directing the exploration and development, making provision for the extracting, processing, and sale of the ore, arranging for underground and surface transportation, supervising the treatment of the ore, managing the accounts and contracts, and overseeing the large labor force, not to mention the inevitable litigation, that he reported to Reed in 1889: "If I find time enough to take my meals I am doing well."17 Clement tried to keep an eye on the performance of the entire crew, which must have taken some doing. A report on 329 employees of Bunker Hill and Sullivan in the early 1890s showed 84 Americans, 76 Irishmen, 27 Germans, 24 Italians, 23 Swedes, 19 Englishmen, 14 Scots, 12 Finns, 11 Austrians, 8 Norwegians, 7 Frenchmen, 5 Danes, 2 Swiss, and 1 each Spaniard, Portuguese, and Icelander.<sup>18</sup> Engineers often spoke of "ten-day miners" who worked with diligence at one job until they accumulated a stake large enough to take them to another camp.

Clement went to South Africa in 1893 and was succeeded by Frederick W. Bradley, son of a California civil engineer who attended the California School of Mines and had tended several mining properties in Idaho and elsewhere. Bradley had made a reputation in the gold quartz mines of California before his move to the silver ores of Coeur d'Alene. Made president of the company—a position he retained for many years—in 1897, Bradley also remained as manager until 1901, when he appointed Albert Burch. Son of a Methodist minister, Burch went one year to college and then worked on the Chicago, Burlington, and Quincy Railroad as a surveyor. Eventually he became a mine surveyor, a mine operator, and finally manager of the great Bunker Hill and Sullivan. In the early 1890s he was manager of the Bullion Beck and Champion Mine, a silver mine in central Utah. Burch was followed in 1903 by Stanly A. Easton, a University of California graduate, who continued as manager for the next thirty years.

A leading pre-World War I consulting engineer was Gelasio Caetani, an Italian with an English mother. He trained at Columbia, worked for Bunker Hill and Sullivan, and served in an engineering partnership in San Francisco. He left to join the Italian army during World War I (he was the son of the Duke of Sermoneta), became a national hero, returned as Italian ambassador to the United States, and, as Prince Caetani, became an aide of Benito Mussolini and mayor of Rome. Among other things, Caetani designed a concentrating mill built by Bunker Hill and Sullivan in 1909. The feed to the new mill, measured in 1919, assayed 10 percent lead and four ounces of silver per ton; the resulting concentrate was 68 percent lead and twentyfour ounces of silver per ton.<sup>19</sup>

Despite the help of engineers, lawyers, and other professionals, Simeon Reed was so harassed and tormented with suits and personnel problems that he sold the Bunker Hill and Sullivan properties to a group of California and eastern investors headed by the famous mining engineer John Hays Hammond. Ultimately, nearly every Coeur d'Alene silver-lead mine of any stature was bought and developed by corporations. The one insistent holdout was the Hercules Mine.

The year 1892 brought a series of tragic incidents to the Coeur d'Alenes. The miners there had organized in 1886. In 1889 the mine owners had formed a strong Mine Owners Association, of which Fred Bradley of Bunker Hill and Sullivan was the president. Because of low silver and lead prices, a rise in freight rates, and the wish to restore wage levels to the pre-1890

Digitized by Google

#### LEAD-SILVER MINING RUSH

level, mine owners shut down all the major Coeur d'Alene mines on January 16, 1892. The fact that it was winter made it an especially difficult time for the hundreds of miners. The adverse freight-rate increase was rescinded on March 18, but the workers refused to accept a reduction in pay. Mine owners announced that the lockout would continue until June 1. On April 29 a mine in Burke attempted to employ nonunion workers, but the people of the town threw them out. A mine at Wardner decided to employ nonunion workers and sought a federal injunction prohibiting the Wardner union from interfering with the workers. The mine owners recruited a force of fifty-four armed guards in Lewiston, Moscow, and Genesee on May 12. When a trainload of nonunion miners, mostly immigrants, left Missoula on May 14 to work in Burke, the chief guard was promptly arrested by the local court. But other guards concealed their identity, and the mine owners, with the help of their guards, managed to resume operations. By June 1 about 300 nonunion miners were at work; by June 25, about 800. Normally about 4,000 were employed, but at least the mines were able to carry on operations on a reduced scale.

In July 1892 the unemployed union miners decided upon direct action. A large number of armed men congregated at the Gem mine and dynamited a massive but abandoned mill, took the nonunion crew of the adjacent mine captive, and cleared the canyon of nonunion workers. Capturing the mills and concentrators, they threatened to blow them up. The employers, now under duress, agreed to discharge all "scabs." United States troops, called out by President Benjamin Harrison, came from Fort Sherman (at Coeur d'Alene) and from Missoula, and from July 14 to November 18 martial law held sway in the Coeur d'Alenes. Union men suspected of participating in the uprising were confined in a bull-pen—a large outdoor prison. The nonunion workers returned from exile and resumed work. The Mine Owners Association emerged victorious in the "Coeur d'Alene

Original from UNIVERSITY OF MICHIGAN 359

Mining War of 1892," but, as we shall see, it was only a temporary win.<sup>20</sup>

The Coeur d'Alene discoveries of the early 1880s had transformed the thinly populated agricultural area of north Idaho into a region of nationwide industrial importance. The population of north Idaho grew from 7,000 in 1880 to 25,000 in 1890. Shoshone County, where most of the action took place, rose from 469 to 5,382 in the same decade, and the assessed property valuation rose from \$32,000 in 1884 to \$1,608,842 in 1890.<sup>21</sup> As mining expanded to large industrial units, the region underwent an uneasy, strife-torn existence. On the one hand, many miners lived in company towns and depended on company benevolence. On the other hand, the companies in Coeur d'Alene, Silver City, Mackay, and the Seven Devils were forging a new industry, producing base metals and rare and strategic metals that became particularly important during and after World War II, establishing payrolls, buying supplies and services, and diversifying Idaho's economy. New skills and technological understanding were developed that would find updated uses elsewhere in Idaho, in the West, and in the nation. Unfortunately, they also contributed to industrial conflict, which, along with other sources of disagreement and friction, would have to be overcome before statehood could be achieved.

#### CHAPTER FIFTEEN: SOURCES

Most of the Idaho and Northwest histories contain sections on the Wood River and Coeur d'Alene miners' rushes. Specialized treatments include the following:

General. Excellent background is given in "The Latter Days of Mining" in Rodman W. Paul, The Far West and the Great Plains in Transition, 1859–1900 (New York: Harper & Row, 1988), 252–82. Other general sources include Paul, Mining Frontiers of the Far West, 1848–1880, 135–60; Beal and Wells, History of Idaho, 1:571–76;

Generated on 2013-11-19 17:40 GMT / http://hdl.handle.net/2027/mdp.39015032840459

Bolino, The Role of Mining in the Economic Development of Idaho Territory; Rickard, A History of American Mining, 301-40; Greever, Bonanza West: The Story of the Western Mining Rushes, 1848-1900, 272-85; Clark C. Spence, Mining Engineers and the American West: The Lace-Boot Brigade, 1849-1933 (New Haven, Conn.: Yale University Press, 1970); Lingenfelter, The Hardrock Miners, 169-77, 194-218; and Wayne C. Sparling, Southern Idaho Ghost Towns (Caldwell: Caxton Printers, 1989).

Wood River Mines. I have relied heavily on Clark C. Spence, "The Boom of the Wood River Mines," *Idaho Yesterdays* 23 (Summer 1979):3-12, a splendidly researched article that made good use of contemporary local newspapers and mining periodicals. Other treatments of the Wood River mines include: Bancroft, *History of Washington*, *Idaho*, and Montana, 529-33; Hawley, *History of Idaho*, 1:491-92.

Coeur d'Alenes. Richard G. Magnuson, Coeur d'Alene Diary: The First Ten Years of Hardrock Mining in North Idaho (Portland: Metropolitan Press, 1968); D. E. Livingston-Little, "The Bunker Hill and Sullivan: North Idaho's Mining Development from 1885 to 1900," Idaho Yesterdays 7 (Spring 1963):34-43, essentially all of which is published in his book, An Economic History of North Idaho, esp. 81-122; Eugene V. Smalley, "The Great Coeur d'Alene Stampede of 1884," Idaho Yesterdays 11 (Fall 1967):2-10; Richard H. Peterson, "Simeon Gannett Reed and the Bunker Hill and Sullivan: The Frustrations of a Mining Investor," Idaho Yesterdays 23 (Fall 1979):2-8; John Fahey, The Days of the Hercules (Moscow: University Press of Idaho, 1978); Fahey, The Ballyhoo Bonanza; Fahey, Inland Empire: D. C. Corbin and Spokane; Wolle, The Bonanza Trail, 247-57; and Wendell Brainard, Golden History Tales from Idaho's Coeur d'Alene Mining District (Wallace: Crow's Printing, 1990).


Books and articles that discuss the labor unrest, the unions, and the social costs of the Coeur d'Alene and other Idaho mines and industrial disputes include: John Fahey, "Ed Boyce and the Western Federation of Miners," *Idaho Yesterdays* 25 (Fall 1981):18-30; Vernon Jensen, *Heritage of Conflict: Labor Relations in the Nonferrous Metals Industry up to 1930* (Ithaca, N.Y.: Cornell University Press,



Digitized by Google

1950); May Arkwright Hutton, The Coeur d'Alenes: A Tale of the Modern Inquisition in Idaho (Denver: Privately published, 1900); Robert Wayne Smith, The Coeur d'Alene Mining War of 1892: A Case Study of an Industrial Dispute (Corvallis: Oregon State College, 1961); Stanley S. Phipps, From Bull Pen to Bargaining Table: The Tumultous Struggle of the Coeur d'Alenes Miners for the Right to Organize, 1887-1942 (New York: Garland Publishing, 1988); Carlos Schwantes, "The History of Pacific Northwest Labor History," Idaho Yesterdays 28 (Winter 1985):23-35; Carlos A. Schwantes, "Patterns of Radicalism on the Wageworkers' Frontier," Idaho Yesterdays 30 (Fall 1986):25-30; Richard J. Bonney, "The Pullman Strike of 1894: Pocatello Perspective," Idaho Yesterdays 24 (Fall 1980):23-28; Carlos A. Schwantes, "Law and Disorder: The Suppression of Coxey's Army in Idaho," Idaho Yesterdays 25 (Summer 1981):10-15; John A. Simpson, "Weldon Heyburn and the Image of the Bloody Shirt," Idaho Yesterdays 24 (Winter 1981):20-28; Joseph R. Conlin, "The Haywood Case: An Enduring Riddle," Pacific Northwest Quarterly 59 (1968):23-32; W. Earl Greenough, First 100 Years of the Coeur d'Alene Mining Region, 1846-1946 (Spokane: Hill, 1948); Robert Wayne Smith, "History of Placer and Quartz Gold Mining in the Coeur d'Alene District" (M.A. thesis, University of Idaho, 1932); and Thomas A. Rickard, The Bunker Hill Enterprise (San Francisco: The Mining and Scientific Press, 1920).


Digitized by Google



69.

68. The new Apache Mill in Bullion Gulch near Hailey was built during the Wood River mining rush of the early 1880s. ISHS 63-160.251.

69. Here are the first Bunker Hill and Sullivan bunkhouse and crew at the upper works in 1885. ISHS 79-92.141.




71.

70. Miners' life in the 1880s is depicted in this bunkhouse scene in the Coeur d'Alenes. ISHS 79-92.3.

71. This photo of a group of miners at the entrance of the Mother Lode near Murray was taken about 1885. UIL 8-X993.



Original from



72. As mining and milling expanded in the early years of the twentieth century, substantial communities were built. Here is Burke in 1907. UIL 8-X313A.

72.

Digitized by Google

Generated on 2013-11-19 17:40 GMT / http://hdl.handle.net/2027/mdp.39015032840459 Creative Commons Attribution-NonCommercial-ShareAlike / http://www.hathitrust.org/access\_use#cc-by-nc-sa

Digitized by Google

Original from UNIVERSITY OF MICHIGAN

\_.

### CHAPTER SIXTEEN

## Sectional and Factional Contention

DAHO Territory was Democratic country. In the 1872 elections the candidates for delegate to Congress were John Hailey, Democrat, and Joseph W. Huston, Republican. There were two major issues, both sectional in origin, both related to Idaho's extraordinary—even arbitrary—geography. One was a demand for annexation of north Idaho to Washington; the other was agitation against the Mormons of southeastern Idaho. Both resulted from the boundaries Congress had given to Idaho: the first attempted to correct the unsatisfactory line that had been selected at Olympia's request to separate Washington from Idaho, and the second came from the expansion of settlement from Utah beyond the Forty-Second Parallel, a boundary established arbitrarily in 1819 as a line to separate Spanish claims from those of the United States and continued as the border separating Utah and Idaho.<sup>1</sup>

North Idaho had worked patiently for boundary reform for several years. The annexation of Idaho's panhandle to Washing-

367

Digitized by Google

ton and establishment of the capital at Walla Walla would, it was argued, satisfy the sectional interests of eastern Washington as well as north Idaho.

As for southeastern Idaho, the Mormons had not fully recognized their presence in Idaho until the official certification of the boundary on February 15, 1872. When Idaho Territory had created Oneida County in January 1864, an anti-Mormon group in Soda Springs and a mixture of Mormons, apostates, Josephites, and non-Mormons in Malad participated in organizing the county, whereas the other border communities had considered themselves part of Utah. The non-Mormon stockraisers did not want Mormon settlements on their public domain grazing land in Gentile Valley (named because of the absence of Mormons) on the bend of the upper Bear River, about thirty miles northeast of Oxford in Cache Valley and twenty miles southwest of Soda Springs. But, despite the efforts of stockmen to drive them out at the point of a pistol, the Mormons' settlement began in 1869.<sup>2</sup>

Huston, a Boise lawyer, supported annexation, but Hailey, a stage-line operator, mirrored the opinion of most southern Idahoans by opposing it. Huston had difficulty obtaining support among the Mormons, who represented a solid vote bloc for Hailey (who, of course, was not a Mormon or even sympathetic). But the Republican Party that nominated Abraham Lincoln in 1860 had declared itself unalterably opposed to "the twin evils of barbarism"-slavery and polygamy-and passed in 1862 the Morrill Act that disincorporated the Mormon Church, declared its property subject to confiscation, and placed heavy fines on its leaders, nearly all of whom had married plural wives. For this reason, and because some Democratic leaders had defended them, the Mormons were Democrats. Ulysses Grant, who led the G.O.P. ticket, was identified with Radical anti-Mormonism as well as with the Radical Reconstruction of the South. Clearly, Huston could not repudiate the actions of

#### CONTENTION

Grant's Radical anti-Mormon appointees in Salt Lake City, so Hailey, a popular figure since the territory was created, was easily elected.

The newly elected, predominantly Democratic Idaho legislature now included Mormons. Bishop Lorenzo Hill Hatch of Franklin was elected from Oneida County and was elected temporary speaker of the House. A Mormon associate of Hatch, Alexander Stalker, also of Franklin, served as chaplain.

Since Republican Party leaders decided that it was useless to appeal for Mormon votes, their tactic after the 1872 election was to discredit the Mormons in such a way that the majority of Idaho voters would vote against Democrats because, it was asserted, they would cater to the Mormons. Thus began a crusade against the Mormons and their influence in Idaho territorial politics. For north Idahoans, boundary readjustment continued to control their elections; but the two issues came to be interconnected. Southern Idahoans asserted that the non-Mormon voters in the north must remain in the territory to keep the Mormons from outvoting the "Gentiles." Likewise north Idahoans must keep down the Mormons because most of the Saints were opposed to annexation.

The two issues figured prominently in every Idaho election until statehood in 1890. Although John Hailey did not run in 1874, his replacement as Democratic candidate was Stephen S. Fenn, the promoter of a new Columbia Territory that would include the north and who also had undivided Mormon support. The Republicans were divided, but Grant's presidential appointee as governor, Thomas W. Bennett, with the support of Idaho Grangers (farmer-members of the secret Patrons of Husbandry) and the anti-Mormons, ran against Fenn. Because he had opposed annexation, Bennett did not do well in north Idaho, and he lost the closely contested election to Fenn. As governor, however, Bennett was in control of the official canvass of the returns. He discarded the votes of three counties because they



were submitted on the wrong sheets of paper, and he had 246 of Fenn's Mormon votes from Oneida thrown out illegally because of spelling mistakes. By this strategem he was able to certify his election. He served more than half the term before the Congress declared Fenn elected and seated in late 1874.

In 1876 the Republicans ran John Clark of Lewiston, a north Idahoan opposed to annexation if only because he thought it useless to try. He was, however, sufficiently anti-Mormon to attract many southern Idaho votes. Again, Fenn won primarily because of the solid support of the Mormons. Fenn served four years, or a little less because of the Bennett episode. His replacement in 1878 was George Ainslie, also a Democrat, with similar support and backing. Ainslie also served four years.

The 1882 election signified a sharp turn in the tactics and success of Idaho's Republican Party. Ainslie was replaced by Republican Theodore Frelinghuysen Singiser. A federal appointee from Pennsylvania, Singiser had been Receiver of the General Land Office in Oxford, Idaho, and had then risen to become secretary of the territory. That Singiser was able to establish Republican supremacy for the first time in twenty years and do so in a traditionally Democratic territory in a Democratic election year nationally—made his victory remarkable. The feat was all the more important because it was a first step in making possible Idaho's admission as a state, which probably could not have happened if Idaho had not been Republican.

The conversion of Idaho voters to Republicanism is explained by three factors. First, the construction of the Utah and Northern and Oregon Short Line railroads across southern Idaho brought in hundreds of settlers from the Republican Midwest. Second, the rapid growth of the Wood River Mining District, together with the smaller rushes to Lemhi and Custer county mines in south-central Idaho, brought additional residents. Third, Singiser was able to forge a political coalition that included anti-Mormons in southeastern Idaho, annexationists of

#### CONTENTION

north Idaho, and federal officials (sometimes called the Boise Ring) in Boise. The anti-Mormon movement drew strength from the national offensive against Mormon (i.e., Democratic) political influence. The passage of the Edmunds Anti-Polygamy Act of March 22, 1882, disfranchised polygamists, provided heavy penalties, and stimulated a drive against Mormon leaders throughout Idaho, Utah, and Arizona. The nationwide wave of indignation against the Mormons also swept through Idaho.

Idaho's governor at the time of the 1882 campaign was John B. Neil, a native of Ohio who had been private secretary to Rutherford B. Hayes when the latter was governor of Ohio. Neil, who had served as Receiver of the General Land Office in Salt Lake City and had been part of the Radical Utah anti-Mormon Ring, was appointed Idaho governor in 1880. As President Hayes expected, Neil did his best to inflame the non-Mormon majority of Idahoans against the minority of Latter-day Saints. Neil lasted only until 1883, however, when John N. Irwin replaced him. A resident of Iowa, Irwin lasted only a few months because of ill health; he was replaced early in 1884 by William M. Bunn, an urbane machine politician from Philadelphia, who joined readily in the anti-Mormon crusade now headed by United States Marshal Fred T. Dubois.

Dubois was a native of Springfield, Illinois, where his father had been an intimate friend of Abraham Lincoln for more than thirty years. An 1872 Yale graduate, Dubois came to Idaho in 1880 and became territorial marshal two years later. When the Edmunds Act of 1882 imposed stiff penalties for plural marriage, Dubois found it difficult to obtain convictions in Mormon communities. He became active in county and territorial politics to insure the election of anti-Mormons to local office.

In the 1884 elections popular John Hailey was once more the Democratic candidate for delegate and was elected. Dubois meanwhile concentrated on the territorial election, insuring Radical Republican dominance by securing election of reliably anti-Mormon county officers and legislators. He was charged with having done so fraudulently, but the indictments were never investigated. Anti-Mormons now held the whip hand in both houses of the legislature.

Dubois, not a member of the legislature, worked through Harvey Walker "Kentucky" Smith of Malad, who drafted the harshest anti-Mormon legislation ever enacted. The three acts prevented Mormons from holding county offices, barred them from voting in general elections, and carved a new anti-Mormon county out of the northern four-fifths of Oneida, isolating the Oneida Mormons. The new county was named Bingham. On December 22, 1884, both houses of the legislature passed the act forbidding Mormons from voting and holding county office by means of a test oath. The act declared that members of any organization that "teaches, advises, or encourages the practice of bigamy or polygamy or any other crime" resulting from or arising from the faith or practice of such order was prohibited from voting or holding office. The organization Kentucky Smith had in mind was, of course, the Mormon Church.

Governor Bunn had no difficulty in signing the act creating the new county and requiring the test oath for county officers. But the act that denied voting privileges he considered unconstitutional and unduly strong. Passed by a two-thirds majority of the legislature, the bill arrived on Governor Bunn's desk on February 3, 1885, one day before the session closed. Bargaining for votes for other critical bills, the governor guaranteed three Mormon members of the legislature that he would veto the test oath. After making that guarantee and getting his bills passed, he then proceeded, on the same day, to violate the guarantee by signing the test oath bill and returning it to the legislature commending its members for their "wisdom and broad Americanism in enacting this legislation." For the next eight years, members of Idaho's largest religious denomination were unable to vote, hold office, or even serve on a jury.<sup>3</sup>

In the months that followed, Dubois was out hunting for Mormons to put in jail. He and his associates went one step beyond the legislature in barring Mormons from jury service, whether for polygamy cases or otherwise. Polygamy was a side issue, Dubois admitted; what he and his coterie were aiming at was the elimination of Mormon (Democratic) influence on civil government. Local Mormons leaders, as one might have predicted, went into hiding, as did Mormon county officers. The Mormons developed an underground espionage network so that word of the approach of deputies "got around" and the hunted persons vanished. Some men were, of course, rounded up for trial. They stood no chance of acquittal because the Dubois juries convicted anyone on a polygamy charge regardless of evidence. Idaho's territorial prison overflowed.<sup>4</sup>

An unrelated but contemporaneous crusade was launched against Idaho's Chinese residents, whose lot was in many ways parallel to that of the Indians. The Chinese had taken over most of Idaho's placer mining in the late 1860s and had contributed to the territory's economy when it was on the decline in the 1870s. In the fall of 1885 a hatchet murder occurred in Pierce City, where a large population of Chinese had replaced white miners who had abandoned their mines. Two mercantile firms competed for business in the town, one owned by D. M. Fraser, a long-time resident, and the other by the Chinese firm of Lee Kee Nam and Company. When Fraser's body was found, shot and "terribly chopped to pieces in his own store," suspicions fell on Lee Kee Nam. A white vigilance committee seized Lee, his partner, and three other Chinese-a barber, a gambler, and "a parasite of one of the Chinese prostitutes of the camp." The vigilantes were satisfied that the five were guilty. When the local deputy and his small posse rode out of town with the prisoners to take them to the county seat in Murray, they were intercepted by a lynching party that improvised a gallows and hung the Chinese from a pole lashed to two pine trees. A subsequent

Creative Commons Attribution-NonCommercial-ShareAlike / http://www.hathitrust.org/access\_use#cc-by-nc-sa

Digitized by Google

investigation by Governor Edward A. Stevenson determined only that the action taken by local citizens seemed appropriate to them and that the Chinese hanged were probably the ones who committed the murder.<sup>5</sup>

Other anti-Chinese agitation and riots had swept the western United States in 1885–86, with ugly incidents in Rock Springs, Wyoming, and Seattle. A standard western slogan was "The Chinese must go." To preclude any further violent action in Idaho, Governor Stevenson issued a proclamation expressing the hope that Congress would deliver Idaho from the presence of Chinese, but it also instructed law officers "to use every precaution to prevent all riotous demonstrations." Although the Boise Anti-Chinese League and similar groups in other towns set May 1, 1886, as the deadline for Chinese to leave the territory, the governor's warning seemed sufficient. There were no armed demonstrations against the Chinese, and most of Idaho's Chinese remained, at least for a while. The Pierce City incident demonstrated that "both racial intolerance and the violation of basic legal rights were sustained... by the democratic creed of local self government."6

The principal political question confronting Idahoans was whether Congress would vote to correct the injurious, absurd boundary that had handicapped north Idaho and eastern Washington for two decades. North Idahoans were nearly unanimous in preferring union with Washington until the mineral discoveries in the Coeur d'Alenes. Hundreds of miners had flocked to the area from Montana, and they preferred annexation of the region to Montana because they thought Montana was more friendly to miners. Nevertheless, after an 1884 bill providing annexation to Washington passed the U.S. House of Representatives, a flood of petitions from southern Idaho protesting against annexation went to the Senate. In Coeur d'Alene, a petition of Montana miners recommended that north Idaho be divided between Washington and Montana; if that were not possible, its signers would prefer staying in Idaho to joining Washington. An answering petition of Palouse farmers and pro-Washington miners retorted that they would choose Idaho over Montana. Unable to satisfy the competing demands, the Senate committee—dominated by Republicans—delayed action on the annexation bill.

In the next territorial election in 1886, Fred T. Dubois and his Republican associates were successful in defeating John Hailey. Idaho had become a Republican territory, partly because of the support of anti-Mormons who had previously voted Democratic. Idaho's switch from Democratic to Republican and to anti-Mormon control in 1882 was thus confirmed in 1886, and this in turn finally made possible the Idaho admission movement of 1890.

Credit for arousing the "Save Idaho" forces in the Gem State must be given to Senator William M. Stewart of Nevada. Nevada had been made a state at the height of its mining boom in 1864. Now it was losing population and wealth and faced an uncertain future. Stewart's proposal, made in 1886, was that the capital of Nevada should be removed to Winnemucca, a Boise-Winnemucca railway should be constructed, and Idaho should be divided between Washington and Nevada. Southern Idaho was not receptive. Boise, in particular, had no intention of giving up capital city status, with its bevy of well-paid territorial officials. The indignation was sufficient that the territorial Legislative Council, on December 21, 1886, approved a memorial declaring that all sections of Idaho Territory, both north and south, resented any division of the territory. On January 8, 1887, both Idaho houses joined in a legislative admonition against division.

The Nevada legislature, however, heartily approved Senator Stewart's proposal, and he went to Washington in February 1887 to present the proposal to Congress. He was able, as a first step, to induce the Senate Committee on Territories to resurrect the House-approved act to annex north Idaho to Washington. The next step was the annexation of southern Idaho to Nevada. The Senate committee reported favorably, the bill was passed by the Senate on March 1, the House concurred with the amendments on March 2, and the bill went to President Grover Cleveland. The long-oppressed inhabitants of Lewiston, wrote historian Merle Wells, wept premature tears of joy over their deliverance from the leeches of southern Idaho.<sup>7</sup>

Governor Stevenson, an Idaho pioneer of 1863, long-time member of the legislature, speaker of the House, Boise County Commissioner, and miner and farmer in Payette Valley, could not sit idly by and see the territory dismantled. So on March 3, 1887, he telegraphed President Cleveland asking for a leave of absence allowing him to rush to Washington to explain why the territory ought not to be divided. Cleveland responded that if Stevenson would stay home the bill would not be signed. The next Congress could reconsider the matter. The unsigned bill rested with the president for two days. When Congress adjourned on March 4, Cleveland declared that he did not believe in signing bills after Congress adjourned, and Idaho had a temporary reprieve. Alonzo Leland, leader of the annexation movement, was despondent: "Here endeth another chapter in the wrongs inflicted upon North Idaho at the instance of the Boise ring."8

It seemed certain that the annexation bill would pass both houses of the next Congress, but Stevenson and Dubois were not willing to give up. Dubois traveled the territory soliciting support; he also contacted other western senators, some of whom held mining interests in Idaho. He developed a formidable lineup of sentiment against Stewart's proposal. Stevenson journeyed to Washington, D.C., where, as a Democrat, he worked effectively with the Democratic House of Representatives. He carried with him former delegate John Hailey's declaration that nine-tenths of the people of Idaho objected to territorial division. The House Committee on Territories did agree to a Washington-north Idaho admission bill but coupled it with a provision for the acceptance of some Democratic territories (Arizona, for instance)—something they knew the Republican Senate would never approve. When the showdown came on February 29, 1888, the House committee voted unanimously against the bill. Idaho, ungainly as it appeared, was saved from dismemberment.<sup>9</sup>

Not that sectional conflicts disappeared. Before the different geographical interests could be united in a request for statehood, north Idaho had to be placated, the Mormons had to be stifled so as not to endanger Republican control, and other regional interests had to be satisfied.

The concession to north Idaho was an agreement to locate the university there. No one would expect the university to be located in a region about to be annexed to Washington or Montana. Without such an agreement, north Idaho's agitation for removal might continue. In 1887 the legislature had passed a bill to locate the university in Eagle Rock, but Governor Stevenson reluctantly vetoed the measure because of defects in the drafting. By 1889 a political coalition had bolstered the prospect of the north remaining in Idaho so that a northern city could be considered for the university.

In December 1888 Willis Sweet, a thirty-two-year-old Vermont-born attorney and delegate to the Idaho legislature, met in Moscow with Henry Dernham and William Kaufman, merchants, and M. J. Shields, an implement dealer. Sweet had resided in Moscow only seven years, but he had campaigned for Dubois for Congressional delegate and garnered him enough votes in the north to defeat Hailey. Anxious for Moscow to obtain the university, Shields, Dernham, and Kaufman each gave \$100 to Sweet to help pay expenses for a "campaign." Also working for Moscow was John Warren Brigham, a thirty-yearold Genesee homesteader and representative of the Latah-Nez Perce legislative district. In Boise, Sweet dictated Council Bill No. 20, which provided that the University of Idaho be located at Moscow, that the instruction be neither sectarian in religion nor partisan in politics, that the institution be coeducational, that no tuition be charged for any resident of the territory or state, and that \$15,000 be appropriated for site purchase, planning costs, and expenses of the Board of Regents. When Brigham introduced the bill on January 10, 1889, there was virtually no opposition. In commending the bill to the House, H. H. Clay, chairman of the Committee on Territorial Affairs, said:

That the location of the University of Idaho, at the place therein named, is desirable and appropriate, (1) because it is accessible by rail from all points in Idaho that have railway communication with any portion of the country, (2) because it is the center of one of the richest and most populous agricultural sections in the entire Northwest, and is surrounded by a healthy moral atmosphere, and in a community, the wealth of which rests upon a foundation that can not be shaken by the vicissitudes of booms, excitement or speculation. (3) It would be recognized as an olive branch in the interest of peace and good-will extended by one section of the Territory to another, between which there has been long and bitter contention, and in the place of discord and threats of disunion, would unite the sections in the march of progress and improvement for the entire Territory, and a speedy admission into the sovereignty of States....(4) It would be one of the most powerful agents in the field in the great contest now in progress in the Northwest between rival states for desirable immigration.<sup>10</sup>

On January 29, 1889, the "olive branch" bill passed both houses, and on the following day it was signed by Governor Stevenson. When Sweet returned to Moscow, he stopped to see Dernham and Kaufman. One of them walked over to the safe, withdrew Sweet's note for \$100, and tore it into pieces. "You earned the \$100," he said.

One other section would, or might, deplore the Idaho admission movement: the Mormon communities in southeastern Idaho. They represented approximately one-fourth of the territory's population. Those working for statehood, or at least all the leaders, were Radical Republican anti-Mormons or anti-Mormon Democrats. The Mormons would have been foolish to want an anti-Mormon territory to become an anti-Mormon state. But they could not effectively oppose Idaho admission if they could not vote. If they should regain the franchise, they would probably vote Democratic, which would disqualify Idaho for admission in 1890 by the Republican Congress—at least according to Fred Dubois' analysis.

Idaho Mormons decided in 1888 that the Latter-day Saints who did not believe in polygamy and who did not practice it (the overwhelming majority of Mormons) ought to subscribe to the test oath and vote if they wished. Richard Z. Johnson, Idaho's Democratic attorney general, concurred. Enough Saints were willing to vote in 1888 to restore Mormon control in Bear Lake County. However, control over registration of voters in most counties was in the hands of radical anti-Mormons who disregarded the opinion of the attorney general. So determined were the anti-Mormons to preserve the test oath as a weapon to exclude Mormons from voting against them that they refused to accept any declaration against polygamy as qualifying Mormons for the franchise.

Some Mormon voters came up with a drastic solution: they would resign their church affiliation, vote, and then be restored to membership later. When Dubois's officials observed these actions, they forced the seceders to declare under penalty of perjury that they would not rejoin the church after voting. In some places, like Preston, seceders were not allowed to vote. Mormon leaders doubted the constitutionality of forbidding people to cease being members of the Mormon Church. Determined to exclude Mormons from the polls, the Idaho legislature in January 1889 passed a retroactive act under which anyone who had been a Mormon January 1, 1888, would be excluded from voting, holding office, or serving on a jury. Governor Stevenson signed the measure.

Added to the influx of miners and ranchers, enough Mormon farmers had settled in Idaho to enable the territory to qualify for statehood, and they had been rendered politically voiceless so as to remove any possibility that they would be a threat to the Republican Congress. Idaho was now a serious contender for statehood. At this critical moment in her history, we will pause to review the landmarks and lives of Idahoans during the territorial period.

#### CHAPTER SIXTEEN: SOURCES

Excellent treatments of the material in this chapter are given in Beal and Wells, *History of Idaho*, 1:440-54, 480-93, 553-70, and 2:58-96. Most of the other histories of Idaho and the Pacific Northwest have briefer treatments.

Specialized book treatments of the topics in this chapter include Limbaugh, Rocky Mountain Carpetbaggers; Fred T. Dubois, The Making of a State, edited by Louis J. Clements (Rexburg: Eastern Idaho Publishing Company, 1971); Dennis C. Colson, Idaho's Constitution: The Tie That Binds (Moscow: University of Idaho Press, 1991); and Merle W. Wells, Anti-Mormonism in Idaho, 1872–92 (Provo, Utah: Brigham Young University Press, 1978).


Good articles on boundary problems and the annexation movement are Merle W. Wells, "Politics in the Panhandle: Opposition to the Admission of Washington and North Idaho, 1886–1888," *Pacific Northwest Quarterly* 46 (July 1955):79–89; and Wells, "Idaho's Season of Political Distress: An Unusual Path to Statehood," *Montana*, *The Magazine of Western History* 37 (Autumn 1987):58–67.

Helpful articles on the status of the Mormons include: E. Leo Lyman, "A Mormon Transition in Idaho Politics," *Idaho Yesterdays*  20 (Winter 1977):2-11, 24-29; Michael E. Christensen, "Footnote to History: Charles W. Nibley and the Idaho Test Oath," *Idaho Yesterdays* 22 (Fall 1978):19-20; Merle W. Wells, "Law in the Service of Politics: Anti-Mormonism in Idaho Territory," *Idaho Yesterdays* 25 (Spring 1981):33-43; A. J. Simmonds, "Idaho's Last Colony: Northern Cache Valley under the Test Oath, 1872-1896," *Idaho Yesterdays* 32 (Summer 1988):2-14; Merle W. Wells, "The Idaho Anti-Mormon Test Oath, 1884-1892," *Pacific Historical Review* 24 (August 1955):235-52; Wells, "Unexpected Allies: Fred T. Dubois and the Mormons in 1916," *Idaho Yesterdays* 35 (Fall 1991), 27-33; and Grenville H. Gibbs, "Mormonism in Idaho Politics, 1880-1890," *Utah Historical Quarterly* 21 (October 1953):285-305.

The anti-Chinese crusade is covered in Beal and Wells, *History* of Idaho, 1:577-80; Kenneth Owens, "Pierce City Incident, 1885-1886," Idaho Yesterdays 3 (Fall 1959):8-13; and Fern C. Trull, "The History of the Chinese in Idaho from 1864 to 1910" (M.A. thesis, University of Oregon, 1946).

Digitized by Google

#### HISTORY OF IDAHO



73.



74.

75.

73. Fred T. Dubois, later a United States senator, was leader of the Idaho anti-Mormon crusade of the 1880s. ISHS 83-15.2.

74. Governor of Idaho, 1885–89, was Edward A. Stevenson. ISHS 46–B(2).

75. North Idaho's support of Idaho's application for statehood was strengthened by the agency of Willis Sweet in securing the Moscow location for the state university. Sweet was a regent of the university, 1889–93. UIL 3–9B.



## CONTENTION



76. The "new" Administration Building of the University of Idaho opened in 1909 and continues to be a focus for campus activity. ISHS 69-4.145D.



Generated on 2013-11-19 17:40 GMT / http://hdl.handle.net/2027/mdp.39015032840459 Creative Commons Attribution-NonCommercial-ShareAlike / http://www.hathitrust.org/access\_use#cc-by-nc-sa

Digitized by Google

# CHAPTER SEVENTEEN

# Idaho's Nineteenth-Century Towns and Villages

INETEENTH-CENTURY Idaho was a territory of small towns and settlements situated in the midst of an array of scattered farms, ranches, mines, and mills. There were river towns, prairie towns, and mountain towns; mining towns, lumber towns, railroad towns, and college towns; ethnic towns, Indian reservations, and Mormon villages. Each had a unique identity, with natural and man-made landmarks that shaped the lives of those who lived and worked there. Each was a "hometown," with a camaraderie of spirit and a solidarity that selfconsciously pursued growth and recognition. Had the territory been without these concentrations of population, however small, centrifugal forces might have prevented the achievement of community, of the sense of belonging, that was so important to the territory's consolidation of interests and responsibilities.

People in the localities shared common experiences and developed allegiances; they acquired outlooks and attitudes; and they were subjected to institutions, forces, and personalities

385

Digitized by Google

that shaped their private and public lives: churches, schools, homes, doctors, lawyers, newspapers, and community festivals. Superimposed on the natural setting, whether in a forest glen, on a mountainside, in an irrigated valley, or at the location of a riverboat landing or ferry, the man-made architecture added to the visual image. Buildings, whether imposing or pretentious, rustic or plain, were not only places of work and worship, learning and leisure, but they also provided reference points for remembered events, people, times, and emotions.<sup>1</sup>

#### TOWN AND COUNTRY

The most typical living arrangement in territorial Idaho was a symbiotic town-and-country relationship that was well equipped to meet the needs of early residents. Town dwellers milled the grain; separated cream from the milk; maintained a slaughterhouse to provide the meat; conducted schools; held dances and religious services; erected a watertank and operated a water system; and, while making staples available, offered a market for the farmers' (or housewives') eggs, livestock and poultry, fruits and vegetables. Outlying farmers were part of the town and the town depended on the country for food, feed, "business," and labor.

Most towns began with a store. Silver City in 1864–65 offers an excellent example of an emerging community. The Silver City Meat Market promoted beef, mutton, veal, sausage, and head cheese. The general store of DuRell and Moore listed for sale lard and bacon, dry goods, dress goods, groceries, glass and queensware, liquors, flour, butter, cheese, dried fruits, paints and oils, window glass, hardware, tinware, stoves and irons, mining tools, blasting powder, fuse and steel, quicksilver, and miners' outfits.<sup>2</sup>

Retailer and wholesaler Fred Burnzell, of Ruby City, duplicated his competitors' lists and added "caps, smoking and chewing tobacco, crockery, and carpenters tools." Merchants like J. M. Pearlman also offered horseshoes, nails, butter and cheese, wallpaper, carpets and matting, patent medicines, wheelbarrows, bailing ropes, clocks, large cables, nitric and sulfuric acids, machinery oils, whips, and whiskey.

Some merchants dealt in stoves, tin, copper, and iron sheet ware and offered "repairing done with neatness and dispatch." Drugstores typically listed drugs, medicines, chemicals, perfumery and toilet articles, paints, oils, putty, varnishes, brushes, chewing and smoking tobacco, blank books, stationery, and writing ink. They prided themselves on "Physicians prescriptions accurately compounded."

There were shops for books, stationery, and fancy articles. Photographers advertised "Views taken to order" with the qualification "No Likee, no takee, John," which no doubt played to the abundance of Chinese swarming the gold fields.

Silver City Restaurant offered board at \$14 a week and meals for \$1 each. They required payment "Invariably in advance." Peaches, apples, and grapes were freighted in from California and melons, cabbages, and turnips sold for 12.5 cents per pound.

Professions provided a wide stretch of services. A town usually had several attorneys, a couple of doctors, a justice of the peace who doubled as a notary public, and a Miners Provision Friend who was essentially a grubstaker.

Ruby City (adjacent to Silver City) at its mining peak saw a great deal of money pass through quickly. The assayer recorded \$15,000 worth of bullion in eight days and his revenues for those eight days of work totaled more than \$100. Wells Fargo recorded on August 22, 1865, after one month of operation, that it "had shipped two hundred five pounds of bullion valued at \$14,371 and gold dust and bars to the amount of \$13,373."<sup>3</sup>

Other towns might have different emphases, but there was a great deal of similarity too, as all shared in the goods and services, the fads and fashions of the period. In each town, life was largely shaped by its churches, schools, homes, educated professionals, and newspapers.

CHURCHES. At first, Idaho's frontier was not particularly religious, perhaps because of the predominance of men. Yet there were churches, their members were supportive and devout, and where preachers were not available lay members took charge. Even miners brought their Bibles with them. Churches maintained graveyards, performed marriages, sometimes furnished midwives, and usually conducted a Sunday School that was sometimes the only school. Roman Catholicism was, of course, the predominant faith of the French-Canadian trappers, many Christian Indians, German farming communities, Irish railroad workers, and Hispanics from the Southwest. Many Idaho communities had Catholic schools, hospitals, and fraternal orders.

The principal Protestant denominations were Lutheran, Presbyterian, Methodist, and Baptist, but there were also German Reformed and Dutch Reformed, Disciples of Christ, and Episcopalians. Some church people were leaders in the temperance movement, others opposed dancing and gambling, and visiting preachers held occasional revivals. Nearly every congregation established or supported schools. On weekdays most congregations held prayer meetings, choir practice, and dinners and socials to raise money. Most Idaho towns had only two or three Protestant churches and, with few exceptions, all denominations agreed to work together in their common interest. All church groups agreed on a moral code based on the Ten Commandments and the Sermon on the Mount.<sup>4</sup>

Although Idaho City had a sizable Jewish community during its peak, most of its members soon moved to Boise. Boise had its own Jewish cemetery as early as 1869. Jewish businesses there closed for Jewish holidays, such as the Day of Atonement, but no synagogues were built in Idaho until after statehood.

Typical of the influence that could be exerted by a religiously

motivated person was Rebecca Mitchell, a Baptist missionary from Illinois who arrived in Eagle Rock (Idaho Falls) on June 5, 1882. Discovering there was no school, she quickly organized a school for children that she called Providence Mission. She headquartered her educational institution in an abandoned saloon that the mission used for a church as well. Boxes were used for seats and writing desks. Within two years Mitchell had convinced the community to build the first Protestant church between Ogden and Butte. Tuition for the school paid her expenses and allowed her to expand her efforts in organizing a library, the Women's Christian Temperance Union, the Village Improvement Society, and a beautification effort for the city. Eventually, Rebecca Mitchell was named chaplain for the Idaho legislature, the first woman in the United States to be appointed to such a position.<sup>5</sup>

SCHOOLS. Along with churches, town schools were zealous in inculcating proper behavior. Textbooks were uplifting and character-building as well as instructive, whether used in teaching penmanship, history, government, or for that matter arithmetic. Although many of the country schools were one-room, ungraded schools built of logs, with homemade desks, town schools were usually graded with two or three teachers, one for lower grades and one or two for the higher.

As early as January 29, 1864, the legislature created the office of Territorial Superintendent of Instruction. He (always a man in territorial days) helped new localities to establish schools, acquire books and teachers, and set up satisfactory curricula. By 1889, a year before statehood, Idaho had 386 school districts with 12,457 students. The school term averaged 4.4 months. These were public or common schools, but local church congregations also maintained many parochial schools. The first public high school was established by Boise's consolidated school district in 1881.

All of the Mormon stakes (dioceses) in Idaho established

Digitized by Google

"academies," the equivalent of high schools, in 1887–88. The four included the Bear Lake Stake Academy in Paris, renamed the Fielding Academy in 1901; the Oneida Stake Academy in Preston; the Bannock Stake Academy in Rexburg, renamed the Ricks Academy in 1903; and the Cassia Stake Academy in Oakley. Almost immediately these, although essentially high schools, offered some collegiate classes including normal, commercial, domestic science, and music courses, as well as religious instruction.

HOMES. Because of the predominantly agricultural character of both town and country, parents were usually ever present. Fathers and schoolchildren (except rural children, who took lunches) came home at noon for what was called dinner; in the evening all gathered around the table for supper. Divorces were rare and widows with small children usually remarried. Married women seldom left home to work elsewhere. Girls helped their mothers with housework and sewing; boys split wood for the stove, tended to horses and cows, slopped the hogs, delivered milk, and helped with irrigating and other outdoor tasks. There were frequent visits to and from relatives.

Home was not only a workplace, but also a contributor to community "culture." Some families were able to get pianos, often bringing them in their wagons from the Midwest or the West Coast. Friends from the neighborhood gathered to sing, play, put on skits, and have picnics. Nowhere was there a better demonstration of the universality of art than in the isolated community of Bear Lake Valley, where a few hundred settlers, nearly all farmers, sang in village choirs, played musical instruments for dances and concerts, and identified with Shakespearean characters who were, in turn, humorous, angry, despondent, and eloquent. They listened to their own villagers and artists from Salt Lake City and elsewhere play Mozart, Schubert, and Schumann. Along with producing food, making clothes, and

Digitized by Google

erecting cabins and barns, music and dancing were a vital part of frontier village life.

SALOONS. Nearly every town had a tavern or saloon, and early mining towns had many. Frances Agnew, who arrived in Boise in 1864, wrote: "It seemed to me that over the front entrance of every other building one could read the word saloon. The eating houses and restaurants came next in number and even these usually had a bar near the door."<sup>6</sup> A business census taken in Sawtooth, Idaho, a year after the birth of the camp showed that of forty-one retail stores, twenty were barrooms.<sup>7</sup> The number of saloons was usually an accurate barometer of the prosperity of a camp.

In camps where most of the residents were unattached workingmen the saloon was a haven of companionship, a place of action for the restless and relaxation for the weary. A breeding place for trouble and a magnet for mischief, it was also a place where men could, with inhibitions eased by a bottle or glass, meet and sit and laugh—a gathering ground in a place where men's lives were often solitary and always trying.<sup>8</sup> The colorful names given to the liquor reflected their opinion of a product that was often wretched: "extract of scorpions," "forty-rod" (because it could kill from that distance), "panther sweat," "tonsil paint," "stagger soup," or "milk of the wild cow."<sup>9</sup> Although social conditions and abundance of liquor helped meet genuine psychological needs, the drinking also contributed to public disorder and personal suffering.

A saloonkeeper, to be successful, had to cultivate an attractive public personality—he must be generous, friendly, loyal, and good-humored. James D. Agnew, a thirty-one-year-old Virginian who arrived in Boise in 1863, had tried his hand at mining in Pierce City and Centerville, helped survey the city, and then opened a saloon and a livery stable. His friends later elected him coroner and county sheriff. Thomas Donaldson



wrote that Agnew was one of Boise's chief funmakers—a practical joker and storyteller. "Jim Agnew was a good man with whom to sit, drink, and swap lies."<sup>10</sup> He and his customers provided camaraderie, especially important to new arrivals.

Despite the steady presence of saloons and pool halls, "the rank and file of the people," wrote Mrs. Agnew, "had the highest regard for law and order" and worked to make their town and territory a better place to live.<sup>11</sup> They generally accepted the necessity of work and thrift and practiced a basic equalitarianism, and their limited freedoms were usually accompanied by the exercise of responsibility.

Nevertheless, village farm work was often hard, unrelenting, and unrewarding; life in the small towns seemed dull, constricted, with employment opportunities lacking. As a result, many Idaho young people gravitated toward nearby cities—to Boise, Spokane, Portland, or Salt Lake City—where there were jobs that paid well. Some went away to college to become teachers, doctors, lawyers, and engineers.

## TERRITORIAL PROFESSIONALS

DOCTORS AND MEDICINE. Although Idahoans boasted of a climate that kept people so healthy that they had to kill a few men to start a cemetery, doctors lived in nearly every town. Herman Ziph, trained in Germany, delivered hundreds of babies in Idaho City and Boise, where he practiced in the 1860s and 1870s. He was the epitome of the devoted country doctor, responding day or night, winter or summer, to mining and lumbering camps, farms, and ranches. Dr. George A. Kenney, a carpenter turned physician, was the agency doctor for the Lemhi Indian Reservation for \$50 a month. He cared for a community geographically larger than Connecticut.

Since the family mother or grandmother often treated "ordinary illnesses" and midwives delivered babies, most doctors relied upon other work (mining, farming, newspapers, general store) for support. Some were preachers, others operated drugstores. One problem was collecting from those they helped. When it came, such reimbursement was frequently in the form of fruit, vegetables, meat, or such services as painting or cutting wood. Doctors were usually not among the well-to-do in early settlements. On the other hand, one Idaho governor—Dr. D. W. Ballard—had to rely upon his Boise medical practice for support when he went unpaid during much of his gubernatorial term.

Two kinds of medicine were applied in the early period: heroic medicine, using blood-letting, emetics, and strong purges; and "Thomsonian" or herb medicine, which relied upon nature's power to cure. In either case, the practice was a rugged, frontier medicine—no assistants, no fancy operating rooms or second opinions. Operations were done by candlelight with whiskey to ease the pain. Patients often were too sick to be helped, epidemics ravaged camps, and wounds festered long before the patient reached the doctor. Many pioneer homes had on the shelf, along with the Bible, a home medical adviser such as *Gunn's Domestic Medicine*, written in 1830 by Dr. John C. Gunn of Virginia and Tennessee, or William Buchan's *Domestic Medicine*, which also included a section on the care of livestock.

The most common medical cases were accidents peculiar to travel or work, such as the injuries suffered by miners working in open-faced mining shafts; dietary deficiencies due to lack of fresh fruits and vegetables; diarrhea, cholera, ague (usually malaria), typhoid fever, milk sickness, and tuberculosis.

Midwives played a critical role. Every community had an "Ann, Alice, Mary, Martha, Sarah, or Aunt Lou" who came to assist at times of serious illness and birth. These women not only cared for the mother and child but also fixed meals for the family, cleaned, washed, and sometimes kept the garden.

Many times a doctor cared for his patients in his home or

Digitized by Google

office. Eventually some of these facilities expanded to more formal hospitals. In 1863 Bannack City (Idaho City) opened a county hospital, the first in the Northwest (there was a military hospital operating in Boise). Patients were charged \$34 a week.

LAWYERS. Former governor James H. Hawley, in his History of Idaho, wrote that "never before was there assembled in any new section of the United States a more brilliant and learned bar than practiced in Idaho from 1864 to 1875."12 They were men of remarkably eclectic experience, and many-like physicians-had more than one occupation. The undisputed leader of the Idaho bar during most of the territorial period, Hawley wrote, was Richard Z. Johnson. Born in Akron, Ohio, in 1837, Johnson attended Yale University, practiced law for five years at Winona, Wisconsin, moved to Virginia City, Nevada, and in 1864 settled in Silver City. He practiced there fourteen years and then moved his office to Boise, where he died in 1912. Much of the important litigation in Idaho was handled by Johnson until his retirement. Like many lawyers, he also served in the legislature. He was in the territorial council from 1880 to 1887 and was territorial attorney general prior to statehood. He is said to have had the best library of any lawyer in Idaho Territory.<sup>13</sup> His office is still a landmark on Boise's Sixth Street.

A second well-known lawyer, identified with much serious litigation, was John S. Gray. Born in New York in 1837, he went to California in 1857, to Florence in 1862, and from there to Boise Basin. He was appointed territorial treasurer in 1871 and was a member of the lower house in 1880. Gray was described as "a man who stood four square to every wind that blew and never spoke unless he had something to say."<sup>14</sup>

Francis E. Ensign was born in Painesville, Ohio, in 1829, went to Western Reserve and Oberlin College, and then in 1854 to San Francisco, where he was admitted to the bar four years later. After practicing in Yreka, he moved in 1866 to Silver City and practiced there until 1878, proceeded to Boise, and in 1881 located in Hailey, where he was the town's first attorney. He practiced in Hailey until his death in 1908.

There were other prominent Idaho lawyers. Charles M. Hays, born in Missouri, established himself in Silver City in 1865 and served as sheriff and later as district attorney until 1899. He served in the state senate and was a member of the commission that codified Idaho's laws. William H. Clagett had been a close associate of Samuel L. Clemens (Mark Twain) in Nevada and a delegate to Congress from Montana; he was author of the federal mining law and in 1871 he introduced the bill creating Yellowstone National Park. He moved to Shoshone County, Idaho, a decade later and was president of Idaho's constitutional convention. James W. Poe, a pioneer lawyer of Lewiston, was born in 1838 in Jackson County, Missouri, moved with his parents to Oregon in 1853, and joined the miners' rush to Florence, Oro Fino, and Warrens in the 1860s. After admission to the bar in 1869 he practiced in Warrens and Mount Idaho. In 1876 he was elected district attorney for all of north Idaho, with headquarters in Lewiston. He served in the state senate for many years.<sup>15</sup>

Hawley wrote that it was customary to give Idaho lawyers the honorific title of "judge." The large number of Southerners, he wrote, also insured that there was much "old fashioned oratory" at the bar. Thomas Donaldson, a native of Ohio who served in the U.S. Army during the Civil War and came to Idaho in 1869 as register of the newly opened land office in Boise, gave succinct descriptive evaluations of the lawyers he had observed over the years in Boise, as follows: John R. McBride, ex-chief justice of the territorial supreme court, was "the best general practitioner and ablest lawyer" in the territory; Joseph W. Huston, "a man of genius, a ready lawyer, and an eloquent advocate"; Jeremiah Brumback, "an attorney with the best legal manner"; John C. Henley, "one of the brightest, ablest, and

most gentlemanly young men," who died of excessive drink; H. L. Preston, "a splendid speaker who seldom saw the point in his case"; S. S. Fenn, one who, when excited, "got choked in his speech and blurted out his words as if his mouth was full of a substance"; Edward J. Curtis, "Old Ned," one who was "unsurpassed as a conversationalist and yarn-spinner"; Major R. E. Foote, an "ever polite" Southerner; Samuel A. Merritt, "the best man before a jury"; George Ainslie, "too much of a politician to be a strong lawyer"; Albert Heed, "the best natural lawyer in Idaho—he had no culture but had a clear head for judicial principles"; and Henry E. Prickett, "a man of ordinary abilities but with studious habits and impressive manner."<sup>16</sup>

There were also, of course, lawyers in Lewiston, Moscow, Eagle Rock, Blackfoot, and Salmon. A widely known lawyer in Bear Lake County, and representative of many country lawyers, was Joseph C. Rich. Son of Bear Lake's founder, Charles C. Rich, Joseph C., though educated primarily by his mother, taught at the first school in Paris, served as superintendent of schools for the county, was Bear Lake's first surveyor and telegrapher, operated the general store, published the Bear Lake Democrat, and later opened the Hot Springs Resort on the shore of the lake. In the 1860s he studied law briefly under Hosea Stout, city and district attorney for Salt Lake City, and he did most of the early legal work for Bear Lake and Oneida counties. Elected to the territorial legislature in 1878 and 1880, he served as district attorney, was elected state senator in 1896, and was president pro tem of the Senate. He was a delegate to the Democratic National Convention that nominated William Jennings Bryan. Near the end of his life he was elected judge of the Fifth Judicial District that comprised the six southeastern counties of Oneida, Bannock, Bingham, Fremont, Lemhi, and Bear Lake. Rich described the practice of law in the 1860s and 1870s before the younger generation arrived with their LLBs from the University of Michigan:

#### NINETEENTH-CENTURY TOWNS

In those days, we didn't squander on "Demurrer," "Appeals," "Injunctions," "Motions for Nonsuits." No. If a fellow didn't ante up about the square thing, we would take him before Bishop Horne, or Brother Bingham, and fetch him up standing ecclesiastically. We never had the record burdened with long expensive continuances. The fee bill was not regulated as now. The lawyer's poll tax worked out by an ordinary poor devil was considered about an equivalent for the same time consumed by the party of the first part. I am the only lawyer in the county who gave reliable information without taking the last cow that made you a candidate for the poorhouse.<sup>17</sup>

Thomas Donaldson also chronicles-more or less accurately -some colorful episodes in territorial Idaho's legal history. In 1870 the election for sheriff of Ada County was a close contest. Vying for the office were Lute Lindsay, a livery-stable proprietor and a Missouri Democrat, and William Bryon, his Republican opponent. On the third day after the election the returns showed that Lindsay had been elected by a majority of one. Donaldson, who had been offered an appointment as governor but declined, wrote that it suddenly occurred to him that the election judges might not be aware that Congress had passed earlier in the year the universal suffrage bill extending voting rights to blacks. He knew that three of Boise's four blacks had voted and suspected that the judges had not counted their ballots. Donaldson, a Yankee Republican, thought he could see victory for Bryon. He induced attorney Henry E. Prickett to get a fellow Mason who was an election judge to open the ballot box to make certain that the number of ballots counted was, indeed, three votes short in comparison with those registered on the tally sheet. Suit was instituted by Prickett in the district court. The trial lasted several days. The three blacks, John West, John Seavy, and "Old Bill," testified that they had voted for Bryon. The election judges admitted that they had indeed thrust the

three ballots under the table. Because no Negro had voted in Idaho before, they discounted their votes as simply a Republican trick. The district judge, after counting the three black ballots, confirmed the election of William Bryon as sheriff of Ada County by two votes.<sup>18</sup>

Another notable trial, also held in 1870, concerned a suit for damages. A driver for the Northwestern Stage Company invited Emma Cox, an unmarried woman of twenty-four, to take a free ride with him from one stage station to another. She was sitting on the box chatting with the driver when the stage was upset. Thrown from her seat, Miss Cox rolled down the slope and hurt her hip. She was taken to Boise for medical attention and submitted a bill to the stagecoach company for payment. When it refused to pay, Miss Cox employed John R. McBride, "the best trial attorney in the territory," to file suit. One of the medical experts who testified for the stagecoach company was asked if he had received a diploma from a reputable medical school. He answered, "Well no! I'm not a diplomatic doctor." The jury, composed of eleven single men and one married man, apparently agreed. Their sympathy was clearly with the young woman. Although most observers thought a free passenger riding contrary to company orders deserved no compensation, the jury rendered a verdict for Miss Cox of \$14,000, half of which went to her attorney.

Donaldson learned later how the jury had settled upon the \$14,000 judgment. After deciding that the "diplomatic" doctor had dashed the stage company's defense, the jurors agreed to give Miss Cox sufficient to pay medical experts, lawyers, and a large hotel bill due one of the jurors. In the first informal ballot, one juror voted an award of \$500; another \$1,000, still another \$5,000. After other ballots failed to reach a consensus, the foreman suggested that each juror stipulate a sum. They would add up the twelve ballots and then divide by twelve. This sounded reasonable; they all agreed. When they reviewed the ballots, one was for \$5,000, another \$60,000, still another \$80,000, one other, \$100,000, and so on. They averaged \$14,000 in the end, the figure they submitted to the judge. The juror who explained the action to Donaldson wished he had voted a million dollars in damages. "A husband needs all the money his wife might get from a stage company or any other source," he explained.<sup>19</sup>

NEWSPAPERS. From as early as the 1860s, larger towns were serviced by newspapers. Their coverage included the usual reports on hangings, shootings, political scuffles, and Indian raids. But the paper especially reflected the political views of the editor, usually one of the most educated and articulate persons in town. Frequently newspapers bitterly attacked their opposition. The Boise Statesman and The Idaho World of Idaho City feuded constantly. Editors were known to refer to each other as "low reptile" or "dirty liar" or worse. Other early publications included Silver City's Owyhee Avalanche and Owyhee Semi-Weekly Tidal Wave, Eagle City's Coeur d'Alene Nugget, Lewiston's Teller and Nez Perce News, the Grangeville Idaho Free Press, the Coeur d'Alene Record, and the Kellogg Evening News. A one-year subscription to The Owyhee Avalanche cost \$10 for a four-page weekly. One inch of advertising copy cost \$5 for the first insertion and \$2 for additional submissions.<sup>20</sup>

Three pioneer newspapers in Idaho were edited, at least for a period, by women: the *Bellevue Herald*, a weekly published in Bellevue in 1895, with a Mrs. Graham as editor; the *Idaho Recorder*, a weekly published in Salmon, 1888–1906, edited by Ada Chase Merritt; and *The Ladies' Mite*, a church weekly published in Idaho City in 1864 with Isabelle Butler and a Mrs. Rees as editors. Little is known about the *Bellevue Herald* and *The Ladies' Mite*, but the story of the *Idaho Recorder* deserves mention.<sup>21</sup>

In 1883 Henry Clay Merritt and Ada Chase Merritt moved



their family from Nevada to Salmon, where Henry was employed as superintendent of the Kentuck Mine near Shoup, downriver from Salmon. A year later he was knocked off one of the flatboats that carried supplies to the mine and was drowned. Left with two children to support, Ada taught school. In 1886 J. E. Booth founded *The Idaho Recorder* as the official journal of Lemhi County, but he put it up for sale two years later. The paper was purchased by Ada Merritt and O. W. Mintzer, who had been the printer. Later the same year Mrs. Merritt bought Mintzer's interest, and she ran the paper until 1906.

Page three of the paper carried a column of "Local Intelligence" that contained short, sprightly notes about activities in the county. One could find out that haying was in full swing, that the circus was coming to Dillon on Friday, and that Henry Monroe had come in from Pine Creek to meet his friend from Missouri. On the same page were "Territorial News," "Mining Notes," "Voyagers on the Salmon," "News of our Neighbors over the Range," and "Telegraphic Brevities." Most of the fourpage paper was filled with original material.

Merritt was a Democrat, and she did not hesitate to call the majority Republican Party to task. On one occasion she accused the Republicans of creating unbelievable new offices to provide jobs for members of their party: state rabbit chaser, irrigation agitator, cricket crucifier, artificial rainmaker, herder of the state militia, alfalfa inspector, prune examiner, hop howler, inspector of petrified forests, and opal lapidarist. By 1894 Merritt was supporting the Populists, and from 1895 to 1902 the paper carried the subtitle "Free and Unlimited Coinage of Silver at a Ratio of 16 to 1."

The newspaper carried advertisements for many of Salmon's businesses: the Lemhi Drug Company, the City Livery Stable, Hong Kee & Company, the Elk Horn Meat Market, and the town's doctors and dentists. Events like the Grand Calico Ball, with music by the Eolian Orchestra, were advertised, as were

Digitized by Google

patent medicines like Royal Life Tablets, which promised "The Old Made Young, The Weak Made Strong, The Sick Made Well."

Along with editing the paper, Merritt—like many weekly newspaper publishers—ran a job-printing shop and a store that sold stationery, periodicals, novels, and writing materials. After selling the paper in 1906 she moved to Caldwell, then to Salt Lake City, and finally to Santa Monica, California. While in Salmon, she was a member of the Methodist Episcopal church choir, vice president of the Salmon City Chautauqua Literary and Scientific Circle, occasional reciter for the Washington Reading Club, secretary of the Woman's Relief Corps (an auxiliary of the Grand Army of the Republic), and conductress of the local Order of the Eastern Star. She ran for county treasurer in 1900 and won, was the sole woman delegate to the state's silver convention in 1893, and was an active member of the Idaho State Press Association, of which she was elected vice president in 1905.

#### ARCHITECTURAL DEVELOPMENT

All of the institutional and professional activity described above took place within a small-town setting; there were no "cities" (places with more than 2,500 inhabitants) in territorial Idaho. The development of the physical structures of these early towns has been described by architectural historian Jennifer Eastman Attebery.<sup>22</sup>

The first homes in Idaho were pit houses built by aboriginal settlers several thousand years ago. With pole and grass roofs they seemed almost a part of the natural landscape. Nearby were small dome-shaped structures ("sweathouses") made of saplings blanketed with mats, skins, dirt, bark, and brush that functioned as centers of personal renewal and high resolve. The first white settlements, missions, or forts were whole compounds, and the enclaves created a sense of security for the residents. Their builders used adobe, local woods, grasses, and stone for their construction. Fur-trade forts, like the North West Company's Kullyspell House on Lake Pend Oreille in 1809, were suggestive of French-Canadian construction with horizontal beams fitting into grooves of a timber frame. The original Fort Boise and Fort Hall were rectangular facilities with buildings opening onto a center court. Blockhouses constructed primarily of cottonwood and adobe anchored the corners of the compound. The Spaldings lived briefly at their Lapwai mission in tipis made of hides before constructing a house complete with chimneys, window glass, and machine-cut nails. Their entire project at Lapwai eventually included a student dormitory, a blacksmith shop, two school buildings, a meetinghouse, two printshops, a spinning and weaving workshop, a poultry house, a multipurpose building that was also a summer kitchen, a shop, storeroom, granary, wood house, and blockhouse.

The Jesuits first brought real architectural design to the Northwest. Father Antonio Ravalli had studied art, mechanics, and other subjects in Italy before journeying to the Oregon Country. Putting his expertise to work, Father Ravalli directed the construction at Cataldo, east of Coeur d'Alene Lake, of the Sacred Heart Mission. Essentially completed in 1853, it is a resplendent baroque structure with a wooden false front forming a curved pediment embellished with urns and classic columns. Sacred Heart is recognized as a National Historic Landmark.

Service towns, like Middleton, and farm towns, like Paris, were similar in design. Each included a main street for commerce with shops, professional offices, and assorted businesses. Central to the town were its church, school, homes, and street plotting. There were usually saloons, livery stables, and pool halls, but they were not viewed as a credit to the community. Residential neighborhoods stretched around the edges of town and often included acreage for pastures and orchards.

Mormon farm communities, unique in layout and design, were developed according to a concentrated north-south or eastwest grid plan with wide streets, homes placed conspicuously on corners, and designated farmland encircling the community. Thus Mormon towns had a rural feeling because of the open pastures, barns, and spacing between houses. Lining the streets were irrigation ditches, often deeper and wider than those found in typical small towns, and trees-usually poplars. Sheep and cattle grazed in the same pastures. There were "inside-out" granaries, clapboard buildings with the vertical studding on the outside to provide a smooth interior, and "Mormon" hay derricks, made of pine poles from nearby mountains, used for stacking hay. "Mormon fences" assembled with various poles, posts, slabs, or finished pickets placed evenly for support, all unpainted, circled pastures and gardens. Bleached by the sun, these fences created a sharp contrast to the earth, grasses, and manure in the corral. In the center of town was a public square with an LDS meetinghouse, Women's Relief Society hall, and schoolhouse. Residents had a duty to build and maintain these structures as a part of their "labor tithing." As the community grew, this central zone became the setting for the general store, post office, bank, and other businesses.

The coming of the railroad in the 1880s and 1890s solidified fledgling communities and established towns at important junctions. Railroads provided access to out-of-state factories able to supply millwork, wrought iron, cast iron, pressed galvanized sheet iron, and steel used for more sophisticated construction. Commercial sections, government facilities, and residential neighborhoods started to embrace an expanded variety of popular styles: Italianate, Romanesque Revival, Moorish, Gothic Revival, Queen Anne, French Chateau, and Colonial Revival.

At first most buildings were simply rectangular boxes ornamented with a gable front and Greek or Gothic revival adornments for special interest. On churches, schools, and town halls, a bell tower might sit at the peak of the front wall. An outside staircase might be added to fraternal lodges to give private access to the second-story lodge while a business enterprise operated on the main floor. Examples of these buildings include the Salmon Odd Fellows Hall built in 1874, the Idaho City Odd Fellows Hall built in 1875, the Idaho City Masonic Hall built in 1865, the Silver City Masonic Hall built in 1869, and the Boise Good Templars' Hall built in 1870.

Many towns were dominated by a single structure that spoke of size, elegance, and grandeur. Paris, in southern Idaho, was dwarfed by an imposing Romanesque tabernacle referred to as the Notre Dame of Paris—Idaho. The cathedral-like structure, built between 1884 and 1889 by skilled Swiss and English stonemasons and carpenters, was stunning in pink, red, and gray sandstone hauled from a canyon eighteen miles away. In winter sled loads of the rock were pulled across a frozen Bear Lake. Shingles and other lumber came from nearby forests. For whatever reason, there were other European influences throughout the community. There are more Mansard roofs in Paris than in any other Idaho town. The gingerbread houses, comfortable porticos, and white picket fences with old-fashioned English stiles were expressions of a generation seeking status and refinement in the western wilderness.<sup>23</sup>

A similar Victorian village, Oakley, was planted in the middle of a road in a bare valley. Elaborately detailed homes of brick, stone, wood, and intricately cut wooden designs were built to last. The Oakley image dispels the theory that early farm life was nothing but drudgery, for ornate castles like the Judge Howell house and neighboring mansions were built with pride and a vision of the future. Juliaetta's "Castle" dominates the Potlatch Creek area. Erected by a successful wheat grower, this fancy structure was created with intricate tin ceilings, classical moldings, and garlands. In Murray, once the setting of flourishing Coeur d'Alene placer-gold activity, the two-story survivors

Digitized by Google

stand tall and narrow-shouldered, their gable ends facing the long main street.<sup>24</sup>

Churches were major components of Idaho's architectural heritage. The railroad town of Rathdrum, on the edge of the prairies north of Coeur d'Alene, featured Gothic revival churches of both wood and brick, along with a Romanesque bank, turn-of-the century commercial blocks, and neat residences of several architectural periods. In Idaho City, St. Joseph's church emphasized gable returns and pediment window heads reflecting the Greek influence, but the steepled roof was purely Gothic. Good examples of Greek and Gothic churches to house Protestant and Catholic gatherings were St. Michael's Episcopal (now Christ Chapel), built in Boise in 1866; St. Joseph's in Idaho City, built in 1867; the Kamiah Presbyterian Church, built in 1874; and St. Joseph's Catholic Mission church near Lapwai, Idaho, built in 1874. The elaborate brick First Methodist Church in Boise, finished in 1874, reached beyond the boxy traditions of the surrounding community churches and employed angular Gothic windows and an English Gothic corner tower-ideas that could have been copied from available pattern books like Holly's Country Seats.<sup>25</sup> A typical example of the Mormon church style was the Second Ward building in Rexburg, which blended a "rusticated stone building with a pedimented gable, Romanesque and Gothic arched openings, and a semicircular window."26

Early government structures also expressed architectural character. The assay office at Boise—Idaho's only other architectural National Historic Landmark—was designed in 1872 by Alfred B. Mullett, U.S. Treasury Department architect, shortly before he left the government's employ for private practice. Mullett relied on a classical Italianate design that included stone quoining, denticulated eaves, and a bracketed cupola sitting at the crest of the pyramidal roof of the two stories. Inside, the first floor was used for official offices, while the second level

Creative Commons Attribution-NonCommercial-ShareAlike / http://www.hathitrust.org/access\_use#cc-by-nc-sa

Generated on 2013-11-19 17:40 GMT / http://hdl.handle.net/2027/mdp.39015032840459

Digitized by Google

housed living quarters. Undoubtedly, the assay office was an inspiration for other Italianate buildings, both homes and commercial properties, that were completed in Boise in the 1870s.

The territorial capital, built in 1886, was designed in the eclectic Romanesque style by Detroit architect Elijah E. Myers, whose credits included numerous state capitals and county courthouses around the nation.

Prominent early commercial buildings in Idaho City include the Boise County Courthouse, originally built as the Kingsley store in 1873; the post office and Boise Basin Museum, first built as the Pinney's bookstore in 1867; the Boise Market, later converted to the Idaho World Building; the Claresy Saloon, later the Miners Exchange block; and the three units of the Boise Basin Mercantile Company, completed in 1865–68.

In Idaho as in most nineteenth-century American communities there were many lodges belonging to fraternal and social organizations. Agricultural areas had grange halls, and laborers in the mills and shops built union halls. Scattered throughout the territory were buildings erected and maintained by Eagles (twenty-two aeries by 1890), Moose (fifteen lodges), Knights of Columbus (twelve Councils), Masons and Eastern Star, Shriners, Foresters, and Miners. Also stemming from the nineteenth century are twenty-four Idaho Elks Lodges, from Sandpoint in the north, to Caldwell in the southwest, to Preston in the southeast, and to Salmon in east central Idaho. Particularly important in the life of the territory were the Masons. In 1863 a Masonic lodge was organized in Idaho City (then called Bannack City) and a hall built. Destroyed during the disastrous fire of 1865, the facility was replaced almost immediately by a Masonic-built community hall, where citizens held not only lodge events but Sunday school, balls, weddings, and other social affairs. A substantial proportion of territorial leaders were Masons. The Independent Order of Odd Fellows was also instituted at Idaho City and soon spread to Silver City and to Boise in

406

1868. In at least one instance the town sprang up around the I.O.O.F. hall: in 1893, three Odd Fellows decided to establish a lodge in what is now Meridian. A hall for Odd Fellows and Rebekahs was erected in a large alfalfa field; then the surrounding ground was surveyed and the town of Meridian laid out.

# SYMBOLS OF IDENTITY

Settled by people wishing to be free to follow their own fortunes, territorial Idaho was nevertheless able to realize a community of common values and purposes. The dispersed settlements, the repeated movements of people into and out of the territory, the varieties of ethnic groups and culture patterns may have inhibited the attainment of community identity, but there was seldom lack of social enjoyment. Strong gravitational pulls may have drawn Idahoans toward Spokane, Boise, and Salt Lake City, but the very factors that might have promoted social disorganization caused Idaho's settlers to work toward the achievement of common purpose and attachment to their territory. They had a commitment to economic progress, but they also had shared understandings and obligations, affective ties, common enjoyments. As historian Robert Hine wrote: "The need for community bred community."<sup>27</sup>

The symbols of community identity were witnessed in a variety of social enjoyments. Dances, musicals, theatrical performances, picnics, ball games, rodeos, and local fairs added zest to life. In some of the larger communities, like Boise, there were costume parties and splendid masquerades. The *Idaho World* of December 17, 1864, captured the mood of the New Year's plans: "Dancing is the prevailing amusement in this camp, and balls, assemblies, and parties are generously offering sources of enjoyment to all who love that oft-described light fantastic toe."<sup>28</sup> School buildings were often used as dance pavilions. Some had "four-set" rooms specially designed to accommodate four sets of dancers. Popular, too, were the polkas, mazurkas, Monkey Musk, Virginia Reels, and waltzes.

The Idaho theater, more entertainment than "culture," sprang up among bored miners looking for diversion. Theater groups were known to perform in tents as well as community halls and schools. Nearly every town built an "opera house" (a theater) as fast as it could. Paris presented a production of *William Tell* as early as February 23, 1864; there were similar productions in other small towns and villages. Typical drama-club presentations included *The Charcoal Burner*, *The Hidden Hand*, *Above the Clouds*, *Ten Nights in a Bar Room*, *Gun Maker of Moscow*, *The Husband of the Hour*, and *Robber of the Rhine*.

Also popular in Idaho were circuses and rodeo events that allowed participants from the local ranches and neighboring communities to show their skills. There were fairs in most of the counties, horse races, and Pioneer Day celebrations in Mormon communities. The Fourth of July was celebrated by parades, dances, and horse races. A celebration in Whitney in 1889 may have been more seriously structured than most: "A patriotic meeting consisted of two prayers, sixteen readings, dialogues, and recitations, sixteen speeches, eleven musical numbers, and a step dance."<sup>29</sup>

Idaho's momentum as a territory was strengthened by the blend of aggressive individuality and common endeavor that was promoted by Main Street enterprisers, fraternal groups, professional people, religious and political leaders, and the Native Americans, white farmers, and stockmen who fed them all. Idahoans in the generation before statehood shared much. Above all, they were learning to think of themselves as Idahoans. With the coming of statehood in 1890 that sense of identity would be intensified.

Digitized by Google

#### CHAPTER SEVENTEEN: SOURCES

General studies of American communities include Lewis Atherton. Main Street on the Middle Border (Bloomington: Indiana University Press, 1954); Merle Curti, The Making of an American Community: A Case Study of Democracy in a Frontier County (Stanford: Stanford University Press, 1959); Page Smith, As a City Upon a Hill: The Town in American History (New York: Alfred A. Knopf, 1966); Robert V. Hine, Community on the American Frontier: Separate But Not Alone (Norman: University of Oklahoma Press, 1980); "The Search for Community," in Hine, The American West: An Interpretive History, 252-67; John D. Hicks, "The Significance of the Small Town in American History," in Carroll, ed., Reflections of Western Historians, 155-66; T. Scott Miyakawa, Protestants and Pioneers: Individualism and Conformity on the American Frontier (Chicago: University of Chicago Press, 1964); and Charles Howard Shinn, Mining Camps: A Study in American Frontier Government (New York: Harper & Row, 1884, 1965); helpful also are various articles in Lamar, ed., The Reader's Encyclopedia of the American West.

Idaho histories with a chapter or more on Idaho community life include Beal and Wells, *History of Idaho*, 2:40-71; Hawley, *History* of Idaho, 1:315-32, 363-82, 585-854; Vardis Fisher, *The Idaho* Encyclopedia (Caldwell: Caxton Printers, 1938), esp. 153-61, 210-432; French, *History of Idaho*, 1:109-291, 510-14; Wells, *Boise:* An Illustrated History; Cort Conley, Idaho for the Curious: A Guide (Cambridge, Idaho: Backeddy Books, 1982); Defenbach, Idaho: The Place and Its People, 1:467-549; Leonard J. Arrington, Feramorz Y. Fox, and Dean L. May, Building the City of God: Community and Cooperation Among the Mormons (Salt Lake City: Deseret Book Company, 1976); Beal, History of Southeastern Idaho.

Especially helpful for the pages on architecture is Jennifer Eastman Attebery, *Building Idaho: An Architectural History* (Moscow: University of Idaho Press, 1991).

Articles in *Idaho Yesterdays* and elsewhere on specific topics are mentioned in the footnote references. A very nice introduction is in Arthur Hart, "Community Identity in Small Town Idaho," *Idaho* 

Digitized by Google

Heritage, no. 6 (December 1976), 34-36. There are many histories of specific Idaho communities—too many to list here. Lists are given in Richard W. Etulain and Merwin Swanson, Idaho History: A Bibliography (Pocatello: Idaho State University Press, 1974), 9-15; Idaho Local History: A Bibliography with a Checklist of Library Holdings (Moscow: University Press of Idaho, 1976); and Merle W. Wells, Idaho: A Students' Guide to Localized History (New York: Teachers College Press, 1965).

Creative Commons Attribution-NonCommercial-ShareAlike / http://www.hathitrust.org/access\_use#cc-by-nc-sa

Generated on 2013-11-19 17:40 GMT / http://hdl.handle.net/2027/mdp.39015032840459

Digitized by Google


### NINETEENTH-CENTURY TOWNS



78.

77. The Idaho Hotel on Jordan Street in Silver City was one of the first public hotels and restaurants in Idaho. DAN WARREN, PHOTOG-RAPHER, UIL 5-82-1B.

78. This A.R. Trimble Saloon in Lewiston is typical of the popular pioneer resorts. "Hank" Trimble's barroom goes back to the 1860s. "Ab" Anderson is behind the bar and cowboy "Bill" Anderson stands in front. UIL 5-7-4B.



79.




79. Blacksmith shops like this one of J. P. Fitzgerald in Grangeville were common in Idaho villages in the nineteenth century. Donated by Verna McGrane, UIL 5-117-5A.

80. Every village had a livery stable; this was in Orofino. ISHS 2812.

Digitized by Google


## NINETEENTH-CENTURY TOWNS



82.

81. After the log-cabin era, many pioneer homes in southern Idaho were made of adobe. Here is Charles C. Rich in his Paris home about 1880, with his wife Mary Ann Phelps and their four sons and two daughters. LDS CHURCH ARCHIVES PH 1323.

82. The Bannock Stake Academy band at Rexburg (1895) had not only fine instruments, but fancy uniforms as well. LDS CHURCH AR-CHIVES PH 1023.



84.

83. The Romanesque LDS tabernacle in Paris was built between 1884 and 1889 by skilled Swiss and English stonemasons and carpenters. Stunning in pink, red, and gray sandstone hauled from a nearby canyon, the tabernacle is shown here in 1930 when the community was celebrating Pioneer Day. LDS CHURCH ARCHIVES.

84. This schoolhouse was built in the 1880s to serve the mining communities of Custer and Bonanza. ISHS 73-215.1.


## NINETEENTH-CENTURY TOWNS



86.

85. Communities sponsored festivities like this Children's Fair at the Maroa Country School, three miles west of Filer. ISHS 73-221.629. 86. The Canyon County Fair, Caldwell, in October 1902, was like most rural turn-of-the-century celebrations. ISHS 78-92.5.

Digitized by Google



88.

87. Beginning in the 1880s, the circus came every summer to most Idaho towns. This was the parade down Main Street in Twin Falls in 1910. ISHS 73-221.794.

88. Many Idaho farmers were members of the National Grange and engaged in many group activities like this Grange Day at Hagerman Valley about 1900. ISHS 69-4.69E.

Digitized by Google

## NINETEENTH-CENTURY TOWNS



90.

89. Loading sacked potatoes in "Spud Alley," Idaho Falls, in 1912, was rigorous work. ISHS 64-109.2.

90. Despite the earlier failure of gold mines, the community of Pierce was prospering at the turn of the century. ISHS 64-13.3.

417

Digitized by Google

# CHAPTER EIGHTEEN

# Statehood

HE rapid growth in agriculture and mining that followed the advance of railroads through Idaho boosted population sufficiently to warrant serious consideration for statehood. The prospect that north Idaho would consent to statehood in lieu of annexation by Washington or Montana became more likely after the election of 1888 and after the specter of Mormon domination of the territory had been quashed by the adoption of the Test Oath and related anti-Mormon measures. Idaho was now sufficiently Republican to induce the Republican Congress to include it with other territories in a statehood bill.

No new states had been admitted into the Union since Colorado in 1876. When the Republicans captured the White House and both houses of Congress in 1888, the way was cleared for an omnibus bill to admit a number of territories that had lobbied for statehood. Democrats, who had previously delayed approval, now hoped to get credit for supporting statehood by joining Republicans to admit Washington, Montana, and the two Dakotas.



Digitized by Google

Although not mentioned in the bill, Idaho and Wyoming proceeded without formal congressional approval to hold constitutional conventions and draft constitutions. They were admitted in 1890, a year after the omnibus states.

In advance of a constitutional convention the Idaho legislature adopted a petition to Congress asking for admission. The territorial House of Representatives passed an act calling a convention, but the Council, because of an internal squabble, failed to act on the measure. Nevertheless, arrangements for the convention went ahead. The lame-duck Democrat-controlled U.S. House Committee on Territories voted to approve statehood for Idaho, Wyoming, and Arizona on February 5, 1889, and the Republican Senate committee approved the Idaho bill on February 17. But Congress adjourned without final passage.

At this point Republican congressional leaders assured Idaho Delegate Fred T. Dubois that Idaho should proceed with the constitutional convention without waiting for a congressional enabling act or for formal approval of the Idaho legislature. On this advice Governor Stevenson, on April 2, 1889, called an Idaho constitutional convention to assemble in Boise on July 4. Governor George L. Shoup (who was appointed by Republican President Benjamin Harrison to replace Stevenson) confirmed the proclamation on May 11, 1889. A joint Republican-Democratic committee meeting would be held in each county to elect delegates. In practical terms the absence of a territorial enabling act meant that there would be no funds to cover the expense of the delegates. Each party was allotted half of each county's representation, so all the local and territorial political leaders were there. The seventy men of both parties who gathered in Boise elected William H. Clagett, of Shoshone County, permanent chairman.

The unique element in the Idaho constitution, insisted upon by the Radical anti-Mormon Republicans who were in the majority, was a clause giving the legislature unrestricted power to

disfranchise anyone. This was a means of preventing Mormons from using any tactic that would return their franchise. The Test Oath was incorporated in the constitution without change. Except for this extreme anti-Mormon measure, the constitution was typical of many. Boise was confirmed as the state capital; the university was permanently located in Moscow; and a traveling supreme court was established to diminish geographic obstacles to litigation. Aliens (for example, Chinese) were denied the privilege of working for the state or any municipality, and the constitution disqualified from voting all bigamists, polygamists, Chinese or persons of Mongolian descent, and Indians not taxed or who had not severed their tribal relations. The constitution provided for the election of seven state executive officers every two years, gave the governor an item veto over all appropriations, set a ceiling on state salaries (a measure that would later have to be deleted), and established precautionary controls over corporate enterprises, especially railroads. Despite a plea from Abigail Scott Duniway, an Oregonian with an Idaho ranch and a leading suffragist, the constitution did not grant women the vote.

On August 6 the convention issued its document, admonishing voters to approve it. Announced opposition was slim. The Mormons who might oppose the anti-Mormon clause could not vote; no north Idaho paper opposed admission. In the referendum, held November 5, 1889, the people voted 12,126 to 6,282 for the constitution—a large anti-statehood vote. Moscow and the Coeur d'Alene district voted overwhelmingly in favor; only Lewiston, among the larger cities, still favored joining Washington.

In the Fifty-first Congress, which convened in December 1889, Delegate Dubois was made a member of the House Committee on Territories so he could more effectively forward the bill. Governor Shoup led a Republican delegation of lobbyists, and former Governor Stevenson and former Chief Justice Hugh 421

W. Weir headed the Democrats. There were spirited debates. Although the U.S. Supreme Court upheld the anti-Mormon Test Oath on February 3, 1890, the Democrats argued against that infringement of religious freedom as a part of the constitution. When the House voted, on April 2, 1890, sixty-seven Democrats abstained. The resulting vote was 129 to 1 in favor. The Senate also debated the bill, and primarily the anti-Mormon clause, vigorously and then passed it on July 1. That night there were bonfires and rejoicing in Idaho.

Hundreds of telegrams asked Delegate Dubois to have the president sign the bill on the Fourth of July. On July 3, Dubois went with the congressional clerk to the White House. He met President Benjamin Harrison and Secretary of State James G. Blaine and explained Idaho's desire to be the Fourth of July State. The president's reply, according to Dubois, was that he would be glad to sign the bill the next day but wanted Dubois to understand that the star of a new state goes on the flag the Fourth of July following the date of admission. If he waited until the Fourth to sign the bill, the star of Idaho would not be on the flag for another year. If he signed the bill immediately, the forty-third star would be on the flag the next day. Dubois hesitated for a moment.

"Mr. President," I replied, "This is rather a momentous position. I am the sole representative of our people. They have wired me what they desire. I am quite sure, however, that they do not know about the star any more than I did. The responsibility is all mine and I ask you to sign the bill now. I want the star of Idaho on the flag tomorrow." "I think you have chosen well," the President remarked, and Secretary Blaine agreed with him. The President then picked up a new, golden penholder, adjusted a brand new pen, signed the bill, and presented the pen and penholder to me saying, "You may wish to keep this as a souvenir. There is no honor which can come to any young man



greater than that of bringing your state into the Union." Years afterwards I presented this pen and holder to my friend John Hailey, who was at the head of the Historical Society of Idaho, and it is now among the Idaho relics in the State House at Boise.... Wyoming was admitted just one week later, on July 10th.<sup>1</sup>

For the first time a band of full-fledged states stretched from the Atlantic to the Pacific.

The next step in Idaho was the election of officers. The Republicans held a state nominating convention in Boise on August 20 and the Democrats on August 26. In the ensuing election, held October 1, 1890, the following, all Republicans, were elected: governor, George L. Shoup; lieutenant governor, Norman B. Willey; secretary of state, A. J. Pinkham; auditor, Silas W. Moody; treasurer, Frank R. Coffin; attorney general, George H. Roberts; superintendent of public instruction, Joseph E. Harroun. Willis Sweet, also a Republican, was elected to the U.S. House of Representatives.

The First State Legislature convened at Boise on December 8, 1890, and continued in session until March 14, 1891. A principal responsibility was the election of two United States Senators (until 1916 Senators were elected by the legislature, not by the voting public). In an odd turn of circumstances Idaho elected three senators on December 18, 1890, and startled everyone by electing a fourth on February 11, 1891. To quote the Helena *Journal*, "Idaho evidently goes on the principle that electing United [States] Senators is like courting a widow—it can't be overdone."<sup>2</sup>

The plenitude of senators lay partly in the fact that north Idaho had been promised one of the two elected senators by both the Republican and Democratic conventions of 1890. After two votes no candidate had received a majority. Dubois, who expected to be one of the senators, wired the chairman of the U.S. Senate Judiciary Committee asking whether the legislators could elect three senators-one for a full term beginning on March 4, 1891, one whose term would expire on that date, and a third to serve for two or four years, depending on the lot he would draw. The reply sanctioned three under those terms. As power-broker of the election, but not a delegate, Dubois then suggested the election of Governor George L. Shoup, W. H. Clagett, and himself as senators. Dubois would take the full term beginning in March 1891; Clagett and Shoup would draw lots to see which would serve for only sixty days. Clagett refused to go along with the scheme because the election of three senators would make it impossible for the sixty-day senator to be reelected. Besides, if Clagett lost the draw, north Idaho would be without its promised senator. Dubois then turned to William J. McConnell, a Moscow merchant, who agreed to run in Clagett's place. When the three elected men appeared in Washington to draw lots, McConnell drew the sixty-day term.

North Idahoans believed there was treachery and called the recent election illegal; there were grounds for doing so. After much agitation and behind-the-scenes lobbying, the Idaho Legislature approved a resolution declaring the previous election for U.S. Senators illegal and invalid. In a new election on February 11 Clagett received a majority of the votes and was declared elected. Clagett then prepared a lengthy memorial to Congress stating his claim that Dubois' election had been invalid.

All four men were in Washington when the U.S. Senate adjourned on March 4, 1891. McConnell had just finished his brief term; Senator Shoup would be continuing his four-yearterm, and Clagett and Dubois were contesting for McConnell's now vacant seat. The following January, after debate in the Senate, Dubois prevailed. Adam Aulbach, the publisher of the *Wallace Press*, editorialized: "If the Easterners don't think we

have anything else, we can point with pride at our four Federal senators. We have got material for some more, too, and it is to be regretted that the Legislature cannot keep on balloting, for every ballot that has been taken has improved the breed."<sup>3</sup> Indeed, the senator's seat was a prized position.

Governor Shoup, who had served as Idaho's last territorial governor from May 1, 1889, to July 3, 1890, really wanted to be senator. Originally from Kittanning, Pennsylvania, Shoup became a stockman in Galesburg, Illinois, before joining the gold rush to Pike's Peak in 1859. He was a merchant in Denver, a member of the Colorado Volunteers during the Civil War, a colonel in the Plains Indian cavalry, and a member of the Colorado constitutional convention. He established a store in Virginia City, Montana, in 1866, opened another store in Leesburg, Idaho, later the same year, and in 1867 settled permanently in Salmon. He maintained a large cattle herd in addition to his store. In politics he made significant contributions at many levels. He was one of the original Lemhi County commissioners in 1869 and county superintendent of schools beginning in 1872, and he was elected to the legislature in 1874 and 1878. He served on the Republican National Committee from 1880 to 1884, and again in 1888. He personally prepared an Idaho exhibit at the New Orleans exposition of 1884-85.

When Shoup was elected senator on December 18, 1890, he relinquished his governorship to Lieutenant Governor Willey. In the meantime, Shoup managed the transition from territory to statehood with great skill. He was also effective in the Senate, where he served until 1900. When the time came to nominate an Idahoan for Statuary Hall in the national capitol, Shoup was chosen and his statue installed in 1910. His statue was joined in 1948 by that of Senator William E. Borah.

The new state of Idaho had sixteen counties. They were, in the order of founding:

Digitized by Google

County	Date of Founding
Shoshone	1861
Nez Perce	1861
Idaho	1861
Boise	1863
Owyhee	1863
Oneida	1864
Ada	1864
Lemhi	1869
Bear Lake	1875
Cassia	1879
Washington	1879
Custer	1881
Kootenai	1881
Bingham	1885
Latah	1888
Elmore	1889

The first four of these were created when Idaho was part of Washington Territory. The others were organized as new settlements spread a significant distance from the existing county seat.

The creation of Latah County was so unusual that it deserves comment. In the 1870s pioneers began to settle the upland plateau known as the Palouse country. All the open prairie land north of the Clearwater River, in Nez Perce County, was settled and the towns of Genesee and Moscow were founded. Moscow soon rivaled Lewiston, the county seat, in population and business enterprise.<sup>4</sup> The Moscow people wanted a division of Nez Perce County, and a bill was eventually passed by the legislature submitting the question of county division to the voters. County division was defeated, but the citizens of Moscow were undaunted. They carried the fight to the U.S. Congress, which passed a law on May 14, 1888, to create the new county of

Creative Commons Attribution-NonCommercial-ShareAlike / http://www.hathitrust.org/access\_use#cc-by-nc-sa

Generated on 2013-11-19 17:40 GMT / http://hdl.handle.net/2027/mdp.39015032840459

Latah. This was apparently the only time that a new county has been created by an act of Congress.<sup>5</sup> Congress not only set the boundaries and located the county seat at Moscow but also designated the county commissioners and authorized them to sell bonds to erect a courthouse and jail.

One of the first official acts of Idaho was to establish a state seal. Designed by Emma Edwards Green, it was adopted by the first legislature on March 14, 1891. Mrs. Green's explanation for the state seal design was as follows:

The question of Woman Suffrage was being agitated somewhat, and as leading men and politicians agreed that Idaho would eventually give women the right to vote, and as mining was the chief industry, and the mining man the largest financial factor of the state at that time, I made the figure of the man the most prominent in the design, while that of the woman, signifying justice, as noted by the scales; liberty, as denoted by the liberty cap on the end of the spear, and equality with man as denoted by her position at his side, also signifies freedom. The pick and shovel held by the miner, and the ledge of rock beside which he stands, as well as the pieces of ore scattered about his feet, all indicate the chief occupation of the State. The stamp mill in the distance . . . is also typical of the mining interest of Idaho. The shield between the man and woman is emblematic of the protection they unite in giving the state. The large fir or pine tree in the foreground in the shield refers to Idaho's immense timber interests. The husbandman plowing on the left side of the shield, together with the sheaf of grain beneath the shield, are emblematic of Idaho's agricultural resources, while the cornucopias, or horns of plenty, refer to the horticultural. Idaho has a game law, which protects the elk and moose. The elk's head, therefore, rises above the shield. The state flower, the wild Syringa or mock orange, grows at the woman's feet, while the ripened wheat grows as high as her

shoulder. The star signifies a new light in the galaxy of states.... The river depicted in the shield is our mighty Snake or Shoshone River, a stream of great majesty.... As Idaho was a virgin state, I robed my goddess in white and made the liberty cap on the end of the spear the same color.... The "Light of the Mountains" is typified by the rosy glow which precedes the sunrise.<sup>6</sup>

Five events following shortly after the granting of statehood had a permanent impact on the forty-third state. The first was the opening of the University of Idaho at Moscow on October 3, 1892. As the state land-grant college, the university established an agricultural experiment station, College of Engineering, state normal school, and school of home economics. The next year, 1893, the state founded two additional state normal schools one at Lewiston, the other at Albion.

The second event was the invitation to Idaho to prepare an exhibit for the Columbian Exposition in Chicago in 1893. The legislature appropriated \$50,000 (private contributions boosted the total to \$100,000), commissioners were appointed from each county, and George Manning of Post Falls and John A. Stearns of Nampa were appointed national commissioners. The three members of the national Board of Lady Managers were Mrs. Joseph C. Straughan, Boise; Mrs. A. E. M. Farnum, Post Falls; and Mrs. Louise L. Barton, Moscow. The Idaho Building reflected frontier design and material-a large, rustic log cabinand was intended to represent the varieties of timber, stone, marble, and brick in the state. All the logs and other materials were shipped from Idaho. The mining exhibit was particularly outstanding, with samples of the silver, gold, lead, zinc, and other metals; precious stones, marbles, salts, and all the paraphernalia used in mining were prominently displayed. Agriculture was represented by fruits, vegetables (including potatoes and sugar beets), grains, wool, and animals. The women exhibited their needlework, from embroidered portières (draperies),

tablecloths, and bedspreads to hose, lace, and fans. There were also drawings, paintings, wood carvings, and jewelry.

The Columbian Committee also confirmed the syringa as Idaho's state flower. The flower has four white petals and a yellow center and flourishes in the mountainous regions of Idaho. In 1931 the legislature officially recognized the syringa, giving it the statutory distinction that it had held by common consent since 1890.

The third significant event after statehood was the elimination in 1895 of the anti-Mormon Test Oath for voting and holding public office. The 20,000 or more Mormons in Idaho had not attempted to vote in the state's first election, but the crusade against the old polygamous families had continued.<sup>7</sup> John Codman, a nationally known reporter and summer resident of Soda Springs during some of the 1880s, complained of "the frequent and painful scene which justly arouses indignation" in which old men were dragged to prison "for no other cause than an occasional visit, in open daylight, or taking of a meal sometimes in the house of a plural wife."<sup>8</sup>

On September 26, 1890, Wilford Woodruff, president of the Church of Jesus Christ of Latter-day Saints, issued a manifesto that signaled a cessation of the performance of plural marriages, at least in the United States. The manifesto was accepted by the high leadership of the church, then by an assembled body (general conference) of members in Salt Lake City. Idaho anti-Mormons, who had used polygamy as the basis for the voting restriction, now had to admit that the Test Oath was based not so much on polygamy as on the Mormon tendency to vote as a bloc.

The 1890 manifesto was later accepted as sincere and genuine by Presidents Benjamin Harrison and Grover Cleveland, who agreed that Mormons with plural wives might continue to live together though no new plural marriages were sanctioned, and the Saints must discontinue bloc voting and the church must stop all attempts to control political officers. In Idaho enforcement of the Test Oath would be continued until everyone could be sure that bloc voting would no longer be practiced. Under the influence of Dubois, the Idaho election act of February 25, 1891, retained the proviso that anyone who had been a member of the Mormon Church on January 1, 1888, still could not vote. For the moment Idaho anti-Mormons could continue to assume there would be no Mormon influence in Idaho politics.

Meanwhile, Mormon Church officials sought to eliminate church political influence. On June 10, 1891, the Mormon People's Party was dissolved, and the church undertook to achieve a more or less equal division of the Saints between the two national parties. Although nearly all Mormons had been Democrats since the Republicans had strongly repudiated them in 1856 (and again at each national convention thereafter), most Idaho Democrats had turned against the Mormons in 1884. Some Latter-day Saints could no longer tolerate the Democratic Party and were prepared to become Republicans. A few LDS leaders were friendly with James G. Blaine and other nationally prominent Republicans, and the economy of the Mormons favored the high tariffs proposed by William McKinley. Church authorities decided that to realize a 50-50 split of their members, church apostles who wished to become Republicans would declare so publicly; those who preferred to remain Democrats would keep silent. There was thus a gradual build-up of Republican loyalty. Mormon officers applied to President Harrison for amnesty on December 19, 1891.

On February 15, 1892, under the leadership of a new Boise attorney, William E. Borah—later son-in-law of William J. McConnell, the Republican candidate for governor—the Republican State Committee dropped criticism of the Saints and welcomed them into the party. The Democratic State Committee followed on March 5 with a statement that they were willing to let the Saints vote. A Republican state Supreme Court, however, on October 18, held that the Mormons were still ineligible

Digitized by Google

to vote under existing law. They would have to wait two more years.

Actions were taken to mitigate "the Mormon problem." Late in 1892 Senator Dubois endorsed amnesty for polygamists liable for prosecution before November 1, 1890. In December the Idaho Legislature considered proposals to repeal the Test Oath. One such proposal was passed February 23, 1893, and duly signed by Governor McConnell. Later that year, on October 23, Congress restored confiscated property in Utah to the Mormon Church. On July 16, 1894, an act to grant Utah statehood promised an end to the Mormon disabilities growing out of the national anti-Mormon movement.

In Idaho's 1894 elections, competition by both parties for the Mormon vote was intense. Temporary chairman of the Democratic State Convention was Bear Lake Mormon Joseph C. Rich. At the Republican rally in Paris on November 1 Dubois and William Budge, a leading Mormon in Bear Lake Valley, joined in an appeal to the Mormons to vote Republican. In fact, the Mormons divided almost evenly in the 1894 election.

Following the 1894 election, Republicans, Democrats, and Populists united to repeal the anti-Mormon Test Oath of 1885. By act of February 1, 1895, this vestige of anti-Mormon election practice finally was removed. Because the Mormons no longer voted unanimously as a bloc, non-Mormons were not tempted to vote unanimously against them. The Idaho anti-Mormon movement was over.

Or, at least, that was the expectation. But there was one more surge. Dubois's retirement from anti-Mormon activity lasted only a decade. In 1896 he emerged as a leader of the Silver Republicans, a position from which he made another transition in 1900 to take over Idaho's Democratic Party. Losing to William E. Borah's Idaho Progressive Republican Party in 1902, Dubois found a new cause in leading the national campaign to prevent the seating of Reed Smoot, a Mormon apostle who had been 431

elected U.S. Senator from Utah. In 1904 Dubois successfully insisted on an anti-Mormon plank in the national Democratic platform. But his anti-Mormon crusade ran into trouble because this time the Mormons could vote. Senator Borah ridiculed Dubois's anti-Mormon declarations:

Mr. Dubois dares not come before you this year and discuss his position on the inter-oceanic canal question, or the tariff question, or any of the questions in which you all are so vitally interested. Instead, he comes before you with a story about some Mormon bishop who back in 1869 married a third wife, and using that as a basis tries to make you ladies believe that you are in an imminent danger of becoming the third wife of some Mormon if you do not vote the Democratic ticket this fall.<sup>9</sup>

He followed with further charges against Dubois:

When I said that Mormonism was not a political issue, I did not mean that Senator Dubois could not discuss it. He will discuss it, for the very reason that it is not a political question nor a political issue, as he does not propose to discuss the political issues that are involved in this campaign...

Suppose that in his excitement, when the frenzy of moral ecstasy was upon him that he would have declared for the ten commandments, would there have been any political discussion?... Suppose somebody should have told him that there was such a thing in the Bible as a Sermon on the Mount, and that he would have declared in favor of that, would it have raised a political controversy? The reason why it cannot be a political question, ladies and gentlemen, is the simple fact that you cannot find a political organization in this state that is in favor of polygamy.<sup>10</sup>

In 1906, Borah replaced Dubois as one of Idaho's senators. Although he had lined up a Senate committee majority against

Reed Smoot on June 1, 1906, Dubois lost that battle as well and Smoot went on to serve thirty years in the U.S. Senate. Efforts to get the courts to prevent Idaho Mormons from voting on constitutional grounds failed on March 24, 1908. Idaho's constitution still contained the anti-Mormon Test Oath (finally removed in 1982), but the Supreme Court held that as long as the Saints refrained from plural marriage there was no legal impediment to their voting, holding public office, and serving on juries. More binding was the provision that guarantees "perfect toleration of religious sentiment."

The fourth significant event after statehood was the adoption of woman suffrage in 1896. When women were granted the vote in Wyoming Territory in 1869 and in Utah the next February, an alert legislator from Malad, Dr. Joseph William Morgan, introduced a similar bill in the Idaho legislature. Morgan had emigrated with his family from Great Britain to the Salt Lake Valley, then to the Mormon community of Malad. Representing Oneida County, which contained most of the Mormon residents in the territory, the thirty-two-year-old physician introduced the bill on December 29, 1870. On the third reading the vote was a tie, 11 to 11, which meant defeat. The legislators tried to make a joke out of it by placing Morgan in charge of food and drink for Ladies' Day at the legislature. If the Idaho House had passed the bill, which it came so close to doing (council leaders said they would have approved it, and acting governor E. J. Curtis said he would have signed it), Idaho would have been the third territory to grant women the franchise.<sup>11</sup>

In the years that followed there was little suffragist agitation. Suffrage lecturers did not come into the territory until after the railroads were completed in the 1880s and 1890s. The principal objection to the proposition when it was mentioned was that enfranchising women would give the Mormons more political power. In 1870 Idaho had nine men for every woman, but the Mormon communities had approximately as many women as 433

men. The suffrage question was not a partisan issue, however; there were supporters and opponents in both parties.

The principal advocate appears to have been the *Idaho* Statesman, a Boise-based paper affiliated with the Republican Party. Both founder-editor Milton Kelly and his wife were strong advocates; Mrs. Kelly was sometimes referred to as the "pioneer suffragist of Idaho." William Balderston, who edited the Statesman in the 1890s, was an officer of the Equal Suffrage Association of Idaho. A number of Idahoans subscribed to *The New Northwest*, a weekly newspaper published by Abigail Scott Duniway of Portland in behalf of woman suffrage. Duniway occasionally visited Idaho to give lectures and solicit subscribers. In July 1876 she spoke in Idaho City, Placerville, Silver City, and twice in Boise. Another lecture series was given in Lewiston in 1879, and others were presented in a score of Idaho cities in 1881, 1885, and 1886.

Duniway was invited to speak to the Idaho House of Representatives on January 11, 1887. Her talk was persuasive to some, but in a subsequent vote on the bill the proposal lost by 10 to 14. Duniway was attracted to Idaho. She and two of her five sons filed on federal land and started a livestock ranch in Idaho's Lost River country (in Custer County). She lived there during part of 1887, pausing en route to lecture in Hailey and Ketchum, and she was at the ranch part of each summer thereafter; but, active in the suffrage campaign, she spent most of the year in Portland.

Duniway believed that the chief problem in obtaining suffrage was the energetic lobbying of the Women's Christian Temperance Union, which moved into Idaho in 1883. The Union was interested in suffrage as a springboard to achieving its goal of Prohibition. Recognizing that the liquor interests and miners of Idaho would never support suffrage if it meant the probability of Prohibition, Duniway found herself arguing against the W.C.T.U.

When word came to Duniway that Idaho's constitutional con-



vention, meeting in Boise in the summer of 1889, had been petitioned by the W.C.T.U. to include in the constitution a clause prohibiting the sale of liquor and one enfranchising women, she knew both would fail when associated together. She rushed to the convention to convince the delegates that temperance and suffrage were not inexorably tied. Her efforts failed to persuade, and neither clause for Prohibition or for suffrage was included in the constitution.<sup>12</sup>

After statehood came, various groups of women committed their efforts to suffrage. The Idaho Women's Christian Temperance Union, led by Henrietta Skelton and Rebecca Brown Mitchell, continued its suffrage work despite Duniway's and others' objections. Mormon women, having experienced suffrage in Utah Territory from 1870 and having had Congress deprive them of the vote in 1887 as a part of the same anti-Mormon campaign conducted by Dubois, worked steadfastly for suffrage. Emmeline B. Wells, editor of the Woman's Exponent in Salt Lake City, a friend of Susan B. Anthony and other national suffrage leaders and a staunch advocate of women's rights, visited Idaho frequently. Her daughter Melvina (Mrs. W. W.) Woods lived in Wallace, where her husband, a major in the Civil War, was a lawyer and judge. On the way to and from Wallace, Wells-who was an officer of the Women's Relief Society of the LDS Church-stopped to give suffrage lectures to various Mormon and other groups. Emily S. Richards, also a Relief Society officer and national suffrage leader, was another Utahan who went to Idaho to spread the message of equal suffrage. Both women distributed suffrage literature and left money to support local campaigns.

In 1893 the first woman suffrage organization in Idaho was formed by Elizabeth Ingram, a schoolteacher in Hagerman, and her friends and neighbors. In 1894 the Idaho Populist Party announced its support of an amendment in favor of women suffrage; so did the Republican and Democratic parties. Following the 1895 convention of the National American Woman Suf435

frage Association in Atlanta, Georgia, Abigail Duniway and William Balderston launched a campaign for suffrage. Within a few months, the NAWSA sent Emma Smith DeVoe of Illinois to Idaho to manage the campaign. Melvina "Mell" Woods was assigned to assist her. DeVoe and Woods traveled to twenty-two settlements in the state, from Hope and Rathdrum in the north to Paris and Montpelier in the south and Eagle Rock in the east, organizing suffrage clubs as they traveled. Approximately thirty clubs were established on these tours. In November delegates from these clubs in eight counties met in Boise to form the Idaho Equal Suffrage Association as an auxiliary of the NAWSA.

In the spring of 1896 Laura M. Johns, of Salina, Kansas, a national organizer of the NAWSA, went to Idaho to direct the campaign. She would guide the operation in southwest Idaho from Boise; Blanche (Mrs. Marcus J.) Whitman of Montpelier was assigned to rally the predominantly Mormon communities in the Southeast; Helen Young of Wallace (one of Idaho's few women lawyers and possibly also a Mormon), would take charge of north Idaho. Their arguments included the following: the experience with female voting in Wyoming, Utah, and Colorado (which granted female suffrage in 1893) had been "altogether good and nothing evil"; "our Republic believed in no taxation without representation; white, native-born women should be at least politically equal with native-born Chinese and Indian men; the ballot is a badge of equality in all classes."<sup>13</sup>

The association's secretary, Eunice Pond Athey, wrote to prominent Idaho businessmen and political leaders requesting statements and endorsements. William E. Borah, the rising young statesman, was invited to speak to the 1896 equal suffrage convention held in Boise the first three days of July. National leader Carrie Chapman Catt attended, as did Emily Richards from Utah. Emphasis was put on the moral righteousness of the amendment. When the election was held, committees of women were stationed near the polling places with yellow suffrage banners and circulars beseeching men to "Remember

Original from UNIVERSITY OF MICHIGAN

Creative Commons Attribution-NonCommercial-ShareAlike / http://www.hathitrust.org/access\_use#cc-by-nc-sa

Generated on 2013-11-19 17:40 GMT / http://hdl.handle.net/2027/mdp.39015032840459

the Amendment." There was little organized opposition. The amendment carried by 12,126 in favor and 6,282 against. Every county except Custer reported a majority in favor. The southeastern Mormon-dominated counties (Bannock, Bear Lake, Bingham, Cassia, Fremont, and Oneida) showed 77 percent favorable; other counties, where there were large numbers of single men, showed an average of slightly over 60 percent in favor.

Even with the successful vote the struggle was not over. The state board of canvassers ruled that the amendment was defeated because it had not received a majority of all votes cast in the election, just a majority of those voting on the amendment. An appeal was carried to the Idaho Supreme Court by two lawyers who donated their services, Borah (who had spoken out in favor of the amendment) and James H. Hawley (who as a legislator had voted for Dr. Morgan's bill in 1871). On December 11, 1896, the judges ruled unanimously in favor of the amendment. Thus Idaho became the fourth state to extend full voting privileges to women. Borah and Hawley would be greatly appreciated by equal-suffrage women in their subsequent careers, Borah as senator and Hawley as governor.

The convention of the National Woman's Suffrage Association held in 1897 at Des Moines, Iowa, celebrated Idaho's victory. Reasons listed for the success of woman suffrage in Idaho included:

First, the fact that within the state a large colony of people reside who were formerly residents of Utah at the time the women were voting there and who were then converted to the measure; second, the educational and organizational work of the national committee; third, the labors of the various branches of the Idaho Association; fourth, the political endorsement by all political parties.<sup>14</sup>

The delegate from Idaho, Mell Woods, was applauded as she and her mother were called to the platform for a "mother and daughter enfranchised" fanfare.<sup>15</sup> Woods continued to attend the national suffrage conventions for several years thereafter.

Women were soon elected to and made a visible impact in public offices. In 1897, only a few months after the adoption of suffrage, Rebecca Mitchell of Eagle Rock was elected as the first woman legislative chaplain. The next year, Permeal J. French was elected state superintendent of public instruction, and for the next thirty-five years women occupied that office. The same year, Idaho elected three women to the legislature: Clara Campbell, Republican of Boise; Hattie Noble, Democrat of Idaho City; and Mary A. Wright, Populist of Rathdrum. Four women were elected county treasurers, fifteen were chosen county superintendents of schools, and three were made deputy sheriffs. Within two decades from the time woman suffrage was adopted, the legislature passed, at the urging of women legislators and lobbyists, acts that prohibited child labor, gave married women the same right to control and dispose of their property as married men, required saloons to close on Sunday, established a state library commission, increased support for libraries, provided a domestic science department at the University, established an industrial reform school, and made gambling illegal.<sup>16</sup>

Idaho had met an obligation to half its citizens. But there was one other obligation, one to the nation, that was soon to come. The fulfillment of this obligation was the fifth important event that occurred soon after statehood. When the United States declared war against Spain on April 25, 1898, President William McKinley called for 125,000 volunteers. Governor Frank Steuenenberg (elected in 1896 to replace Governor McConnell) confidently offered an Idaho regiment, and in less than three weeks the First Idaho Regiment of infantry Volunteers was organized and mustered into the federal service at Camp Stevenson in Boise. Company A was from Canyon County; Company B, Lewiston area; Company C, Grangeville; Company D, Latah; Company E, Fremont and Bonneville; Company F, Shoshone

County; Company G, Pocatello; and Company H, Boise. The commander of the regiment was Lieutenant Colonel John W. Jones, formerly of the Confederate army and more recently publisher of the *Idaho News* in Blackfoot. Private businesses, caught up in the jingoistic atmosphere of the times, encouraged enlistment. The Bunker Hill and Sullivan Mining Company, for example, offered each employee who enlisted \$100, with a promise of employment upon his return. A group from Salmon, organized as Shoup's Rangers, intended to seek service with the Rough Riders of Theodore Roosevelt, but they did not reach Tampa Bay in time to get aboard the ships bound for Cuba.

The 672 members of Idaho's regiment assembled in Boise on May 2 and participated in a mammoth parade on May 19. The entire community turned out, and schoolchildren covered the streets with spring flowers. The next day the soldiers paraded in Portland. Arriving in San Francisco on May 22, the men were treated more like conquering heroes than "poor, ragged, dustbegrimed privates."<sup>17</sup>

The troops were on board ship on June 26, 1898, and arrived at Parañaque, near Manila, on August 6. Their first assignment was to guard army supplies from the natives during the battle for Manila. They did outpost and patrol duty throughout the fall and winter of 1898-99. On February 4, 1899, Emilio Aguinaldo's Filipino army made a desperate effort to liberate their nation in what was called the Philippino Insurrection. Idaho troops were called into service in the Battle of Santa Ana. The Americans were outnumbered two to one, but the 1,500 Idaho and Washington troops rashly charged the 10,000 well-fortified and wellarmed Filipinos. Major Daniel W. Figgins (Idaho's adjutant general), who was in charge, was asked if he could not stop his men. "No, I cannot," he replied. To this General Charles King, brigadier general of volunteers in the war, responded: "Then I will give them a command they will obey." Raising his voice, he yelled, "Go it, you damned Idaho savages, go it." As he lowered

his sword and settled back in his saddle, he commented: "There goes the American soldier, and all hell can't stop him."<sup>18</sup>

By noon the Idaho and Washington volunteers had captured Santa Ana. They fought again at Caloocan on February 10-11 and at Guadalupe on February 16-18, and participated in the fighting at Santa Cruz during the Laguna Bay campaign in April. Thirty-four men, including Major Edward McConville of Lewiston, were killed in action or died in army service during the war. The men were ordered home on July 29; when they reached San Francisco, Governor Steunenberg and about 100 other citizens of the state were there to greet them.

The State of Idaho had started auspiciously. The university and two state and four private teachers colleges were in operation, the state had gained favorable publicity at the Chicago Columbian Exposition, anti-Mormonism had been shelved at least temporarily, woman suffrage had been adopted, and the state's citizens had achieved recognition in the Spanish-American and Philippine military engagements. The principal roadblock for the citizens was confrontation with a debilitating economic depression.

## CHAPTER EIGHTEEN: SOURCES

I have relied rather heavily on Beal and Wells, *History of Idaho*, 1:597-611, 2:2-118. Other Idaho histories have sections and chapters dealing with this period. Histories of the West and Pacific Northwest likewise mention Idaho statehood. Particularly good is Schwantes, *The Pacific Northwest*, 207-17.

Specialized sources and studies on the granting of statehood include: I. W. Hart, Proceedings and Debates of the Constitutional Convention of Idaho, 1889 (Caldwell: Caxton Printers, 1912); Colson, Idaho's Constitution; Ronald H. Limbaugh, Rocky Mountain Carpetbaggers: Idaho's Territorial Governors, 1863–1890; Dennis L. Thompson, "Religion and the Idaho Constitution," Pacific Northwest

Quarterly 58 (October 1967):169-78; Merle Wells, "Idaho's Season of Political Distress: An Unusual Path to Statehood"; Leo W. Graff, Jr., The Senatorial Career of Fred T. Dubois of Idaho, 1890-1907 (New York: Garland Publishing, 1988); David L. Crowder, "Pioneer Sketch: George Laird Shoup," Idaho Yesterdays 33 (Winter 1990): 18-22; Margaret Lauterbach, "A Plentitude of Senators," Idaho Yesterdays 21 (Fall 1977):2-8; Merle W. Wells, "The Idaho Admission Movement, 1888-1890," Oregon Historical Quarterly 56 (March 1955):27-46; and Clyde A. Bridger, "The Counties of Idaho," Pacific Northwest Quarterly 31 (April 1940):187-206.

Idaho's participation in the Chicago Columbian Exposition of 1893 is discussed in Don Hibbard, "Chicago 1893: Idaho at the World's Columbian Exposition," *Idaho Yesterdays* 24 (Summer 1980):24-29; and James M. Wells, *Idaho at the World's Columbian Exposition* (Boise: Statesman Printing, 1892).

The decline of the Idaho anti-Mormon movement in the 1890s is analyzed in Wells, Anti-Mormonism in Idaho, 1872-92.

The adoption of woman suffrage is treated in the Minute Book of the Idaho Equal Suffrage Association, Idaho State Historical Society, Boise; T. A. Larson, "Idaho's Role in America's Woman Suffrage Crusade," Idaho Yesterdays 18 (Spring 1974):2-15; T. A. Larson, "Woman's Rights in Idaho," Idaho Yesterdays 16 (Spring 1972): 2-19; "The Suffrage Idea in Idaho," in Beverly Beeton, Women Vote in the West: The Woman Suffrage Movement, 1869-1896 (New York: Garland Publishing, 1986), 116-35; William Balderston and Eunice Pond Athey, "The Idaho Woman Suffrage Campaign," in Susan B. Anthony and Ida Husted Harper, eds., The History of Woman Suffrage, 4 vols. (Rochester, 1902), 4:589-97; Abigail Scott Duniway, Path Breaking: An Autobiographical History of the Equal Suffrage Movement in Pacific Coast States, 2d ed. (1914; repr., New York: Kraus Reprint Co., 1971); Ruth Barnes Moynihan, Rebel for Rights: Abigail Scott Duniway (New Haven, Conn.: Yale University Press, 1983); and Helen Krebs Smith, The Presumptuous Dreamers (Lake Oswego, Oregon: Smith, Smith and Smith Publishing Company, 1974).



91.

93.

91. President of the Idaho constitutional convention of 1889 was William H. Clagett, a pioneer of Shoshone County. ISHS 1102.

92. First elected governor of Idaho was George L. Shoup, who served 1890-91 until his election as United States senator. Shoup's statue is in Statuary Hall in the national Capitol. ISHS 1332.

93. William J. McConnell served as governor of Idaho, 1893-97. An early pioneer, he authored a book on the Early History of Idaho and was father-in-law of Senator William E. Borah. ERICKSON, MOSCOW, PHOTOGRAPHER, UIL 3-148B.

94. Designer of the seal of the State of Idaho was Emma Edwards Green. ISHS 71-72.1.

92.


94.



95.

95. Members of the Idaho Legislature posed for an official photo on the steps of the old Territorial Capitol in Boise in 1895. LDS CHURCH ARCHIVES PH 578.

Digitized by Google



96. Although begun in 1905, the state Capitol, modeled after the national Capitol, was not completed until 1920 at a cost of \$2 million. UIL 6-22-4.

Digitized by Google

## STATEHOOD



97.

97. Idaho proudly furnished troops to fight in the Spanish-American War. Here Idaho soldiers hang a Spaniard in effigy on May 3, 1898. GILBERT, PHOTOGRAPHER, UIL 6-5-5.

Digitized by Google



98. University of Idaho cadets march down Main Street in Moscow in May 1898 prior to their departure for the Philippines. UIL 6-5-3B. 99. Idaho women pack a box of supplies to send to their "boys" in the Philippines in 1898. UIL 6-5-11.


Original from UNIVERSITY OF MICHIGAN

446





100. A leading promoter of woman suffrage in Idaho was Abigail Scott Duniway. ISHS 461.



101. A group of both whites and Native Americans participated in a flag ceremony at Orofino on July 4, 1899. ISHS 2779.

Digitized by Google

## CHAPTER NINETEEN

# Depression, Silver Politics, and Violence

WHATEVER the social, cultural, and political reforms Idaho had adopted after 1890, the economic picture was bleak. First, there was a mild economic decline from July 1890 to May 1891 produced by the failure of the great English banking house of Baring Brothers of London. This started a drain on the United States gold reserve that became increasingly critical. That was followed by a financial panic in 1893 that shattered the mining prosperity of the 1880s and ushered in the worst depression the nation had experienced to that time.

The panic started in March 1893 when the Philadelphia and Reading Railroad Company and National Cordage Company went bankrupt, and the New York Stock Exchange agonized over the greatest selling spree in its history. In April the United States gold reserve fell below the \$100 million mark, considered a safe minimum. Foreign investors were selling securities for gold, and gold was leaving the United States at an unprecedented rate. The market collapsed, banks called in their loans,

449

Digitized by Google

and credit was not available. One great railroad after another went into receivership—the Erie, Reading, Northern Pacific, Union Pacific, and Santa Fe. Mills, factories, and mines shut down nearly everywhere. By the end of 1893 some six hundred banks, more than fifty railroads, and about 15,000 businesses had gone into bankruptcy.

The depression hit Idaho immediately. The banks in Wardner and Wallace closed in mid-April; three Spokane banks closed on June 6 and another two in July. The Boise clothing firm of T. C. Early failed in April; the Small and Colby Lumber Company in Kingston went broke in May; and P. H. Michael's cigar factory in Boise went up in smoke in August. The most noteworthy failure was the McConnell-Maguire Company of Moscow —the largest mercantile in Idaho—whose founder and principal stockholder was William J. McConnell, governor of Idaho from 1892 to 1896. Mining areas were also severely affected. Bunker Hill and Sullivan, Idaho's foremost silver-lead producer, curtailed operations on March 1; Custer County mines discontinued operations. Hundreds of unemployed men walked the streets. The Idaho Daily Statesman reduced its pages by half, and the *Pocatello Herald* simply quit publishing.

The impact of the depression on agriculture is suggested by the prices paid Idaho's farmers. Wheat, which had sold for \$.82 a bushel in 1892, was down to \$.36 in the fall of 1893. Corn was \$.21. Apples sold for \$.02 a pound, cabbage for \$.02, potatoes for hardly more than \$1.00 for a hundred-pound sack. Eggs were \$.10 a dozen.

## SILVER POLITICS

Surrounded as he was by conservative financiers and business moguls, President Grover Cleveland had a simple solution: repeal the Sherman Silver Purchase Act of 1890 and maintain the gold standard. This approach clashed with the firm belief of

Idaho's silver miners and Populists that the real culprit was the "Crime of '73" that demonetized silver and reduced the circulating medium. Idaho's silver mines also suffered from the demonetization of silver in Europe and India. Westerners supported free and unlimited coinage of silver at a ratio of sixteen ounces to one of gold. They saw free coinage of silver as one hope of relief from currency contraction and declining prices and credit.

When Cleveland called a special session of Congress to repeal the Sherman Act, Idahoans were outraged. Silver rallies were held in Ketchum, Hailey, Moscow, Boise, Silver City, and Pocatello, each of which passed resolutions similar to those a large crowd of angry dissidents adopted at Ketchum on July 10, 1892:

WHEREAS, The gold bugs and money monopolists of the world have conspired to demonetize the chief element of American currency, and thereby contracting the money of the nation to an amount entirely insufficient and inadequate for the needs of trade and commerce, and sacrificing the products of American labor and American industry for the enhancement of gold and the enrichment of money lenders, and

WHEREAS, In his limited vision, and deluded by the interest sharks and money brokers of England and America, the President of the United States has issued a proclamation convening Congress in extraordinary session on the 7th of August for the purpose of absolutely demonetizing silver by the repeal of the Sherman Act, and

WHEREAS, We believe the free and unlimited coinage of silver, at a ratio of 16 to 1, would relieve the financial distress now prevailing throughout the country, and restore prosperity to our people; therefore be it

Resolved, That we, the people of Ketchum and the Upper Wood River Mining District, in mass meeting assembled, are unalterably opposed to the repeal of the legislation commonly known as the "Sherman Act" of 1890, except, that such legislation which repeals said act shall provide for the continued coinage and use of silver upon terms more favorable to the advocates of free coinage of silver than the measure proposed to be repealed, and our members in Congress are requested to adhere to the policy herein outlined.<sup>1</sup>

The repeal of the Sherman Act had little beneficial impact on the nation. The drain on the gold reserve continued, and so did the mounting depression. The editor of the *Idaho World* (Idaho City) wrote that Cleveland was a "thick-skulled, big-necked, beefy Mogul, who is not satisfied with present deplorable conditions which already bring the people to the verge of starvation, but seeks to make these conditions infinitely worse."<sup>2</sup>

Cleveland's action split the Democratic Party; liberals prepared to take control of the party in the 1896 convention. By January 1894 the gold reserve was down to \$62 million. Alarmed, the President conducted a \$50-million bond sale, followed by a second in November. In February 1895 the president relied upon a syndicate headed by New York banker J. Pierpont Morgan to buy \$65 million in bonds, half subscribed by overseas investors who would pay in gold. Westerners, in particular, were indignant at this "sellout" to eastern financial interests. In any case, the depression deepened. Railroad construction fell off, factory workers lost their jobs, wages were cut, and farmers' markets declined. In 1894 approximately 20 percent of the nation's workers were unemployed. Almost no city provided work relief, and the federal government had no programs to provide help.

Jacob S. Coxey, a well-to-do businessman in Ohio, proposed a plan of federal work relief on public roads to be financed by an issue of \$500 million in legal-tender Treasury Notes (like the greenbacks Lincoln had issued during the Civil War). When Congress refused to pass it, Coxey declared: "We will send a petition to Washington with boots on."<sup>3</sup> "Coxey's Army," as it

was called—about 300 destitute men and a few sympathizers marched peacefully from Ohio to Washington and paraded in protest on May Day 1894. Some twenty other "industrial armies" started for Washington in 1894 from Boston, Seattle, San Francisco, Los Angeles, and elsewhere, and more than 1,200 men eventually arrived.

Five of the largest of these "industrial armies" originated in the Pacific Northwest, which had been devastated by the depression. Beginning the second week of May they moved eastward across Washington, Oregon, and Idaho. The Portland army, led by stonemason S. L. Scheffler, followed the Union Pacific route across the southern part of the state through Weiser, Payette, Caldwell, Nampa, Pocatello, and Montpelier. Three Washington armies followed Northern Pacific and branch lines through northern Idaho to Helena. Unemployed and blaming their predicament on bankers and wealthy businessmen, they often hitched rides on passing trains. As they "landed" in various communities, residents, feeling compassion and wishing them well in their hope of "waking up" Congress, often provided food, clothing, money, and "three rousing cheers." This was true in Bonners Ferry, Wallace, Weiser, and indeed most Idaho towns. People were not convinced that it was a crime to steal rides or even a train. "Stealing trains," wrote the editor of the Spokane Chronicle, "is almost as popular as stealing railroads was a few years ago."<sup>4</sup> The Southern Pacific granted charity rates for their travel. The Union Pacific and Northern Pacific, however, forced into bankruptcy by the exigencies of the depression, refused to provide special rates and consistently appealed to judges to enjoin industrials from stealing rides on their trains.

When the advance guard of Scheffler's army moved from Oregon into Idaho, the Union Pacific threw them off its cars with a judge's injunction. They would be arrested if they tried to reboard. They were stranded in Caldwell, whose townspeople were angered that the railroad had brought the men into town and refused to take them out. After two days of complaint, Union Pacific agreed to haul them out, and they headed for Pocatello. Citizens there had collected 400 pounds of meat and 400 loaves of bread; but when city officials learned that 250 men were coming, they urged Union Pacific to take them through without stopping. Townspeople sent the provisions on to McCammon, where Sheffler's Coxeyites picked them up before they left for Montpelier. Union Pacific officials decided the time had come for a showdown, so they ordered their crews in Montpelier to sidetrack all trains carrying Coxeyites. The protesters were stranded again. The next day, May 13, about fifty of the men, some of whom were unemployed engineers and firemen, decided that if the railroad would not haul them they would haul themselves. They stole an engine and steamed out of Montpelier into Wyoming near Cokeville, about thirty miles away. They left the engine and camped in the sagebrush.<sup>5</sup>

The next morning the industrials who were still stranded in Montpelier decided to follow the example of the advance guard, but as they clambered aboard an engine they saw a special train carrying U.S. Marshal Joseph Pinkham, the U.P. division superintendent, and thirty deputies. The officials told the Coxeyites that anyone stealing a train would be shot. On the same day the mayor and other citizens of Montpelier held a town meeting and demanded that the marshal and U.P. superintendent allow the Coxeyites to move on. The marshal said his hands were tied, and he solicited community help in arresting the men and setting them up for trial in Boise. A saloonkeeper jumped to his feet and announced that he would never help arrest men whose only crime was that they were broke.

When several deputies resigned rather than make the arrests, the marshal and superintendent decided to avoid a "general killing" by allowing the men to go on. The Coxeyites took an engine and five empty boxcars and steamed off to join their com-

Generated on 2013-11-19 17:40 GMT / http://hdl.handle.net/2027/mdp.39015032840459

rades in Wyoming. The U.S. marshal and his deputies in Wyoming surprised the advance group near Cokeville and the main group at Green River. Reinforced by 275 soldiers rushed from Fort Russell, near Cheyenne, they confined 150 men and took them in sealed coaches to Fort Boise. They picked up a few who had been taken into custody in Pocatello and arrived in Boise on May 19 with 158 prisoners. There was no room in jail, except for organizer Scheffler and two or three others, so they put the prisoners in a roundhouse and empty boxcars. The men immediately sent a protest to Governor William J. McConnell, who visited the prisoners and complained that they were crowded like wild cattle into a pen without sleeping and sanitary accommodations. He insisted they be furnished with beds and blankets. Union Pacific wanted the whole group jailed; others wanted them slapped on the wrist and released on promise they would steal no more rides. After a trial of several days, Judge James H. Beatty called the movement a conspiracy, found every defendant guilty of contempt of court, and sentenced every one to prison. He suggested that the marshal consider releasing Coxeyites in groups of five to ten and having the Union Pacific transport them back to Portland.

Judge Beatty ordered the marshal and his deputies to construct and operate a special prison in the sagebrush wilderness where the Union Pacific crossed the Snake River from Idaho into Oregon. On June 12 the men, now totaling 184 (others had been caught and imprisoned), were taken to "Camp Pinkham." Deputies armed with rifles and sixshooters herded the men into ten waiting boxcars, the doors were nailed shut, and the special train of twenty cars carried the industrials, two infantry companies, Pinkham and his thirty deputies, and lumber for housing to the camp. The men were released in small groups until September 1, when the last man was freed. Union Pacific transported all of them to Portland.

Such harsh treatment was not unusual. In mid-August, after

other industrials had camped along the Potomac River opposite Washington for several weeks, the governor of Virginia dispatched state militia to destroy their shantytown and drive the men into the District of Columbia. There officials furnished them free transportation to the Midwest.

The wholesale imprisonment of western Coxeyites during June in Idaho ended the crusade, but an impression had been made on the nation's conscience. The poor working class had lost out to big business. The nation was willing to offer federal protection for railroads, but not federal assistance to the needy. This attitude would not change until the New Deal programs of the 1930s. Government authorities and businessmen of the time were fearful of riot, revolution, and violence. Management resorted to preventive violence, employed secret police, and secured injunctions from friendly courts. In some cases federal troops were used to crush striking workers. The administration's primary remedy for the widespread suffering and disorder, it seemed, was to maintain the gold standard.

Idaho's politics were especially affected by three results of the depression: the organization of the Populist Party, the split of the Republicans into Silver Republicans and Republicans, and the silverites' and inflationists' take-over of the Democratic Party.

Populism was a major third-party movement of the 1890s. Farmers, interested in regulating railroads and other public utilities, had formed the National Grange and other alliances and leagues. Laborers had formed the Knights of Labor (of which north Idaho unions were a part) to protect their interests. Idealists had formed Single-Tax Clubs and Bellamy Nationalist Clubs. All of these joined together in Kansas in 1890 to form the People's Party, and Populism was a natural derivative. The organization moved into other Great Plains states and the Northwest and was a viable political force. The National People's Party called for government ownership of the nation's railroads

and telegraph and telephone systems; safe and sound national currency that would counter the deflationary trend; a graduated income tax; the return to the public domain of unsold land granted to railroads; a subtreasury system that would permit farmers to obtain government loans on stored crops; recognition of the right of laborers to organize; maximum eight-hour days for labor; and the direct election of United States Senators.

Idaho Populists, who first met in 1892, stood firm until 1904. In addition to national causes, Idahoans were angry at excessive steamship rates on the Columbia River system and the high prices Northern Pacific Railroad demanded for tracts from its land grant. Laborers complained about substandard wages, company-owned boarding houses, inadequate medical attention, and refusal to recognize unions. Moreover, free and unlimited coinage of silver was a universal objective—a rallying cry alike of Idaho's Democrats and Republicans. In the 1892 election the Populists won ten seats in the state legislature. The "Cleveland Depression" and the mistreatment of Coxey's army strengthened their appeal, but when the legislature met in 1894 the Populists were unable to push through any of their reforms. They did manage to delay the election of a Republican to the U.S. Senate until the fifty-second ballot.

When the earnest and gifted orator William Jennings Bryan ran for president in 1896, Idaho's Populists fused with the Democrats, as they did nationally, to support him and to nominate a state slate of offices divided equally between the two parties. Bryan, although losing a close election nationally, carried Idaho four to one, and the entire state Populist-Democrat ticket was swept into office. In the following legislative session the Populists accomplished almost nothing except that, after a great struggle, they secured the election of a political nonentity, Henry Heitfeld, to the United States Senate. In 1898 the Populists lost to the combined Democrat-Free Silver Republicans, who swept all offices at the state level and in all counties except 457

Shoshone, site of the Coeur d'Alene mining troubles of 1892 and the Populists' main source of strength. When the labor conflict of 1899 climaxed (as will be described later), the local union was destroyed and the Populists weakened. When the party failed to win in 1900, 1902, and 1904, it dissolved. As with the Coxeyites, the principal contribution of the Populists was to demonstrate that many Americans believed the federal government had some responsibility for the public welfare, something that would not happen until the 1930s.<sup>6</sup>

Not until 1897 did the economy improve significantly. Farm prices rose as the wheat crop in India failed. New gold discoveries in the Klondike and new methods of processing precious metals produced more gold and prices climbed. And the war with Spain over Cuba and the Philippines stimulated business and enhanced patriotism.

## THE PROGRESSIVE MOVEMENT

With the opening of the twentieth century many Americans became increasingly alarmed at the changes that had come with industrialization. Small businessmen, country bankers, farmers, clergymen, and newspaper editors spoke out against the political and economic controls exercised by privileged persons of wealth. Reformers demanded elimination of the industrial exploitation of women and children, removal of political bossism in the cities, improvement of conditions in the mines, and reduction in the power of railroads and industrial corporations. Their goal was to make local, state, and national government more democratic-more responsive to the needs of ordinary, unprotected, hard-working citizens. Among the measures advocated were abolition of child labor, limiting the number of hours women could work in factories, establishing minimum wages for women, formation of nonpartisan leagues to overthrow corrupt municipal political machines, adoption of the secret ballot, di-

rect election of senators, direct primary, regulation of the rates and services of public utilities and railroads, and improvement of education. Progressives formed political-action groups aimed at wresting control from Republican and Democratic leaders who resisted changes in the status quo.

The progressive movement in Idaho was delayed because of the preoccupation of political leaders, particularly Fred Dubois, with anti-Mormonism. As Merle Wells has pointed out, progressive achievement in Idaho began with the end of the anti-Mormon revival of 1902-08.7 In the latter year, for the first time, the local option on Prohibition and the direct primary replaced anti-Mormonism as the leading political issue. Both were enacted in 1908. Senator William E. Borah, who had replaced Dubois as U.S. Senator, helped persuade the U.S. Senate to agree to the direct election of senators and to approve an amendment enacting a graduated federal income tax. Borah also successfully promoted a bill to hasten construction of reclamation projects in the West, and Idaho was one of the first states to benefit from reclamation expenditures. The Idaho legislature chosen through the direct-primary method in 1910 established a state board of education, a state public utilities commission, a new state highway commission, and a Blue Sky law to protect investors in securities, and approved a commission form of city government.

In 1911 progressives formed the National Progressive Republican League in an attempt to secure the renomination of Theodore Roosevelt as president. When this failed, they united in a third (Progressive) party and in 1912 nominated Roosevelt. Predictably, with Republicans split—some voting for the official Republican nominee, William Howard Taft, and some for Roosevelt—the election was won by Democrat Woodrow Wilson. Among the measures supported by Wilson were the Federal Reserve Act, which reformed the currency system; the Clayton Antitrust Act and Federal Trade Commission Act, which extended government regulation of business; and the Keating-Owen Act, which restricted child labor. Constitutional amendments enacting the income tax and direct election of senators amendments were ratified. Under Senator Borah's sponsorship, the Department of Labor was created, and the Smith-Lever Act provided extensive aid for agricultural research.

With America's entry into World War I, however, the energy of progressives was diverted and the movement lost momentum until its reappearance during the 1930s. Its principal legacy was establishing the principle of government regulation of business.

## COEUR D'ALENE LABOR DISPUTE

As a part of the bitterness that grew out of the 1892 Coeur d'Alene labor dispute, the collapse of markets for minerals that caused mining companies to cut wages, and the excitement connected with the organization of Populist groups in the Northwest, the Western Federation of Miners was organized in Butte, Montana, in 1893. The aggressive president who was elected in 1896 and served to 1902 was Edward Boyce of Idaho. He was followed by Charles A. Moyer, president, and William D. Haywood (also an Idaho miner), secretary. The union participated in strikes in Cripple Creek and Leadville, Colorado, in 1894, and in the Coeur d'Alene area in 1899. But the miners' unions were still not recognized by mine management, which hired both union and nonunion laborers.

The Bunker Hill and Sullivan Mining Company, the greatest mineral producer in that section and employer of the largest number of men, was a principal focus of the miners. On April 24, 1899, all of the union men in the region marched in a body to the company offices in Wardner and demanded that all men working underground be paid \$3.50 per day and that none but union men be employed. Not intimidated, the superintendent

responded that the present scale of wages, varying from \$3.00 to \$3.50 per day, would be paid. The company would not recognize the union, he said, and any of the company's employees who were not satisfied with their work were free to take their pay and go elsewhere.

The next day similar demands were made of the Empire State Company and the Idaho Mining and Development Company. These companies closed down their operations. Union leaders decided the time had come to force the companies to comply with their demands, and meetings were held at which union members concurred in taking action against Bunker Hill and Sullivan. On April 29, several hundred miners captured a Northern Pacific passenger train connecting Burke with the other mining camps below. They ran the train down the canyon toward Wallace, stopped at Frisco, and stole 3,000 pounds of dynamite. The train then proceeded to Wallace, where many men belonging to the Mullan miners' union who had marched down the South Fork of the Coeur d'Alene were taken on. Many belonging to the Gem union also joined the crowd.

The train was directed on to Kellogg. The miners marched in a line, with almost military precision, to the Bunker Hill office and destroyed it with dynamite. They also demolished the nearby concentrating mill. (Among those placing the dynamite was Harry Orchard, of whom more later.) The unionists then marched back to Kellogg, boarded the captured train, and ran it back to Burke. Most of the participants wore masks so they would not be recognized.

Although the rioters had cut the telegraph wires to prevent communication with Boise, the news soon reached Governor Frank Steunenberg. A native of Keokuk, Iowa, Steunenberg was educated at Iowa State College of Agriculture in Ames, published a newspaper in Knoxville, Iowa, and in 1887 took over the *Caldwell Tribune*. He had served in the Idaho House of Representatives. At the head of a fusion ticket of Democrats, Silver

Digitized by Google

Republicans, and Populists in 1896, he was chosen governor, and he was reelected in 1898. His terms were colored by strife between sheepmen and cattlemen and by the labor troubles in the Coeur d'Alene district.

When Steunenberg learned of the troubles in the Coeur d'Alenes, he telegraphed President William McKinley (successor to Cleveland), asking for federal troops. On May 1, Captain Batchellor of Company M, First United States Infantry, arrived at Wardner with seventy-five soldiers. About 100 citizens of Coeur d'Alene were also sworn in as special officers to help maintain order. Disorder was rampant: on the way to the swearing-in ceremony three employees of Bunker Hill and Sullivan were captured by the miners, released, and ordered to run. As they fled, the miners fired, killing one of the men and wounding another. On May 3, Governor Steunenberg proclaimed martial law. By that time 600 federal troops were in the region, and more than 1,000 dissidents were arrested. Among those placed in custody were the sheriff and two county commissioners of Shoshone County, charged with having had previous knowledge of the intended outbreak and refusing to take action to prevent it.

The prisoners were kept under guard for a few days until a stockade, the "bull pen," was erected below Wardner to hold the men. The county coroner, in holding an inquest over the body of the Bunker Hill employee who was killed, questioned many miners and others over a period of several weeks. Governor Steunenberg likewise spent several days in the region investigating. He and other state officials, concluding that the state needed additional counsel to conduct the legal aspects of the proceedings, retained William Borah, James H. Hawley, and J. H. Forney, a prominent Moscow attorney.

Trial began on May 29 in the District Court of Shoshone County against parties charged with rioting, murder, and, in the case of the sheriff, dereliction of duty. The Western Federation

of Miners employed lawyers from San Francisco, Spokane, and Wallace to conduct the defense. On July 8, Paul Corcoran, secretary of the Burke union, was singled out for punishment. After a hard forensic battle, he was found guilty on July 27 of murder in the second degree and sentenced to life imprisonment. Corcoran served in the state penitentiary in Boise only until the fall of 1901, when he received a full pardon from the Board of Pardons based on the fact that he had been found guilty primarily because he was just one party to a conspiracy formed for an illegal purpose.

Martial law remained in force in the Coeur d'Alenes for a year and a half, and a large number of men were confined in the "bull pen." Some of those men escaped and were never found. An era of good feeling followed, however, and no further efforts were made to prosecute. Most prisoners were released by the fall of 1899. But the troublemakers vowed vengeance against the governor who had set martial law in order, and Steunenberg received many letters threatening his life.<sup>8</sup>

A half dozen years later, on the night of December 30, 1905, when ex-governor Steunenberg opened the gate to the walk leading into his home in Caldwell, a bomb exploded; he was carried dying into his home. There was a speedy investigation, rewards were offered, and soon suspicion centered on Harry Orchard. Orchard (an alias for Albert E. Horsley), who was pretending to be a sheepman, apparently wanted to be caught-at least he was careless in leaving incriminating evidence in his hotel room and in his trunk at the railroad depot. There was an attempt to connect the Western Federation of Miners with the murder, so Moyer and Haywood employed an attorney. The state employed James McParland, head of the Denver office of the Pinkerton Detective Agency, to handle its investigation. McParland won a "confession" from Orchard, who also implicated Moyer and Haywood and George A. Pettibone, a Denver businessman and former union activist. They were arrested and transported to Idaho in February. In his "confession" Orchard had accused an "inner circle" of the W.F.M. of having hired him to commit the Steunenberg murder and other murders and dynamitings. The case made headlines. The defense attorneys brought in Clarence Darrow, a nationally recognized defender. In the habeas corpus proceedings protesting Haywood's and Moyer's arrests the court ruled for the state; an appeal was made to the U.S. Supreme Court, which later ruled nothing remiss in the "kidnappings."

Many in the W.F.M. and other unions were not convinced of the "confession" of Harry Orchard. But the prevailing opinion held that the "inner circle" was responsible and that, with help and prompting, Orchard had done the deed out of personal revenge for having lost a one-sixteenth interest in the Hercules Mine as the result of the 1899 Coeur d'Alene labor dispute. There seemed to be some substantiation of many parts of his "confession," but few believed it all.

The trial against Haywood and the W.F.M. was watched all over the nation, by business, labor, and government. In his summing up, Borah attempted to demonstrate a network of intrigue, but the jury could find no proof of conspiracy. After an all-night deliberation the jury returned a verdict of not guilty; Haywood was released, and the case against Moyer was later dropped. Orchard, who had admitted his guilt, spent the rest of his life in the Boise penitentiary.<sup>9</sup> Although the W.F.M. was not thoroughly discredited, there were no recognized unions for years around the Coeur d'Alenes. (W.F.M. locals continued to function quietly but had no company agreements.) Borah's handling of the prosecution had brought him national fame, and he later won election six times to the United States Senate. Significantly, as a senator Borah upheld the cause of organized labor and consistently opposed business monopoly, although as an attorney he had worked for several large corporations.

The Haywood trial was sensational, and the labor troubles of

464

Idaho gained national attention, but the state was experiencing a period of resource development equally sensational. Several major reclamation projects greatly enhanced the state's production of crops; cattle and sheep raising became big business; and an important commercial lumber industry was established. The state was henceforth less dependent on mining.

## CHAPTER NINETEEN: SOURCES

There are treatments of the depression, silver politics, Populism, and Coxey's Army in several Idaho histories, but the most extensive is in Beal and Wells, History of Idaho, 2:72-199. Books and articles on these topics include John D. Hicks, The Populist Revolt (Lincoln: University of Nebraska Press, 1961); Clark C. Spence, The Sinews of American Capitalism: An Economic History (New York: Hill and Wang, 1964); Robert Higgs, The Transformation of the American Economy, 1865–1914: An Essay in Interpretation (New York: John Wiley & Sons, 1971); Charles Hoffman, "The Depression of the Nineties," Journal of Economic History 16 (June 1956):137-64; Claudius O. Johnson, "The Story of Silver Politics in Idaho, 1892-1902," Pacific Northwest Quarterly 33 (July 1942):283-96; William Joseph Gaboury, "The Stubborn Defense: Idaho's Losing Fight for Free Silver," Idaho Yesterdays 5 (Winter 1961-62):2-10; Thomas C. Riddle, "Populism in the Palouse: Old Ideals and New Realities," Pacific Northwest Quarterly 65 (July 1974):97-109; William J. Gaboury, Dissension in the Rockies: A History of Idaho Populism (New York: Garland Publishing, 1988); and Robert W. Larson, Populism in the Mountain West (Albuquerque: University of New Mexico Press, 1986).

An excellent treatment of Coxey's Army in Idaho is given in Carlos A. Schwantes, "Law and Disorder: The Suppression of Coxey's Army in Idaho," *Idaho Yesterdays* 25 (Summer 1981):10–15, and his follow-up book, *Coxey's Army: An American Odyssey* (Lincoln: University of Nebraska Press, 1985). See also Donald L. McMurry, *Coxey's Army: A Study of the Industrial Army Movement of 1894* (Seattle: University of Washington Press, 1968).

465

Digitized by Google

Good insights into the Progressive era are given in Robert Wiebe, The Search for Order, 1877–1920 (New York: Hill & Wang, 1967); Higgs, The Transformation of the American Economy; Samuel P. Hays, The Response to Industrialism: 1885–1914 (Chicago: University of Chicago Press, 1957); Arthur S. Link, American Epoch: A History of the United States Since the 1890's, 2d ed. (New York: Alfred A. Knopf, 1966), 68–91; and Richard Hofstadter, The Progressive Movement, 1900–1915 (Englewood Cliffs, N.J.: Prentice-Hall, 1963). The Progressive movement in Idaho is well described in Beal and Wells, History of Idaho, 2:221–29; and Peterson, Idaho: A Bicentennial History, 161–64.


The labor unrest of the early years of statehood is best discussed in Jensen, Heritage of Conflict. Other treatments include: Fahey, "Ed Boyce and the Western Federation of Miners"; Phipps, From Bull Pen to Bargaining Table; Carlos A. Schwantes, "Patterns of Radicalism on the Wageworkers' Frontier"; Joseph R. Conlin, "The Haywood Case: An Enduring Riddle," Pacific Northwest Quarterly 59 (January 1968):23-32; Fahey, The Days of the Hercules; Livingston-Little, "The Bunker Hill and Sullivan: North Idaho's Mining Development from 1885 to 1900"; and James W. Montgomery, Liberated Woman: A Life of May Arkwright Hutton (Fairfield, Wash.: Ye Galleon Press, 1974, 1985), which includes a reprint of Hutton's The Coeur d'Alenes; or, A Tale of the Modern Inquisition in Idaho (1900).

Digitized by Google



102.

102. Frank Steunenberg, governor of Idaho, 1896-1900, was assassinated in 1904 in reprisal for calling out the National Guard at the time of a miners' strike in north Idaho. ISHS 66-16.1.




103. This panoramic view of the Bunker Hill and Sullivan Mill at Kellogg was taken in 1917. UIL 8-X412.

104. Striking miners drilled with wooden guns in the "bull pen" in Kellogg, 1899. UIL 8-X312.

Digitized by Google





105. Several hundred National Guardsmen were camped in Wallace in 1899. UIL 8-X486.

106. Ore-dressing mills, like this one at Coeur d'Alene, were essential to the mining business. ISHS 81-136.1.

Digitized by Google

Digitized by Google

# CHAPTER TWENTY

# The Amazing Growth of Idaho's Agriculture and Forest Industries, 1890–1914

N the two decades after statehood, Idaho's dramatic economic growth occurred in agriculture and forestry. Population increased from 88,548 in 1890 to 161,772 in 1900 and to 325,594 in 1910-almost a doubling each decade. An estimated 40,000 people came into the state from 1890 to 1900, and more than 100,000 from 1900 to 1910. That approximately 80 percent of the population was rural as late as 1910 suggests the continuing preeminence of agriculture.<sup>1</sup> Moreover, agricultural expansion took place all over the state. The Palouse country in north Idaho became one of the most productive wheatgrowing regions in the nation; southwestern Idaho matured as a fruit- and sugar beet-growing region; south-central Idaho became a showcase of rich new irrigation spreads; and southeastern Idaho emerged as a leading producer of potatoes, sugar beets, and peas. In every part of the state hundred of herds of sheep and cattle could be found grazing.

The growth of the timber industry was equally notable. With

471

Digitized by Google

one of the largest forest acreages in the country, Idaho was, by World War I, a principal producer of timber. Forestry developed to be recognized as one of Idaho's three most important industries—following agriculture and mining.

Critical to the maturing of agriculture and timber industries was the development of water systems. In a state with a wealth of water and yet much land far distant from the sources, finding ways to irrigate and transfer water was vital. Both private enterprise and governments worked to solve the need for water, eventually producing the sophisticated network still in place today.

## CROP AGRICULTURE

During the placer boom of the 1860s numerous farms were established by whites and Indians around Lewiston to supply food to the thousands of men and women in the mining camps. The passage of the Homestead Act in 1862 encouraged men to claim land in the Palouse Hills just north of Lewiston, and by 1870 there were 1,588 persons in Nez Perce County. When farm prices recovered from the Panic of 1873, and the prospect emerged of the Northern Pacific getting crops to a distant market at reasonable cost, additional homesteads and preemptions were claimed. By 1877 45,000 Nez Perce County acres were producing more than one million bushels of grain. In that year Congress passed the Desert Land Act, which permitted the head of a family to "prove up" on 640 acres instead of the customary 160, and the population of Nez Perce County jumped to 3,965 by 1880. With the opening up of Camas Prairie, which had belonged to the Nez Perce, Idaho County increased from 849 inhabitants in 1870 to 2,031 in 1880. Latah County, formed out of Nez Perce County in 1888, had 9,173 people in 1890. During 1891 and 1892 Latah County produced more than a million bushels of wheat annually in addition to livestock, fruits, and vegetables. By the early 1890s north Idaho had 55,000 residents, of whom approximately 40,000 were engaged in agriculture.

The lower Snake River Valley, lying between King Hill and Weiser, experienced an agricultural boom during the mining development in Boise Basin and Owyhee in the 1860s. Because the waters of the Snake were comparatively inaccessible, farming acreages were served from the lower Bruneau, Boise, Payette, Owyhee, and Weiser rivers. Since the lower elevation afforded an additional month of growing weather, the lower Snake River Valley yielded, with irrigation, the greatest diversity of crops in the state.

In the early 1860s ranchers had been quick to claim the grassy lateral valleys; it was an easy step to irrigate along the creek and river bottoms. By the summer of 1864 all the river bottom land in Boise Valley was under irrigation. Pioneer farmers used sloughs and other natural depressions as links in their canals. Floods and washouts were common, but breaks were repaired with sagebrush and rocks. Farmers felt that prospecting for farms paid as well as prospecting for ledges. Gradually they expanded onto bench lands. But upstream diversion dams and canals required capital, so companies were organized. The key to the boost in agriculture was a dependable water system.

The Idaho legislature passed an act in 1881 entitling a person to file notice on a stream at the point of intended diversion and then record his claim, as miners did, at the county courthouse. Initial attempts were more costly than anticipated. In 1882 John H. Burns of New York organized the Idaho Mining and Irrigation Company and filed claims for 150,000 inches of Boise River water to be carried to both the east and west sides of the river valley. Not able to cover all costs of his intended project, Burns sold the rights to the west-side project to J. M. Stewart and James A. McGee of Philadelphia, who organized the Phyllis Canal. Their resources exhausted, they turned back the property to the Burns Company in 1888. A contract was let to



complete the New York (east-side) and Phyllis (west-side) projects. By 1891 the Phyllis Canal extended thirty-five miles and had passed Nampa. Nevertheless, the Idaho Mining and Irrigation Company failed that year. The Phyllis and New York canals, taken over by the construction company, were promptly disposed of to farmers in the area.

In the eastern end of Boise Valley, the Farmers' Cooperative Ditch started a canal in 1875 and sold it in 1887 to Howard Sebree, who completed construction to irrigate 22,000 acres. The project was sold in 1896 to the Irrigation and Colonization Company of Salt Lake City. Several Methodist ministers tapped the Boise River on the opposite side of the Farmers' Cooperative Ditch with the Riverside Canal. Ownership soon passed to Boise businessmen and the operation was called the Boise Land and Water Company, which brought 12,000 acres under irrigation. The Indian Valley Irrigation Company was organized in 1883 to irrigate an extensive area called Dixie Country. Another group completed a canal twenty miles long in Payette Valley. Similar projects were developed in the Bruneau, Owyhee, and Weiser valleys. By 1900, 76 canals, totaling 568 miles of main and lateral ditches, served almost a quarter of the total valley of 400,000 acres. Without these projects the whole area of the lower Snake would have remained desert, providing only scanty feed for cattle and passing bands of sheep.

In southeastern Idaho the earliest projects were cooperatively developed by farmers at relatively low cost. The Cub River and Worm Creek Canal, near Franklin, extended fifteen miles, watered 15,000 acres, and cost only \$30,000. The Upper Snake River Valley, settled by ranchers in the 1870s and by farmers starting in 1879, had an abundance of water and many manageable tributaries. The first filing upon Snake River water was entered by the Eagle Rock and Willow Creek Canal Company on June 11, 1880. The 160 second-feet of water from a point below Heise Hot Springs was intended to irrigate land in the Menan

Original from UNIVERSITY OF MICHIGAN

474

district. As the number of settlers multiplied, canal-building became a mania. By 1885, 28 canals had been dug in southeastern Idaho, and by 1906 there were 264 canals—virtually all of them farmer-built, locally owned cooperative canal systems.

A strong organizer of these projects was Thomas E. Ricks.<sup>2</sup> Born in southwestern Kentucky, near the Tennessee border, Ricks came from a farming family of eight children. An accident in 1844, when Thomas E. was sixteen, left him partially disabled the rest of his life. Nevertheless, he crossed the Great Plains in 1848; on the trip he was shot three different times by Indians and left to die. Surviving, he helped to colonize Centerville, Farmington, and Cache Valley, Utah, and Las Vegas, Nevada, and served as sheriff, assessor, and tax collector in Logan, Utah. His introduction to Idaho came from serving in the Salmon River Mission at Lemhi. From his work as a contractor building the grade for the Utah and Northern Railway from Franklin to Butte during the late 1870s, he went on to supervise grading for the Northern Pacific Railway in Montana, northern Idaho, and eastern Washington in the early 1880s.

After spending five years in the Upper Snake River Valley, Ricks was asked by Mormon authorities to direct these burgeoning settlements. He was the first Mormon bishop of the region, the first stake president, and also Idaho's official delegate to the National Irrigation Congress in the 1890s. His major achievement was the massive drive to construct the Great Feeder Dam on the South Fork of the Snake River in 1894–95. The dam was built during the winter by men and teams from a score of small cooperative farmer companies who hauled rock and cottonwood timber from nearby canyons. By 1895 the Great Feeder system was diverting 110,000 inches of water to be used for agricultural purposes. Built and owned by small farmers, it was a testimony both to the favorable topography and to the previous experience with irrigated agriculture of men like Ricks.

The enterprise was completed in June 1895. A thousand

people came to see the project and exult in the accomplishment: it was the largest single irrigation project in the world. Conducting the ceremony was Richard F. Jardine, son of a Scottish Mormon immigrant and founder-bishop of Lewisville, several miles to the south of Menan. The Idaho Canal and Improvement Company, another consolidation of farmer-owned and -managed ditches that included more than three hundred miles of canals and laterals in Fremont and Bingham counties, soon followed.

The first dam on the main channel of the Snake River was a joint undertaking by the Idaho Canal Company and the Great Western Canal Company (a consolidation of local farmer cooperatives). In the spring of 1900 logs, lumber, and rocks were stockpiled 5 feet high and 944 feet across on a site about twelve miles north of Idaho Falls. Built in five months, this dam was replaced by a concrete structure in 1912.

Farther down Snake River the Watson Slough, Corbett Slough, Neilson-Hansen, Fox-Whitten, Center Branch, Reservation Canal, Parsons, Snake River Valley, and Blackfoot Irrigation ditches were all built by farmers. Another pioneer-type irrigation system still farther down the river was in the Oakley area on Goose Creek, where Mormon settlers had dug ditches as early as 1879. The original pioneer tract consisted of about 1,000 acres. As years passed and new settlers arrived, that system was enlarged and the area of cultivation greatly expanded.

## THE CAREY ACT

Because previous land laws had failed to facilitate the settlement of arid agricultural land, Congress in 1894 passed the Carey Act. The government would cede up to one million acres to any western state willing to undertake the reclamation of lands under the grant. The land could then be sold in parcels as small as forty acres. The state and private investors had ten years to complete a project after beginning construction. The

Digitized by Google

construction company sold water rights to the farmer and the state sold the land for 50 cents an acre. Idaho took advantage of these provisions and, in fact, in one of its projects became a national showcase for the success of the Carey Act.

Several men caught the vision for the successful development of south-central Idaho. There were Frank Riblett and John Hansen, Cassia surveyors and farmers, who ran lines for possible reclamation sites; Paul Bickel, chief engineer of the Twin Falls project; John E. Hayes, his young assistant; Stanley Milner, a Salt Lake City banker who financed the initial surveys; and Frank Buhl and Peter Kimberly, iron and steel manufacturers of Sharon, Pennsylvania, who raised \$3.5 million. But the single personality dominating the project was Ira B. Perrine.

A native of Indiana, Perrine had come to Idaho in 1883 when he was twenty-two. Working in the Wood River mines near Hailey, he recognized a need to provide food for miners. After many months he rode across the desert to Idaho Falls, bought forty dairy cows, and drove them back to the mines to furnish milk, butter, and meat to the miners. During the fall of 1884, in need of winter pasture, Perrine moved his herd south to the Snake River Canyon and located a few miles below Shoshone Falls in a deep alcove within the canyon walls. There he found abundant grass watered by two clear emerald lakes fed by underground springs-the Blue Lakes, as they came to be known. He planted trees and grew wheat, fruits, vegetables, and berries, which he marketed in mining camps and in villages of Cassia County. After succeeding with irrigation at Blue Lakes, he was ready in 1900 to water 500,000 acres by taking water out of the Snake at a point known as The Cedars, the site of Milner Dam. Appreciative of the work of the surveyors and engineers, he began raising the money to fashion an agricultural empire.

Perrine got \$30,000 from Stanley Milner and incorporated the Twin Falls Land and Water Company in 1900, secured money from a Chicago bonding house, filed notice for the diversion of water on both the north and south sides of the Snake, contracted with Idaho to develop 270,000 acres under the Carey Act, and began to sell land at 25 cents an acre and water rights at \$25 per acre. Milner Dam was completed by 1905 and water diverted into a canal 10 feet deep, 80 feet wide at the bottom, and 120 feet at the top. Water thus became immediately available to 60,000 acres of Magic Valley farmland. By 1905, Twin Falls had its first bank, doctor, attorney, dentist, barber, school, newspaper, restaurant, and roominghouse. In addition, new towns in the valley sprang up: Hansen, Kimberly, Filer, Buhl. The project included 244,000 acres watered by gravity flow of the Snake for 1,295 farms. One writer described it as "one of the miracles of modern American life"—one reason that people came to call it Magic Valley.<sup>3</sup>

Ultimately, Perrine was able to obtain financial support from Pennsylvanians Williams S. and James S. Kuhn to complete the 185,000-acre North Side Project, eventually encompassing Jerome, Hazelton, Eden, and Wendell as well. The Kuhns were Pittsburgh commercial and investment bankers, coal and traction-car enterprisers and principal stockholders in the American Water Works and Guarantee Company of Pittsburgh. In the financial panic of 1913, however, their industrial and financial empire crumbled, and the Twin Falls North Side Land and Water Company almost collapsed.

Sympathetic to the plight of North Side settlers, the U.S. Reclamation Service (later the Bureau of Reclamation) provided water from the Jackson Lake, Wyoming, storage beginning in 1914–15 in return for a cash settlement to pay for additional dam construction. Beginning in 1916 the project was able yearly to tap 315,000 acre-feet of water from Jackson Lake. The cultivated area increased from 65,000 acres in 1915 to 120,000 acres in 1919, and the tract population rose to about 15,000 people. Unfortunately, this tract, which also obtained water from Milner Dam, then developed significant problems. Be-

Digitized by Google

Original from UNIVERSITY OF MICHIGAN

Generated on 2013-11-19 17:40 GMT / http://hdl.handle.net/2027/mdp.39015032840459

## **GROWTH OF AGRICULTURE**

cause of the porous soil the contemplated storage reservoir would not fill. Perrine and his associates were forced to ask the Reclamation Service to increase the holding capacity of Jackson Lake. These private investors, normally suspicious of government, were delighted when the federal water came to supply their thirsty late-season crops. The North Side project, enlarged over the years to 185,000 acres, was slower in finding success than the South Side but nevertheless reflects Perrine's leadership in building the Magic Valley empire.

The Kuhn interests were also induced to participate in Carey Act projects on Salmon Falls Creek southwest of Twin Falls and near Oakley, almost south of Milner Dam. Oversold, the Salmon Falls tract was never able to deliver water to all the promised acres. But the dam was erected, some 12,000 acres of land were provided with water, and the project is still supplying acreage. The Oakley Dam on Goose Creek, said to have been the largest earth-filled dam in the world, was begun in 1911. When Kuhn Brothers went broke in 1913, the settlers themselves completed the 21,000-acre project.

Although none was as spectacular as Magic Valley, several other Carey Act projects were established in Idaho. Idaho's State Board of Land Commissioners, with the responsibility of contracting with private entrepreneurs and supervising irrigation systems under the Carey Act, authorized twenty-five projects. The first of these was the Aberdeen-Springfield Canal. In 1894 William Reece, John Parsons, Charles Corbridge, and others determined to provide water to a tract west of the Moreland-Thomas district. The farmers filed on 1,250 secondfeet of Snake River water at a point three miles downstream from the Firth bridge. The canal reached the Aberdeen tract in 1895.

A second project was a 6,000-acre tract at Marysville, east of Ashton in Fremont County. Designed to convey water from Fall River, thirteen miles to the east, this project was authorized in 1898 but had legal and financial problems. James H. Wilson and others had settled the acres in 1889 and had brought water to the land. Some of these early settlers who had built diversion works opposed the development. When a legal injunction was lifted, construction problems delayed completion. The dam had to be built three times, and the price of the water contracts doubled. The canal, finally completed in 1914, was named Brady Canal after a leading investor in the enterprise, James H. Brady, Idaho's governor from 1908 to 1910.<sup>4</sup>

A third project, accepted in 1899, was the American Falls Canal and Power Company, designed to reclaim about 60,000 acres in Power and Bingham counties. The project was completed in 1910; but with no reservoir to store water for the dry season, the company was unable to provide sufficient water for the entire tract. (The American Falls Reservoir was completed in 1927.)

According to historian Hugh T. Lovin, who has made a careful study of the records of the twenty-five projects authorized by the Idaho Land Board between 1905 and 1914, twenty-three remained functional, placing 850,000 acres under cultivation. The Carey Act had attracted \$100 million from out of state and was deemed responsible for a population increase of 50,000 people.<sup>5</sup>

## FEDERAL RECLAMATION IN IDAHO

With the build-up of settlement in Idaho and other arid and semiarid states, national leaders became persuaded that only the federal government could solve the problem of water rights on interstate streams. Moreover, federal construction of storage reservoirs would offset the tendency toward land monopoly that characterized some state operations. A national program was inaugurated in 1902 with the passage of the Newlands Act. The act, which opened reclamation projects to Homestead Act entries, provided that the construction of dams and canals would

Digitized by Google

be supported by the income derived from the sale of arable western land. Frederick H. Newell, of the hydrographic branch of the Geological Survey, was the commissioner in charge, and he employed an extremely capable force of civil engineers to plan and supervise the construction of high-level dams. Among the first of these federal projects were two in Idaho: Minidoka and Boise.

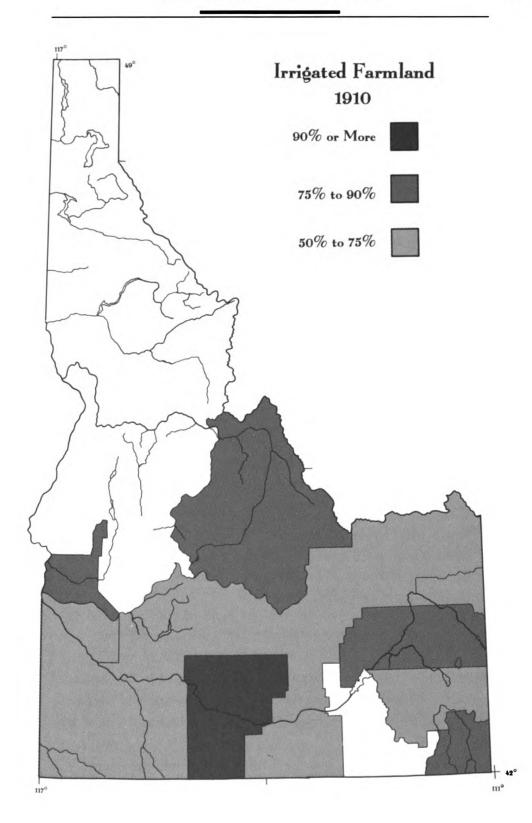
The Minidoka Project used a complex system of storage on distant Jackson Lake, Wyoming, a diversion dam on the Snake River, and both gravity and pumped distribution to enable homesteaders to settle lands in Minidoka County. The earth-fill dam, 85 feet high and almost a mile long across the Snake River, provided water to 120,000 acres on both sides of the Snake near the Minidoka rapids, about thirty-five miles upstream from Milner Dam. Fifteen miles from Rupert, the dam was started in 1904 and completed in 1906 at a cost of \$6.5 million. It impounded a volume of 107,000 acre-feet in Lake Walcott, providing water for 116,000 newly cultivated acres. The canal and distributing system, completed in 1907, diverted water on both the north and south sides of the river, irrigating Heyburn, Paul, Acequia, and Rupert. The canal dug on the north side of the Snake, carrying the first water provided by the U.S. Reclamation Service, was suited for gravity flow; the system on the south side that serviced Burley had a series of pumping stations to move the water. At the same time, the Reclamation Service had under construction a timber-crib storage dam on Jackson Lake, Wyoming, 300 miles upstream to provide water to the Twin Falls North Side and Minidoka projects. Population in the area served by Minidoka alone increased 14,500.

In addition to supplying much needed water, the Minidoka Project pioneered the production and distribution of power. The Minidoka Dam created a fifty-foot head for hydroelectric generation, and a 7,000-kilowatt power plant began operating in 1909 to pump irrigation water. A large share of the plant's



capacity powered three lifting stations that raised canal water to 50,000 acres of the project's South-Side Unit. Because the reservoir had a relatively constant year-round head, a substantial surplus of energy was available even in summer months when the pumping plants were in full operation. Along the transmission lines groups of farmers and small towns organized cooperative utility companies, built their own distribution systems, contracted with the Reclamation Service for power, and sold it to themselves. Within a decade, household and farm use of electricity was common throughout the project, and reclamation power was helping to process sugarbeets, mill flour, and manufacture cattle feed. By 1920 more than 1,100 farm families were obtaining electricity from twenty mutual power companies that maintained 190 miles of distribution lines. Long before many other rural areas in the state, 6,000 household electrical appliances were operating on the project, including 2,000 electric irons, 1,000 washing machines, 310 vacuum cleaners, and 246 ranges. In 1914 Rupert attracted national attention by building one of the world's first large electrically heated buildings. The town also constructed an all-electric, three-story brick high school for 600 students, the first in the West.

The Boise Project (earlier called the Payette-Boise Project) added water storage and improved privately built canals to supplement the water supply to developed farms in the Boise Valley. Planning for the project began before the Reclamation Act was passed, and the early work concentrated on an off-stream storage reservoir, Lake Lowell in Canyon County, and a canal network. By the summer of 1910 funding was available to construct a dam on the Boise River that would store water for irrigation in the late summer months when the river supply was insufficient. Arrowrock Dam, named for an outcrop of rock that jutted over the river near the dam, was twenty-two miles upstream from Boise. A diversion dam was built in 1912 to channel the river around the Arrowrock construction area. A specially built



Digitized by Google

Original from UNIVERSITY OF MICHIGAN 483

1,500-kilowatt power plant ran concrete mixers and other machinery; a sawmill and a sand cement plant were built at the site to supply lumber and cement. A telephone system—some fiftyfour miles of lines—was connected with the U.S. Reclamation Service office in Boise; a seventeen-mile standard-gauge railroad connected Arrowrock with Barberton, a timber mill site just northeast of Boise, and with connections to the Oregon Short Line Railway. Some 1,500 men were employed to build the dam, which was begun in 1911 and finished in 1915, two years ahead of schedule.

The \$12-million Arrowrock project was built entirely by engineers, mechanics, laborers, and teamsters on the federal payroll. In this way the Reclamation Service received the needed experience for building the American Falls Dam of the 1920s and the gigantic projects of the 1930s and 1940s—Hoover, Grand Coulee, Shasta, and later Glen Canyon. Arrowrock Dam, the highest in the world until 1932, was 348 feet tall (raised to 353 feet in 1937). It was dedicated on October 4 and 5, 1915, and its importance was accurately expressed in Boise's *Evening Capital News* on October 4, 1915:

Few outside the semi-arid sections of the west realize what this means, this conversion of a vast tract of blistering waste into fruitful gardens, orchards and farms—this transformation of a weary stretch of sagebrush desert into an abode of thrifty and contented citizens with their homes, their villages and their schools.

The reservoir, eighteen miles long, could store 276,000 acrefeet of water. Since the summer of 1915 was one of the driest on record, the availability of water was "a godsend to thousands of settlers."<sup>6</sup> Serving the area around Boise, Nampa, and Caldwell, the Boise Project provided water for about 170,000 acres of irrigable land.

In 1917, about the time the United States entered World War

Digitized by Google

I, the federal Reclamation Service took control of two small Carey Act projects, called the King Hill Project, between Boise and Twin Falls. This project served about 15,000 acres of land.

The Carey Act and Reclamation Act, of which Idaho took full advantage, were the principal factors in causing the population of Idaho to jump by 164,000 between 1900 and 1910. By the end of that decade all of Idaho's present urban centers had come into existence. In addition, the Carey and Reclamation act projects, along with various farmers' mutual companies, fostered the development of three industries that were significant to Idaho's agriculture: potatoes, peas, and sugarbeets.

D RY FARMING. Much rich farmland in Idaho has inadequate rainfall and yet cannot be irrigated—bench land, undulating terrains, and land distant from streams. Where the soil retains moisture, and where at least ten inches of rainfall falls from April to September, the land might still be farmed by proper soil culture. One must plow in the fall, plow deep, cultivate after every rain, fallow the land every other year, and grow drought-resistant crops, mainly wheat. The Mormons experimented with this dry-farming technique in the 1880s and 1890s and the science was further developed by Dr. John A. Widtsoe at Utah State Agricultural College in the 1890s. Dry-farming was practiced among Mormons and other farmers throughout the region—in Oneida, Caribou, Power, Bingham, Bonneville, Jefferson, Madison, Fremont, and Teton counties.<sup>7</sup>

In 1911 the University of Idaho established a branch agricultural experiment station in Aberdeen. The Aberdeen Valley Land Development Company and its canal system were nearing completion, and dry farms were located nearby, so university scientists could experiment in both irrigated and dry-farm agriculture. Potatoes were the most important crop in terms of the number of research projects conducted.<sup>8</sup>

## FARMING AND ORCHARD PROJECTS

FRUIT. Idaho became a serious contender in fruit production beginning about 1890 when 2,600 acres of fruit were harvested in southwestern and northern Idaho. By 1897 more than 30,000 acres of fruit—mostly apples, prunes, pears, peaches, and cherries—were in production. Latah County led with 5,900 acres; Ada came second with 5,500; Canyon third at 5,300. In 1900, fruit was grown on 36,000 acres; by 1902, 43,000 acres; in 1905, 50,000 acres; in 1915 about 65,000 acres, of which 45,000 acres were in apples, 15,000 in prunes, and 5,000 in peaches, pears, and cherries.<sup>9</sup>

POTATOES. The first potatoes in Idaho were grown by Henry Harmon Spalding at Lapwai in 1837. His 1838 crop was estimated at 800 bushels. In 1860 the Franklin settlers planted potatoes. Ten years later a freighter hauled a load of potatoes from Farmington, Utah, to the Snake River region north of Fort Hall, and these furnished seed for the first potatoes planted in that area. By 1882, 2,000 acres were planted to potatoes in Idaho. The mass of new settlers from Utah introduced the Burbank potato from California, and by 1904 Idaho harvested 17,000 acres. Eleven years later acreage had increased to 33,000. Idaho potatoes yielded well and were large, white, mealy, and delicious. Thousands of carloads of "spuds" were shipped from the state to eastern markets over the Oregon Short Line in the late 1880s and 1890s.

Nearly all potatoes were the russet Burbank. Born in Lancaster, Massachusetts, Luther Burbank became a plant breeder in north central Massachusetts and in the 1870s developed the characteristic Burbank potato. When he moved to Santa Rosa, California, in 1875, he took with him ten of the smoothskinned, long white tubers and introduced them to growers there.<sup>10</sup>

Digitized by Google

But the Idaho potato was more than an ordinary Burbank. The russet Burbank of Idaho had a slightly rough, reticulated skin and was commonly called the Netted Gem. The russet, originated by Lon D. Sweet, a plant breeder in Denver, was developed from a chance sport or mutation out of the Burbank. Although not more attractive, the potato was resistant to tuber diseases and "blight"—potato scab and other diseases—a quality that enhanced its value with growers. The russet mutation involves only the outer layers of the tuber.

Potato scientists have speculated that it was not the russet Burbank that made Idaho famous, but rather Idaho that made the russet Burbank famous. Idaho's growing conditions and growers simply produce a superior variety. Potatoes grow well in high altitudes where the growing season is warm and sunny in the day and cool at night, where the soil contains a high level of moisture (regulated by growers with irrigation), and where the soil is light like the volcanic ash in Idaho's potato-growing areas. Moreover, there is a skill in growing a smooth elongated russeted tuber that pleases both the eye and palate; growers without experience often grow russets that are knobby and misshapen. As the only potato-growing area that produced ideally shaped and flavored russet Burbanks, Idaho earned the reputation for being the source of the world's finest bakers. Noted reporter John Gunther once asked an Idaho patriot why the potatoes are so big. His answer: "We fertilize 'em with cornmeal, and irrigate with milk."11

## SUGAR BEETS AND BEET SUGAR MANUFACTUR-ING. Just as the Idaho soil and climate were well suited to the production of superior potatoes, they were equally effective in the production of sugar beets. An important sector of the French agricultural economy since the days of Napoleon, the industry was introduced in the United States in the 1880s and 1890s with the erection of factories in Wisconsin, California, Nebraska,



and Utah. Sugar beets are a labor-intensive product requiring a garden-like culture, particularly suited to the irrigated villages of northern Utah because of the abundance of labor for thinning and harvesting and the strong desire of the oft-persecuted Mormons to achieve self-sufficiency. With the Mormon Church acting as entrepreneur, Utah sugar farmers developed a skilled personnel and successful operating technique. Factories were erected at Lehi, Ogden, Garland, Logan, and Lewiston in northern Utah, and at La Grande, Oregon.

Many Mormons who settled southeastern Idaho were anxious to generate a cash crop. Improved beet seed was imported from Europe. Agricultural implements were designed and refined for preparation of the ground, planting of seed, cultivating the growing plant, digging the beets at harvest-time, and transporting the product to the factory. At the plant, satisfactory equipment was perfected for receiving beets and washing, transporting, and conveying the material to be processed from station to station. The industry was well suited to irrigated agriculture because the water could be supplied in late summer when rainfall was minimal.

The Carey and Newlands acts opened up sun-drenched areas suited to beet culture. The U.S. Department of Agriculture favored the industry, believing that factories would benefit farming communities economically, socially, and even culturally. Indeed, a factory would assure more employment, higher wages, a better market for products, and a more stable farm income. The following is from a U.S.D.A. circular:

Each sugar factory requires from 200 to 400 laborers. These must all be supplied with produce from the gardens, fields, dairies, poultry yards, orchards, feed yards, etc. A similar demand affects the business of the merchant, the banker, and local businessmen in all other lines. It has been estimated that several towns have been increased in

Digitized by Google

two or three years to the extent of one-third or one-half their population, entirely on account of the additional business and opportunities caused by the location of a sugar factory.

The sugar-beet lands of Utah were very much enhanced in value, so that the experience of this country up to the present time seems to be that the location of a beet-sugar factory in a district causes a healthy rise in rents and values of lands... On Saturday afternoons and evenings the people appear on the streets well dressed, looking happy and contented, showing in every way the effects of prosperous conditions....

So prosperous has Lehi become that in 1896 there was not a single delinquent taxpayer.<sup>12</sup>

The Department of Agriculture was also impressed with the beet because the sugar was sold to humans, the tops and pulp and molasses were fed to animals, and the roots remained in the soil to enrich and condition it. Beets were an ideal crop for rotation with grains, vegetables, and other crops. The industry also lent itself to diversification and stock feeding, improved the land, and provided the farmer on irrigation projects with the cash to meet his payments and to buy new equipment.<sup>13</sup>

By 1902, the success of the Lehi and other factories was so marked that Mormon authorities determined to build additional factories in other settlements. Financial backing for this expansion was provided in 1902 by Henry Havemeyer and fellow stockholders in the American Sugar Refining Company of New York City, which owned or controlled 98 percent of the nation's sugar-refining capacity—nearly all in cane sugar.

As the beet-sugar industry became increasingly competitive, ASR began to purchase a controlling interest in independent beet companies. The Mormon Church quite willingly sold a 50 percent interest in its Utah Sugar Company because Havemeyer, as president of ASR, insisted on keeping the same local management, with full local autonomy, and indicated his willingness to participate on a fifty-fifty basis in the construction of additional factories. With the money from this sale, Utah Sugar formed the Idaho Sugar Company, followed shortly by the Fremont County Sugar Company and the Western Idaho Sugar Company, and the acquisition of the Snake River Valley Sugar Company. With Havemeyer's participation, these companies built plants at Idaho Falls (1903), Sugar City (1904), Blackfoot (1904), Nampa (1906), Shelley (1917), and Rigby (1919). The companies and their plants merged with the Utah Sugar Company in 1907 to form the Utah-Idaho Sugar Company. Until its discontinuance in the 1970s, Utah-Idaho was one of the major beet sugar producers in the nation. Most of those involved in the early stages of the industry in Idaho were Mormons.

An example of local management of these factories was Mark Austin. Born in Bedfordshire, England, he emigrated with his parents to Utah in 1868, when he was six. As a young man he had experience working in the factory at Lehi, Utah, then was employed by the Great Western Sugar Company in Loveland, Colorado, and finally was manager of Utah-Idaho factories in Idaho Falls and Sugar City. He was LDS bishop in Sugar City and later Fremont Stake president.

The Idaho factories, costing about \$750,000 each, were among the largest in the nation. Approximately 200 persons were employed by each factory during the processing season. The Idaho Falls factory, to give one example, originally had a capacity of 600 tons per day. During its first year it processed 37,000 tons of beets to produce 72,000 100-pound bags of sugar. Within three years the factory processed double this figure. The capacity was raised to 900 tons until 1922, when it jumped to 1,200 tons per day. Still later the daily slicing capacity was increased to 4,000 tons. The plant produced 1.5 million bags of sugar annually in the 1960s. Utah-Idaho expended in excess of \$100 million in the district for beets, labor, and mate-

rials. When it was built, the Sugar City plant surpassed the Idaho Falls plant. Indeed, it was the largest beet sugar factory in the nation. As early as 1906, for example, it produced more than 200,000 bags of sugar. The Sugar City factory maintained an auxiliary cutting plant on the Egin Bench at Parker, Idaho, some six miles distant. A pipeline carried beet juice from the cutting plant to the refinery.

With the improvement of country roads and transportation and a declining local labor supply, processing beets was more economical at large, efficient, centralized plants. For that reason the Sugar City factory was closed in 1943 and sugarbeets produced in the Sugar City district were then processed in the Idaho Falls factory. During the thirty-seven years of its operation, the Sugar City factory had processed 2.1 million tons of sugarbeets and extracted 8.1 million 100-pound bags of sugar. U&I and its predecessors expended an estimated \$25 million in the district for beets, labor, and supplies.

For similar reasons the Blackfoot factory closed in 1949, and the district's beets were also processed thereafter in the Idaho Falls factory. The Rigby and Shelley factories closed in 1939 and 1942 as a result of insect infestation.

Company agent at Nampa was Edward Henry Dewey, born in Ruby City, Idaho, in 1869, the son of Colonel William Henry Dewey, one of the founders of Silver City. The younger Dewey purchased the townsite of Nampa from Alexander Duffus; built the Dewey Palace Hotel, a western showplace; and led the incorporation of the Boise, Nampa, and Owyhee Railroad, which eventually built a line to serve Silver City through Murphy. As a young man, E. H. Dewey served as superintendent of the Black Jack and other mines in Owyhee and supervised the erection of three large quartz mills. He moved to Nampa in 1898, started banks, a power company, and an irrigation company, and served in the state senate. The Nampa factory, however, was not successful. Beets were invaded by the white fly, an insect carry-

ing a virus that caused beet leaves to curl up and turn yellow; both the tops and roots shriveled and ceased to grow. As the "blight," as the disease was called, reduced the production of beets, the harvest was not sufficient to justify operation. The infestation continued for several years, and the company closed the Nampa plant in 1911 and in 1916 moved the machinery to Spanish Fork, Utah.

U&I's only remaining plant in Idaho in the 1970s was the large Idaho Falls factory. As U.S. government policy became increasingly less favorable to the sugarbeet industry, profits evaporated; in 1979 the company closed all of its remaining factories, including the one in Idaho Falls.

Beet sugar factories were also built in Idaho by David Eccles, a Mormon entrepreneur whose fortune was triggered by supplying timber during the Wood River excitement of the 1880s. He had followed the Oregon Short Line and established the immensely successful Oregon Lumber Company at Baker. Eccles founded the Amalgamated Sugar Company, made an arrangement with Henry Havemeyer and the American Sugar Refining Company similar to that of U&I Sugar, and built plants at Burley (1912), Twin Falls (1916), and Paul (1917). Later refineries built or acquired by Amalgamated included one in 1922 at Whitney (near Preston); one in 1938 at Nyssa, Oregon, that served many southwestern Idaho farmers; and one in 1942 at Nampa. The factories in Burley and Whitney were closed in recent years, but those in Twin Falls, Paul, Nampa, and Nyssa are still in operation at this writing.

## SHEEP AND CATTLE

The high price of meat turned many disappointed miners to stockraising and farming. There were abundant grazing resources in Idaho, some of which were opportunely used by Captain Richard Grant of Fort Hall. During the mining rushes of the

1860s herds were driven to Idaho from Nebraska, Texas, California, and Oregon. Longhorns, Durhams, and shorthorns dotted the Lost, Lemhi, and Portneuf river valleys, Cassia and Goose creeks, the Bruneau country, the Beaverhead and Snake River valleys. Mexican vaqueros, American cowboys, and Mormon farm boys were common sights in the summer mountain areas. Inevitably, there were also cattle- and horse-rustlers.<sup>14</sup>

The cost of raising cattle in the early territorial years was slight. Eastern Idaho was almost one big cattle ranch in the 1870s and early 1880s. Cattle grazed on the public range, looked after themselves, and were rounded up and trailed to market. By the thousands they were driven from eastern Oregon and southern Idaho to stockyards at Cheyenne and then shipped to Omaha, Kansas City, and Chicago. Idaho cattlemen did well until the hard winters of the 1880s.

When the Oregon Short Line was completed, sheep were introduced to the open range along with cattle. With an abundance of little-used pastureland, Idaho was attractive to sheepmen. In 1893 the Idaho Wool Growers Association was organized, with Frank R. Gooding (later U.S. senator) as president. Flocks varied from 2,000 to 3,000 head. With his sheepdog as inseparable companion, the herder moved the sheep from one grazing area to another to prevent denuding. Early spring lambs were shipped to market in late summer and early fall. Mountain Home, Ketchum, Idaho Falls, Soda Springs, and St. Anthony were important lamb-shipping centers.

As in other states and territories, cattlemen and settlers regarded sheepmen as intruders. Although some ranchers ran both sheep and cattle, most cattlemen were convinced that sheep cropped the grass too close, fouled the range, and slipped through fences to damage crops. (Sheepmen also complained about cattle, whose feet cut deep pathways in the range.) Cattlemen induced the legislature to pass an act making it illegal to trail sheep where cattle had been grazing, but territorial law could not apply to public land. Ineffective enforcement led cattlemen (and settlers) to resort to extralegal action. Warnings were posted; sheep camps were attacked; springs and sheep were poisoned; and destructive fires were started. In 1892 one sheepman was forced to remove his sheep from Lemhi Valley.

A few herders were murdered. In February 1896 two sheepherders were found dead in their camp in Shoshone Basin; they were presumed shot by an agent of cattlemen. The prime suspect was Jackson Lee "Diamond Field Jack" Davis. The widely publicized trial in Albion, Cassia County, in 1897 featured William Borah for the prosecution and James Hawley for the defense. Davis, found guilty, was given the death sentence. In October, shortly before Davis was to be hanged, two leading ranchers admitted killing the herders and pled self-defense. In 1901 the State Board of Pardons established quite conclusively that Diamond Field Jack had not murdered the sheepherders but only commuted his sentence to life imprisonment. In 1902 Davis was granted an unconditional pardon by Governor Frank W. Hunt, who succeeded Governor Steunenberg. Although many cattlemen adopted a more tolerant attitude toward sheepmen thereafter, raids continued on sheep camps and flocks were scattered for several years.

At the suggestion of President Theodore Roosevelt, who had personally witnessed overgrazing and undisguised range warfare, the United States government adopted an orderly grazing policy for all federal lands in 1905. Grazing permits were required, fees were paid, and grazing lands were controlled as to the number of stock and the length of the season. The program was later strengthened by the Taylor Grazing Act of 1934.

#### TIMBER

Idaho's lumber industry, which ranked second only to agriculture in economic importance, reaches back to early days when Lewis and Clark felled large trees near Orofino to make

canoes, when the Reverend Mr. Spalding operated a sawmill on the Clearwater in 1840, and when timber was cut for miners' cabins, mines, and business establishments during the gold rush of the early 1860s. Initial methods were crude but effective. Men used a pit saw or whipsaw to split a timber lengthwise. A log was rolled over a pit or onto a scaffold. One man stood under the log and pulled the saw downwards while the other stood on the log and guided the saw. Trees were cut and logs were trimmed with a broadax. As demand for lumber increased, sawmills were introduced-at first powered by water, later by steam. A sawmill was erected in Franklin in 1860, a larger one in the Boise Basin in 1863, and several dozen dotted important mining and agricultural settlements by the 1870s and 1880s. In 1899 the Bureau of the Census reported eighty-seven sawmills in Idaho producing more than 65 million board feet of lumber per year.

The railroads were important customers of sawmill operators, and the completion of the Oregon Short Line and Northern Pacific railroads and their branches around the turn of the century made possible a more thorough exploitation of Idaho's rich timber resources.

The most important figure in Idaho's fledgling forest industry was Frederick Weyerhaeuser of St. Paul, Minnesota. Immigrating from Germany as a youth in 1852, Weyerhaeuser started in the lumber business in Rock Island, Illinois, in 1856 in partnership with his brother-in-law, F. C. A. Denkmann. Their business prospered and they expanded into larger operations in Minnesota and Wisconsin. Through these enterprises Weyerhaeuser and his four sons became associated with prominent lumber families—the Lairds and Nortons of Winona, Minnesota; the Mussers of Muscatine and the Youngs, Lambs, and Joyces of Clinton, Iowa; the Ingrams, Carsons, and Moons in Eau Claire; the Humbirds of Mason; and the Rutledges of Chippewa Falls—all in Wisconsin.

The Great Lakes region, which had been the center of lumber

495

production in the United States after the Civil War, was largely cut over by 1900; the forests of Michigan, Minnesota, and Wisconsin were being rapidly depleted; and leading lumbermen began to close operations on the upper Mississippi and Chippewa rivers. With the Northern Pacific Railway offering timberlands for sale in Washington, Oregon, and Idaho (lands were granted by the government to help finance the railroad), many timber operators quite naturally shifted to the Pacific Northwest. Frederick Weyerhaeuser had seen the graphic display of Idaho's splendid timber resources at the Columbian Exposition in Chicago in 1893. Now he was determined to acquire such properties for himself and his midwestern lumber associates. Between 1899 and 1908 these families put their money into seven Idaho ventures, five of them north and two of them south of the Salmon River canyon, which represented the bulk of Idaho's lumber production before World War I.

Weyerhaeuser's representative was Charles O. Brown, a native of Maine with lengthy experience in Michigan. Brown had moved to the Clearwater in north Idaho, where his son Nat and son-in-law Theodore Fohl joined him. After exploring the timberland, they assured Weyerhaeuser and John A. Humbird that the forests were worth purchasing. In the summer of 1900 Weyerhaeuser and Humbird purchased Northern Pacific Railway scrip entitling them to 40,000 acres on the Clearwater River. They instructed Brown to choose lands and file claims. Brown was aware that a competitor, W. E. McCord, a wealthy lumberman of Chippewa Falls, Wisconsin, had employed a man named Bussell to do the same. The first to make the selections, fix the legal boundary lines, file descriptions at the General Land Office in Lewiston, and offer payment would get the timberland.

As it happened, the crews of Brown and Bussell finished their surveys on the same September afternoon. Bussell started for the railhead at Orofino. The youthful Nat Brown followed him on

horseback. By midnight Brown had covered about twenty-five miles. Reaching a rancher's house, he smelled fresh steaming coffee and guessed that Bussell was inside renewing himself. Brown quietly entered the stable, exchanged his jaded horse for a fresh mount, and galloped on. Suspecting that McCord had a fast locomotive ready at Orofino to speed Bussell on to Lewiston, Brown decided he would try a bluff. He arrived in Orofino, stabled his horse, and asked the hotel owner: "Is my engine ready?" The hotelman responded: "Yes, and I have a letter authorizing you to use it." Brown boarded the train, arrived in Lewiston around 7 a.m., found the holder of the scrip, and copied out the boundary descriptions from notes he had brought with him. He then rushed over to the land office and the deed was done. McCord, who had waited for Bussell in Lewiston, "seemed greatly surprised and agitated."<sup>15</sup>

These promising lands became the nucleus of holdings of the Clearwater Timber Company, organized on December 13, 1900, with an authorized capital of \$500,000. With Humbird as president and Weyerhaeuser as vice-president, the company owned one of the finest bodies of Western white pine in the nation, acquired at a cost of a little more than \$6 per acre. The company continued to acquire additional land and by 1927 owned about 220,000 acres with about 2 billion board feet of white pine and an equal amount of other species.

At the same time Weyerhaeuser and associates expanded to the Pend Oreille-Kootenai district farther north, where the Northern Pacific crosses the state on its way from Spokane to Missoula. Weyerhaeuser and Edward Rutledge got off the train at Sandpoint; inspected the pine, red fir, larch, and cedar of the Priest River Valley; purchased land from the Northern Pacific; and also bought the Sandpoint Lumber Company, which owned a single-band mill and some appurtenant timberland. On December 6, 1900, Weyerhaeuser, Humbird, and Rutledge organized the Humbird Lumber Company, capitalized at \$500,000.

Original from UNIVERSITY OF MICHIGAN 497

The Sandpoint mill was converted to a two-band operation, another sawmill was set up five miles away at Kootenai, and ample log-storage facilities were provided along the shore of Lake Pend Oreille. By 1931 the company had produced more than 2 billion board feet of lumber.

A few months after the organization of the Clearwater and Humbird companies, Edward Rutledge persuaded the Weyerhaeuser associates to acquire approximately 26,000 acres of Northern Pacific white-pine lands and 30,000 acres of state lands as the nucleus for the Edward Rutledge Timber Company, organized in October 1902 with an authorized capital of \$200,000. The timber was in the watersheds of the St. Joe and St. Maries rivers. For a variety of reasons the company was never able to pay any dividends, and in 1930 the properties were taken over by Potlatch Forests, Inc.

A fourth corporation, also organized in 1902 and with an equally unfavorable earnings record, was the Bonners Ferry Lumber Company, which had a mill site, 13,000 acres of timberland, and rights to the waters of the Kootenai River. Unquestionably, the setting of operations was beautiful. One fall a contributor to the company newspaper became lyrical: "The folds of the forest carpet form deep valleys over which the mountains tower in quiet dignity, outlined in sharp, rugged grandeur against the sky."<sup>16</sup> The operation turned out to be not so grand. There were fires, floods, and problems with the railroad. Earnings never exceeded expenses. Production rose to about 13 million board feet in 1904, reached more than 50 million in 1913, and then tapered off until coming to a stop in 1926.

The most ambitious venture of the Weyerhauser group was the Potlatch Lumber Company. In 1901 and 1902 William Deary purchased state timber and other lands in the Palouse-Clearwater drainage areas in the name of the Northland Pine Company. These acquisitions were sold, along with others acquired by Henry Turrish for the Wisconsin Log and Lumber

Company, to Potlatch in March 1903. The Potlatch Lumber Company was organized with a capital of \$3 million, later raised to \$8 million. Frederick Weyerhaeuser's son Charles was elected president, Henry Turrish vice president, and William Deary general manager. The company soon absorbed several local concerns, including the Palouse River Lumber Company.

Although consideration was given to locating the mill at Moscow, Deary bought a site north of Moscow from independent timber owners and ranchers. In 1906 Deary built a gigantic belt-driven mill at Potlatch, establishing there one of the outstanding company towns in the West. In 1907 he constructed (in the name of the Washington, Idaho, and Montana Railway Company) forty-five miles of common-carrier logging railroad from Palouse, Washington, to Bovill, Idaho, where it connected with the Chicago, Milwaukee, and St. Paul Railroad. Three years later a second mill, this one electrically driven, was built at Elk River, east of Potlatch. The timber was the highest quality. One famous tree, "The King of the White Pines," was 207 feet high, measured 6 feet 9 inches across the butt, and yielded 29,000 feet of lumber when processed in the mill.

Although it sawed an average of 131 million board feet of lumber annually throughout the period from 1908 to 1927, the company was a marginal enterprise, losing money most of those years. Logging and transportation costs were high, regional markets for ponderosa, fir, and larch spotty, and the regional market uncertain. Frederick Weyerhaeuser once declared that the name Potlatch, which signified an Indian feast accompanied by lavish gifts, was appropriate, for the giving of money to the company by lenders and stockholders never ended and little came back.<sup>17</sup>

The first of the companies in southern Idaho, the Barber Lumber Company, also a Weyerhaeuser affiliate, was organized in July 1902. It included 25,000 acres of timberland on Grimes and More's creeks, tributaries to the Boise, purchased from

Frank Steunenberg. The firm was capitalized for \$150,000. The second was the Payette Lumber and Manufacturing Company, organized in January 1902, which took over stumpage and timberlands in the Payette Basin originally purchased by William Deary for Northland Pine and Henry Turrish for Wisconsin Log and Lumber. These holdings included 33,000 acres of stumpage purchased from the state for \$184,000 in 1902. The firm was capitalized for \$500,000.

Barber Lumber struggled. There were problems with log drives; some of the timberlands were more suited to grazing than to logging; and legal hassles plagued the company. One suit (which involved Borah) charged conspiracy to defraud the government in acquiring timberlands. Barber Lumber Company was finally cleared of the charge, but its earnings remained far below expectations.

Meanwhile, Payette Lumber and Manufacturing Company continued to acquire valuable timber: by the end of 1913 the company owned 154,000 acres. On December 24, 1913, the company merged with Barber to form the Boise Payette Lumber Company, with a paid-in capital of \$7 million. Total timberlands of the combined firm were 200,000 acres. C. A. Barton, the new manager, built the company's own rail line, the Intermountain Railway, to transport logs from Centerville to Arrowrock Dam Junction and on to a large new mill in Emmett, using rails constructed by the U.S. Reclamation Service to build Arrowrock Dam. The firm had satisfactory earnings until the depression of the 1930s.

The men who worked for Idaho's lumber companies were mostly young, rugged, and tough. Some were Scandinavian immigrants, some were unemployed miners, some were French-Canadians (Canuckers). They took pride in their work, understood the risks, and tolerated the crude dwellings and rough life. The company tried to employ skilled cooks, even though the staples often consisted of pancakes, sourdough, salt pork,

baked beans, and strong coffee. Employees worked long hours. They were not unionized until the Industrial Workers of the World (IWW) came to the Northwest shortly after its organization in Chicago in 1905. One of the IWW's organizers was William D. Haywood. Members of the "one big union" were often called Wobblies, a term that is said to have originated as a Chinese distortion of IWW—"I wobbly wobbly." The IWW's Lumber Workers Union did much to alleviate harsh conditions in the logging camps.

Until technology improved, most of the companies built mills alongside railways, used two-man saws, drew logs to streams or to railroad loading points by horses, and transported logs by streams or rail or both. Labor policies were determined by the market, not by collective bargaining. Companies tended to cut tracts swiftly and exit quickly off the land, encouraged by local property taxes, which remained the same year after year whether or not the timber was cut.

Moreover, threats of costly fires were real. The north Idaho and Montana fire of 1910 was unparalleled in the history of the United States. With 744 blazes, Idaho suffered 1.7 million scorched acres—one sixth of its northern forest lands. Many mines were also destroyed, and several communities, including the town of Wallace, were devastated. Smoke from the fire drifted across the continent as far east as Boston and on to Europe. Partly to control fires, and partly out of the desire to stabilize the industry, the operators formed the West Coast Lumbermen's Association in 1911. (The United States Forest Service, which has provided efficient fire control in recent years, did not fight fires effectively until the 1930s.)

Although these companies often earned irregular profits or none at all, their owners and officers adjusted to changing conditions in the market, the forces of nature, and the work force. By rational planning for full utilization of timber, they contributed materially to the economic development of Idaho. They provided employment for hundreds, stimulated the growth of cities and towns, produced lumber for city residents and farmers, paid taxes to local governments and the state, and set the stage for long-term policies that are still benefiting Idaho.

#### CHAPTER TWENTY: SOURCES

Sources on Idaho agricultural settlements before World War I include Hugh Lovin, "Sage, Jacks, and Snake Plain Pioneers," Idaho Yesterdays 22 (Winter 1979):13-24; W. Darrell Gertsch, "Water Use, Energy, and Economic Development in the Snake River Basin," Idaho Yesterdays 23 (Summer 1979):58-72; Hugh Lovin, "Footnote to History: The Reservoir ... Would Not Hold Water," Idaho Yesterdays 24 (Spring 1980):12-19; Charles Coate, "Federal-Local Relationships on the Boise and Minidoka Projects, 1904-1926," Idaho Yesterdays 25 (Summer 1981):2-9; Hugh T. Lovin, "Free Enterprise and Large-Scale Reclamation on the Twin Falls-North Side Tract, 1907-1930," Idaho Yesterdays 29 (Spring 1985):2-14; Barbara E. Perry, "Arrowrock Dam Is Built," Idaho Yesterdays 29 (Spring 1985):15-23; Leonard J. Arrington, "Irrigation in the Snake River Valley: An Historical Overview," Idaho Yesterdays 30 (Spring-Summer 1986):3-11; Hugh Lovin, "How Not to Run a Carey Act Project: The Twin Falls-Salmon Falls Creek Tract, 1904-1922," Idaho Yesterdays 30 (Fall 1986):9-15, 18-24; Livingston-Little, An Economic History of North Idaho, 53-64; Carter, ed., Pioneer Irrigation: Upper Snake River Valley; Murphy, "Early Irrigation in the Boise Valley"; H. J. Kingsbury, Bucking the Tide (Seattle: Ganis and Harris, 1949); Beal, A History of Southeastern Idaho; Lovin, "The Carey Act in Idaho, 1895-1925," Pacific Northwest Quarterly 78 (October 1987):122-33; Mikel H. Williams, The History of the Development and Current Status of Carey Act Projects in Idaho (Boise: Idaho Department of Reclamation, 1970); Bruce L. Schmalz, "Headgates and Headaches," Idaho Yesterdays 9 (Winter 1965-66):22-25; J. Meredith Neil, "A Forgotten Alternative: Reclamation by the States," Idaho Yesterdays 9 (Winter 1965-66):18-21; Bureau of Reclama-

Digitized by Google

tion, U.S. Department of Agriculture, Boise Federal Reclamation Project, Conservation Bulletin No. 26 (Washington, D.C.: Government Printing Office, 1942); F. Ross Peterson and W. Darrell Gertsch, "The Creation of Idaho's Lifeblood: The Politics of Irrigation," Rendezvous: Idaho State University Journal of Arts and Letters 11 (Fall 1976):53-61; William Darrell Gertsch, "The Upper Snake River Project: A Historical Study of Reclamation and Regional Development, 1890-1930" (Ph.D. dissertation, University of Washington, 1974); Patricia Lyn Scott, "Idaho and the Carey Act, 1894-1930" (M.A. thesis, University of Utah, 1983); Neil H. Carlton, "A History of the Development of the Boise Irrigation Project" (M.A. thesis, Brigham Young University, 1969); William E. Smythe, The Conquest of Arid America, rev. ed. (1905; repr., Seattle: University of Washington Press, 1969); Hugh T. Lovin, "A 'New West' Reclamation Tragedy: The Twin Falls-Oakley Project in Idaho, 1908-1931," Arizona and the West 20 (Spring 1978):5-24; Michael C. Robinson, Water for the West: The Bureau of Reclamation, 1902-1977 (Chicago: Public Works Historical Society, 1979); and Alfred E. Golzé, Reclamation in the United States (Caldwell: Caxton Printers, 1961).


A broadly focused recent article that summarizes much research is Hugh Lovin, "Water, Arid Land, and Visions of Advancement on the Snake River Plain," *Idaho Yesterdays* 35 (Spring 1991):3-18.

Idaho's early sugar beet industry is described in Kenneth J. Williams, "Sugar-Beet Growing in Ada and Canyon Counties, Idaho," *Pacific Northwest Quarterly* 42 (July 1951):203-10; Leonard J. Arrington, "Launching Idaho's Sugar Beet Industry," Idaho Yesterdays 9 (Fall 1965):16-27; Leonard J. Arrington, Beet Sugar in the West: A History of the Utah-Idaho Sugar Company, 1891-1966 (Seattle: University of Washington Press, 1966); and J. R. Bachman, Story of the Amalgamated Sugar Company, 1897-1961 (Caldwell: Caxton Printers, 1962).

Sources on the beginnings of Idaho's important cattle-grazing and sheep-growing industry include: Alexander Campbell McGregor, Counting Sheep: From Open Range to Agribusiness on the Columbia Plateau (Seattle: University of Washington Press, 1982); Edward N. Wentworth, America's Sheep Trails (Ames: Iowa State College Press, 1948); Marion Clawson, The Western Range Livestock Industry (New York: McGraw Hill Co., 1950); Fite, The Farmer's Frontier, 1865–1900; J. Orin Oliphant, On the Cattle Ranges of the Oregon Country (Seattle: University of Washington Press, 1968); and Charles S. Walgamott, Six Decades Back (1936; repr., Moscow: University of Idaho Press, 1990).

Sources on the beginnings of Idaho's lumber industry include Beal and Wells, History of Idaho, 2:192-99; Hawley, History of Idaho, 1:503-16; Ralph Hidy, "Lumbermen in Idaho: A Study in Adaptation to Environment," Idaho Yesterdays 6 (Winter 1962):2-17; Ralph W. Hidy, Frank Ernest Hill, and Allen Nevins, Timber and Men: The Weyerhaeuser Story (New York: The Macmillan Co., 1963); Keith C. Petersen, Company Town: Potlatch, Idaho, and the Potlatch Lumber Company (Pullman and Moscow: Washington State University Press and Latah County Historical Society, 1987); Fred W. Kohlmeyer, Timber Roots: The Laird, Norton Story, 1855-1905 (Winona, Minnesota: Winona County Historical Society, 1972); S. Blair Hutchison, "A Century of Lumbering in Northern Idaho," The Timberman 39 (August, September, and October 1938); Robert Ficken, "Weyerhaeuser and the Pacific Northwest Timber Industry, 1899-1903," Pacific Northwest Quarterly 70 (October 1979):146-65; John Fahey, "Big Lumber in the Inland Empire: The Early Years, 1900-1930," Pacific Northwest Quarterly 76 (July 1985):95-103; John Fahey, The Inland Empire: Unfolding Years, 1879-1929 (Seattle: University of Washington Press, 1986), esp. 188-213; and Meinig, The Great Columbia Plain.

Digitized by Google



108.

107. James H. Hawley, governor from 1911 to 1913, wrote a monumental three-volume *History of Idaho* (1920) that gives a detailed description of Idaho's development to 1920. ISHS 64–138.18. 108. The land drawing at Twin Falls in 1905 attracted a large crowd. ISHS 78–32.2.




110.

109.

109. This steam thresher was on the Camas Prairie in Idaho County about 1905. ISHS 1274-B.

110. Harvesting grain in the Palouse, a heavy wheat-producing area, was a community affair. ISHS 60-52.806.

Digitized by Google



111.




112.

111. This Amalgamated beet sugar factory south of Twin Falls was built in 1916. ISHS 73-221-619B.

112. Sugar beets were a popular commercial crop in most irrigated valleys. ISHS 65-41.6.

Digitized by Google

#### HISTORY OF IDAHO




114.

113. Basque sheepherder, his wagon, and a dog were a familiar sight in Idaho's grazing country. ISHS 78-37.100/M.


114. Sheep shearing on the Brown-Crocker Ranch northeast of Filer required the efforts of several talented men. ISHS 73-221.646.

Digitized by Google



116.

115. Summer sheep ranges, like Corral Creek and Trail Creek, provided the best grazing in warm months. ISHS 75-76.12/B. 116. The whipsaw was most commonly used for cutting logs until sawmills were established. ISHS 2746.



117. An example of the many sawmills erected near villages was Erickson's Mill at Reubens, about 1902. DONATED BY GEORGE WELLS, OROFINO, UIL 5-92-1.

118. Forest fires were often devastating before the 1930s, when U.S. Forest Service crews began to provide effective fire-fighting protection. C. J. BROSNAN COLLECTION, UIL 6-169-1.

Digitized by Google



119. Workers for the Milwaukee Lumber Company carry burned timber from the 1910 fire. ISHS 72-139.6.

Digitized by Google

119.



120.

120. Idaho rivers were jammed with logs during the cutting season. ISHS 70-70.29.

Digitized by Google Original from UNIVERSITY OF MICHIGAN Original from

# N O T E S

#### CHAPTER 1

1. This and the following quotations are from Bruccoli, Conversations with Hemingway, 63-64.

2. Walker, "The Geologic History of the Snake River Country of Idaho," 24-25.

3. Ibid., 30.

4. Ibid.

#### CHAPTER 2

1. There are differences of opinion among archaeologists about several of the matters discussed in this chapter. I have read the sources listed at the end of the chapter and have made the best judgment possible on the basis of the sometimes conflicting interpretations of the evidence. I am particularly grateful to Thomas Green, former Idaho State Archaeologist, for reading this chapter and suggesting changes. However, he should not be held responsible for any of my conclusions.

513

Digitized by Google

2. This classification is used in Butler, "Prehistory of the Snake and Salmon River Area," 127-34.

#### CHAPTER 3

1. "Idaho's Indian Population in 1800," Idaho Historical Society Reference Series No. 29, December 1964.

2. [Sven Liljeblad], "The Indians of Idaho," typewritten circular distributed by the Idaho State Historical Society.

3. I have relied very heavily on Walker, *Indians of Idaho*, 132-57. Chapter Three is largely written from this informative book.

4. Contemporary early references to Bannock Indians are vague and unclear. Early trapper-explorer Alexander Ross, while confused about Bannocks and Sheepeaters (or Mountain Shoshoni), usually referred to Banattee or Bannattee, but in his 1855 publication he once varied that with Bannack. Peter Skene Ogden's Banague (June 3, 5, 1828) is relevant, as is John Work's Banack (April 8, 19, 1831). Frémont wrote of the Pannack, and this term was also used by Howard Stansbury. In his chapter for Beal and Wells, *History of Idaho* (1:38), Sven Liljeblad, Idaho's linguistic analyst, concluded that the Paiute newcomers who associated with the Shoshoni called themselves "panakwate," a word that early white visitors changed to "Panak" or "Bannack." By 1862, however, Frémont's identification was ignored and Idaho's Indians were commonly referred to as Bannock, even though in Montana Bannack was the preferred spelling (and was adopted by the first miners in the Boise Basin who called their district West Bannack). Since the Indians who occasionally wandered into Montana were from Idaho, it seems logical to use the common Idaho spelling. Brigham Madsen entitled his book The Bannock of Idaho, as did Robert F. and Yolanda Murphy in their essay, "Northern Shoshone and Bannock," in D'Azevedo, Handbook of North American Indians: Great Basin, 284-307.

5. The last four paragraphs are almost a paraphrase of Sven Liljeblad, "The Indians of Idaho," Idaho Historical Series, Number 3, 1960.

Digitized by Google

#### CHAPTER 4

1. Brief biographies of Lewis and Clark and a summary of the Lewis and Clark Expedition by John L. Loos appear in Howard R. Lamar, ed., *The Reader's Encyclopedia of the American West* (New York: Thomas Y. Crowell Co., 1977), 221-22, 663-65.

2. Brosnan, *History of the State of Idaho*, 42. Rees says the flag carrier was McNeal, another member of the party. Rees, "The Sho-shoni Contribution," 6.

3. Thwaites, ed., Original Journals of Lewis and Clark Expedition, 2:335; Moulton, ed., The Journals of the Lewis and Clark Expedition, 5:74. The rules of spelling had not yet been agreed upon at the time the captains wrote, and their orthography is both erratic and imaginative. Clark spelled "Sioux" six different ways. The same with capitalization and grammar, which are reproduced faithfully in the published journals. Partly for this reason, the published journals are slow going. I hope professional purists will excuse me for regularizing the spelling, capitalization, and punctuation in this chapter. However, I have changed not a word.

4. Thwaites, Original Journals, 2:339-43; Moulton, The Journals, 5:79.

5. Moulton, The Journals, 5:91.

6. Thwaites, Original Journal, 2:362-63.

7. In Shoshoni, what we call brother and cousin is a single word that means both, so we cannot be sure whether Cameahwait was her brother or her cousin.

8. Ibid., 2:362-63.

9. Quoted in Kenneth N. Owens, "Sacagawea," in Lamar, ed., *The Reader's Encyclopedia of the American West*, 1055. Although most biographies of this young Indian woman use the spelling "Sacajawea," the journals of Lewis and Clark suggest that the hard "g" is nearer what they tried to report although they had an incorrect spelling. This is the preferred spelling of the U.S. Geographic Names Board.

10. So much attention has been given to "Sacajawea" that one can be led to believe, as Bernard DeVoto observed, that "Lewis, Clark and their command were privileged to assist in the Sacajawea Expedition," DeVoto, *The Course of Empire*, 478. The journals of the captains clearly indicate that Sacagawea was a good traveler and helpful in Shoshoni country, but Lewis and Clark were their own guides, sometimes aided by native scouts.

11. Thwaites, Original Journals, 2:380, 3:26.

12. Ibid., 3:51; Moulton, The Journals, 5:185-86.

13. Thwaites, Original Journals, 3:68; Moulton, The Journals, 5:205.

14. Thwaites, Original Journals, 3:68; Moulton, The Journals, 5:206-7.

15. Thwaites, Original Journals, 3:74; Moulton, The Journals, 5:215.

16. Thwaites, Original Journals, 3:82; Moulton, The Journals, 5:226-27. The journals mention a son of Twisted Hair who later became the famaous Chief Lawyer, whom we shall refer to in Chapter Thirteen.

17. Thwaites, Original Journals, 4:360-61, 365.

18. Quoted in Billington, Westward Expansion, 448.

19. The quotations are given in Johansen and Gates, Empire of the Columbia, 78.

20. Thwaites, Original Journals, 3:365, 5:21.

21. Ibid., 5:120, 139, 143, 166.

22. Robert Carriker, "Following the Trail of the Captains," 29.

23. Compare Beal and Wells, History of Idaho, 1:77.

24. Owens, "Sacagawea," in Lamar, ed., The Reader's Encyclopedia, 1055.

25. Howard R. Lamar, "Jean Baptiste Charbonneau," in Lamar, ed., The Reader's Encyclopedia of the American West, 190-91; and Ann W. Hafen, "Jean Baptiste Charbonneau," in Leroy R. Hafen, ed., The Mountain Men and the Fur Trade of the Far West, 10 vols. (Glendale, Calif.: Arthur H. Clark Co., 1965-70), 1:205-24.

26. Burton Harris, John Colter: His Years in the Rockies (New York: Charles Scribner's Sons, 1952).

27. Lavender, The Rockies, 48.

28. John L. Loos, "Lewis and Clark Expedition," in Lamar, ed., *The Reader's Encyclopedia*, 664–65.

29. See Gary E. Moulton, "On Reading Lewis and Clark," 28.

30. DeVoto, The Journals of Lewis and Clark, iii.

#### CHAPTER 5

1. Tyrell, ed., David Thompson's Narrative of His Explorations in Western America, 414-15.

2. Byron Defenbach, *Red Heroines of the Northwest* (Caldwell: Caxton Printers, 1929); J. N. Barry, "Madame Dorion of the Astorians," *Oregon Historical Quarterly* 30 (1929):272 ff.

3. Alexander Ross, *The Fur Hunters of the Far West*, 2 vols. (London, 1855), 1:202-3, as quoted in Beal and Wells, *History of Idaho*, 1:114.

4. Beal and Wells, *History of Idaho*, 1:122, states that the massacre occurred during Mackenzie's second expedition, 1819-20.

5. Ibid., 1:122-23.

6. Ross, Fur Hunters, 2:54-59, quoted in Beal and Wells, History of Idaho, 1:130.

7. Ross, Fur Hunters, 2:66-67.

8. Defenbach, Idaho: The Place and Its People, 1:140-41.

9. Rufus Sage, Scenes in the Rocky Mountains (Philadelphia, 1846), 29.

10. Billington, The Far Western Frontier, 44-55.

11. William H. Goetzmann, "The Mountain Man as Jacksonian Man," American Quarterly 15 (Fall 1963):402-15.

12. Quoted in Sears, "Trail Blazer of the Far West," 60.

13. Morgan, Jedediah Smith and the Opening of the West, 7.

14. Francis Haines, Jr., "Francois Payette," 15.

15. Farnham, Travels in the Far Northwest, 1839–46 (Cleveland: Arthur H. Clark Co., 1906), 120–23.

16. Washington Irving, Adventures of Captain Bonneville (Paris, 1837), 55–57, quoted in Beal and Wells, History of Idaho, 1:180–81.

17. Beal and Wells, History of Idaho, 1:179.

18. Pierre's Hole was the scene of the annual rendezvous of mountain men and suppliers of 1832—"The Great Rocky Mountain Fair." The valley was permanently settled in 1882 and now bears the name Teton Valley.

19. Francis Fuller Victor, The River of the West (Hartford, 1871), 164.

20. Biedleman, "Nathaniel Wyeth's Fort Hall," 211-12.

21. F. G. Young, ed., The Correspondence and Journals of Captain Nathaniel J. Wyeth, 1831-1836 (Eugene, Ore., 1899), 146-47.

22. John K. Townsend, Narrative of a Journey Across the Rocky Mountains to the Columbia River (Philadelphia, 1839), 107, quoted in Beal and Wells, History of Idaho, 1:187.

23. Many scholars have posited a vigorous competition between Fort Hall and Fort Boise, and hypothesized that McKay was encouraged to drive Wyeth out. But a careful study of the letters and documents exchanged between Wyeth and his backers in Boston suggests that McKay and Wyeth planned their ventures together and did not see each other as opponents. See Bradford Cole, "The Letter Book of Henry Hall: An Edited Version with an Introduction" (Master's thesis, Utah State University, 1986).

24. Goetzmann, Exploration and Empire, 101-4. See also Morgan, Jedediah Smith, 187-88, 343-47.

#### CHAPTER 6

1. Mrs. Spalding's diary is quoted in Haines, *The Story of Idaho*, 53.

2. Drury, Spalding and Smith, 252-53.

3. Ibid., 248.

4. Charles Wilkes, Narrative of the U.S.A. Exploring Expedition (Philadelphia, 1844), 460, as quoted in D. E. Livingston-Little, An Economic History of North Idaho, 1800–1900 (Los Angeles: Journal of the West, 1965), 17.

5. Ibid., 18.

6. Barber and Martin, Idaho in the Pacific Northwest, 31.

7. Francis Haines, "Cayuse Indians" in Lamar, ed., The Reader's Encyclopedia of the American West, 186.

8. *Ibid*.

NOTES

9. Drury, Spalding and Smith, 336.

10. Oregon City Argus, April 5, 1861.

11. Quoted in Barber and Martin, Idaho in the Pacific Northwest, 32.

12. Livingston-Little, Economic History of North Idaho, 21.

13. Quoted in Cyprian Bradley and Edward J. Kelly, History of the Diocese of Boise, 1863-1952 (Boise: n.p., 1953), 1:78.

14. Brosnan, History of the State of Idaho, 102.

15. See Robert C. Carriker, "Direct Successor to De Smet: Joseph M. Cataldo, S.J., and Stabilization of the Jesuit Indian Missions of the Pacific Northwest, 1877–1893," *Idaho Yesterdays* 31 (Spring-Summer 1987):8–12.

16. Gerald McKevitt, "Jesuit Missionary Linguistics," 284.

17. Ibid., 286, 293-302.

18. See Lawrence G. Coates, "The Spalding-Whitman and Lemhi Missions: A Comparison," *Idaho Yesterdays* 31 (Spring-Summer 1987):38-46.

19. A Nez Perce reaction to the white missionaries is given in Allen P. Slickpoo, Sr., "The Nez Perce Attitude Toward the Missionary Experience," *Idaho Yesterdays* 31 (Spring-Summer 1987):35-37.

#### CHAPTER 7

1. Fremont's Expedition Report, as quoted in Defenbach, Idaho: The Place and Its People, 1:226.

2. Spence and Spence, eds., The Expeditions of John C. Fremont, 1:520-21.

3. Applegate, A Day with the Cow Column, 62-63.

4. Unruh, The Plains Across, 119-20, 185, 408.

5. Quoted in U.S. Bureau of Land Management, *Emigrant Trails of* Southern Idaho (Boise: Idaho State Office, U.S. Bureau of Land Management, 1989), 68.

6. E. S. McComas, as quoted in Fisher, Beyond the Rockies, 172.

7. Quoted in Unruh, The Plains Across, 165.

8. Schwantes, The Pacific Northwest, 90.

9. Fisher, Beyond the Rockies, 160.

10. These estimates are based on Unruh, The Plains Across, 119-20.

11. Quoted in Winther, The Great Northwest, 234.

12. Brigham D. Madsen, *The Bannock of Idaho* (Caldwell, Idaho: Caxton Printers, 1958), 77–79; Unruh, *The Plains Across*, 189–90, 215–16.

13. Madsen, The Bannock of Idaho, 124–25; Unruh, The Plains Across, 190–92.

14. Quoted in Madsen, *The Bannock of Idaho*, 124-25. I have regularized the punctuation and capitalization.

15. Ibid., 129-31.

16. Unruh, The Plains Across, 186-87.

#### CHAPTER 8

1. See Brigham Young's remarks in the Great Salt Lake City Bowery, May 31, 1857, in *Journal of Discourses*, 26 vols. (Liverpool, 1855–86), 4:326.

2. The best volume on the Utah War is Norman Furniss, *The Mor*mon Conflict 1850-1859 (New Haven: Yale University Press, 1960).

3. The Horse, a prominent earlier Bannock leader, and his Bannock band wiped out John Reed's Boise post in 1814 (see Chapter 5) and also raided Etienne Provost's crew near Great Salt Lake in 1824.

4. Madsen, The Bannock of Idaho, 107-8; Nash, "The Salmon River Mission," 31; Beal and Wells, History of Idaho, 1:261.

#### CHAPTER 9

1. Pierce prepared a long detailed account of this trip mentioned in the sources. He refers to no such guidance by Jane. In fact, his party had a hard time finding their way. The legend of Jane may have been an attempt to create another Sacagawea. See Burcham, "Reminiscences of E. D. Pierce, Discoverer of Gold in Idaho."

2. The mining laws of the Oro Fino district, as adopted on January 5, 1861, are given in *Idaho Yesterdays* 3 (Winter 1959–60):18.

3. There is a possibility that J. Marion More, present at Pierce in 1861, was not the M. More who was chairman of the meeting. A Moore family in recent times believe it was their grandfather, who was often confused with J. Marion More. At any rate, J. Marion was in Pierce and went also to Idaho City, of which he was one of the founders.

4. Goulder, Reminiscences, 230-32. McConnell, Early History of Idaho, devotes many pages to the outlaws and their methods: 60-78, 100-110. See also Goulder, Reminiscences, 221-23.

5. Goulder, Reminiscences, 206.

6. Livingston-Little, An Economic History of North Idaho, 35-36.

7. Donald N. Wells, "Farmers Forgotten: Nez Perce Suppliers of the North Idaho Gold Rush Days," *Idaho Yesterdays* 2 (Summer 1958):28-32.

8. Goulder, Reminiscences, 221-23.

9. Ibid., 240-41.

10. Ibid., 253.

11. Merle W. Wells, Gold Camps and Silver Cities, 8.

12. Ibid.

13. Ibid., 9.

14. Albert D. Richardson, Beyond the Mississippi... (Hartford, Conn., 1867), 500.

15. Dean L. May and Jenny Cornell, "Middleton's Agriminers: The Beginnings of an Agricultural Town," *Idaho Yesterdays* 28 (Winter 1985):2-11.

16. Wells, Gold Camps and Silver Cities, 10–11.

17. Our Cultural Heritage (Cottonwood, Ida.: Idaho State Office, U.S. Bureau of Land Management, 1987), 20-22.

18. Goulder, Reminiscences, 210-14.

19. Mike Dakis, "Bogus Gold," *Idaho Yesterdays* 5 (Summer 1961):2-7; Ira B. Cross, "Californians and Hard Money," *California Folklore Quarterly* 4 (July 1945):169-77.

20. Livingston-Little, An Economic History of North Idaho, 43.

#### CHAPTER 10

1. Ellis, That Word "Idaho," 8.

2. A full discussion is in Beal and Wells, History of Idaho, 1:335-37.

Digitized by Google

3. The full story of the episode is given in Hailey, *History of Idaho*, 66-76.

- 4. Beal and Wells, History of Idaho, 1:355.
- 5. McConnell, Early History of Idaho, 288.
- 6. Bancroft, History of Washington, Idaho, and Montana, 467.
- 7. Dakis and Dakis, "Guilty," 2. See also Boise News (Idaho City),

March 19, 1864.

8. Dakis and Dakis, "Guilty," 3, 5.

9. McConnell, Early History of Idaho, 254.

10. Beal and Wells, History of Idaho, 1:322, 324.

11. M. M. McPherson, "Reminiscences," manuscript in Idaho State University Museum, 34, as quoted in Beal and Wells, *History of Idaho*, 323-24.

12. McConnell, Early History of Idaho, 234, 250. McConnell spells the name Opdyke. See also Beal and Wells, History of Idaho, 1:324, 371. There is now some doubt about the early sensationalistic appraisals of Plummer. See Ruth Dakis Mather and F. E. Boswell, Hanging the Sheriff: A Biography of Henry Plummer (Salt Lake City: University of Utah Press, 1987).

13. McConnell, Early History of Idaho, 233.

#### CHAPTER 11

- 1. Wells, Gold Camps and Silver Cities 12.
- 2. Ibid., 13.
- 3. See Paul, Mining Frontiers, 29-30.
- 4. Romig, "Stamp Mills in Trouble," 166-69.
- 5. Ibid., 169.
- 6. Ibid., 172.
- 7. Ibid.
- 8. Ibid., 174.
- 9. Richardson, Beyond the Mississippi, 501.

10. A more extensive description appears in Paul, Mining Frontiers, 64-67.

11. William Wright [Dan De Quille, pseud.], History of the Big Bonanza: An Authentic Account of the Discovery, History, and Working of the World Renowned Comstock Silver Lode of Nevada (Hartford, Conn., 1876), 139.

- 12. Quoted in Wells, Gold Camps and Silver Cities, 28.
- 13. Richardson, Beyond the Mississippi, 505.
- 14. Wells, Gold Camps and Silver Cities, 28-29.
- 15. Ibid., 29.
- 16. Ibid., 31.
- 17. Quoted in ibid., 33-34.
- 18. Ibid., 34-35.
- 19. Ibid., 35-36.
- 20. Ibid., 37.

21. Fred Gilliard, "Early Theater in the Owyhees," Idaho Yesterdays 17 (Summer 1973):9-15.

22. See especially Richard E. Lingenfelter, The Hardrock Miners: A History of the Mining Labor Movement in the American West, 1863–1893 (Berkeley: University of California Press, 1974), 79–81.

23. Wells, Gold Camps and Silver Cities, 41-43.

24. Robert Froman, "The Red Ghost," American Heritage 12 (April 1961):95.

25. Deseret Weekly News (Salt Lake City), October 1, 1898, p. 496.

26. Rohe, "After the Gold Rush," 11.

27. H. C. Burchard, Report of the Director of the Mint (Washington, D.C., 1882), 194.

28. Rossiter W. Raymond, Statistics of Mines and Mining in the States and Territories West of the Rocky Mountains, House Exec. Doc. 210, 42d Cong., 3d Sess. (Washington, D.C.: Government Printing Office, 1873), 198.

29. Ibid., 1874, 143.

30. Derig, "Chinese of Silver City," 2.

31. Ibid., 3.

32. Derig, "Celestials," 19.

#### CHAPTER 12

1. "Letter Peter Maughan to Editor Deseret News, June 15, 1859," Deseret News, July 2, 1859.

Digitized by Google

2. See Leonard J. Arrington, "How the Saints Fed the Indians," Improvement Era 57 (November 1954):800-802, 814.

3. Ricks, ed., The History of a Valley, 48.

4. The major Fort Hall group traveled with Bannock associates (all Bannock were Northern Paiute, but not all Northern Paiute were Bannock). Their "homeland" was traversed by thousands of overlanders, and these Shoshoni-Bannock sometimes succumbed to the temptation to attack small and isolated white emigrant trains. The mounted Mountain or Lemhi Shoshoni, Sacagawea's people, ranged along the tributaries of the Salmon River into the Beaverhead country of western Montana. The unmounted Mountain Shoshoni or Sheepeaters were distributed across central Idaho and northwestern Wyoming. The Boise Shoshoni constituted a major mounted band larger than the Fort Hall Shoshoni and Northern Paiute peoples. Often referred to in early Idaho accounts as Snakes, they sometimes preyed upon emigrant parties along the Oregon Trail. Several Northwestern Shoshoni bands occupied the valleys of northern Utah. In addition, there were the Eastern Shoshoni under Chief Washakie, who occupied the Wind River Mountain area of Wyoming; the Gosiute and Western Shoshoni, who occupied the difficult desert area southwest of the Great Salt Lake and northern Nevada and sometimes took advantage of emigrants traversing the Nevada-California Trail; the Southern Shoshoni, who lived around Death Valley in southern California and Nevada and had their own dialect; and the large group of Plains-roaming Shoshoni (whom the Spaniards called Comanche), who introduced their compatriots to the horse. Confusingly, French and English explorers often referred to this last group as Snakes. See the linguistic and ethnological analysis of Sven Liljeblad, as given in Madsen, The Shoshoni Frontier and the Bear River Massacre, 4-12.

5. Cited in Madsen, "The Northwestern Shoshoni in Cache Valley," 29-30.

6. Ibid., 33.

7. Ibid.

8. Tullidge, "The Battle of Bear River," 197-98.

9. I have followed very closely Brigham Madsen's brilliant summary in "The Northwestern Shoshoni in Cache Valley," 28-44.

Digitized by Google

10. Simmonds, "Southeast Idaho as a Pioneer Mormon Safety Valve," 24.

11. Council Meeting, August 23, 1863, Minutes, Brigham Young Collection, 1855–77, LDS Church Library-Archives, 176–80.

12. Thomas Sleight, Journal, typescript, Utah State University Library, 50.

13. Record of President Young's Bear Lake Tour May 16 to May 26, 1864, MS, LDS Church Library-Archives; and Solomon F. Kimball, "President Brigham Young's First Trip to Bear Lake Valley," *Improvement Era* 10 (February 1907):296-303.

14. Sudweeks, "Early Agricultural Settlements in Southern Idaho," 144–45.

15. Lars Frederickson, *History of Weston, Idaho*, edited by A. J. Simmonds (Logan: Utah State University Press, 1972), 10-11.

16. Ibid., 11.

#### CHAPTER 13

1. See Wells, "Idaho and the Civil War."

2. The oath is reproduced in McConnell, Early History of Idaho, 292-93.

3. Quoted in Beal and Wells, *History of Idaho*, 1:378. See also Hailey, *History of Idaho*, 110-15, 130-35.

4. Hailey, *History of Idaho*, 134–35. A pro-Union account of the Fourth Legislature is given in McConnell, *Early History of Idaho*, 344–49.

5. Ibid., 378–83.

6. Quoted in Beal and Wells, History of Idaho, 381-82.

7. [H. N. Elliott, ed.], *History of Idaho Territory* (San Francisco, 1884; repr., Fairfield, Washington: Ye Galleon Press, 1973), 222. See also Dean L. May, "Mormon Cooperatives in Paris, Idaho, 1869–1896," *Idaho Yesterdays* 19 (Summer 1975):20–30.

8. McConnell, Early History of Idaho, 370-71.

9. Accounts of two members of Standifer's company are given in Hailey, *History of Idaho*, 50-60.

10. The account of this party is related in ibid., 86-87.

11. General George Crook: His Autobiography, Martin F. Schmitt, ed. (Norman: University of Oklahoma Press, 1960).

12. I realize that there are some problems with this text. Joseph spoke in Nez Perce; those who kept notes wrote in English. There are differing accounts, one presumably the text of a message and a shorter one being the substance of his remarks at the moment of surrender. Whatever the exact text, and whatever the contribution of C. E. S. Wood, Joseph was eloquent, and the reported message reminds one of General Robert E. Lee at his Civil War surrender. See Aoki, "Footnote to History: Chief Joseph's Words."

13. New York Times, June 23, 1878, as quoted in Canfield, Sarah Winnemucca, 135-36.

14. The Bannock War is described in Madsen, The Bannock of Idaho, 202-30; Brimlow, The Bannock Indian War of 1878; Can-field, Sarah Winnemucca, 123-49; and Corless, The Weiser Indians, 87-113.

15. Liljeblad, The Idaho Indians in Transition, 39.

16. The most recent summary of the Sheepeater campaign is in Corless, The Weiser Indians, 115-36.

#### CHAPTER 14

1. Arrington, Great Basin Kingdom, 286.

2. Madsen, North to Montana, 221.

3. Sidney Dillon letter quoted in Athearn, "The Oregon Short Line," 2.

4. Athearn, "The Oregon Short Line," 9.

5. Linus P. Brockett, Our Western Empire . . . (Philadelphia, 1882), 795-96.

6. Beal and Wells, History of Idaho, 1:512-13.

7. Ibid., 1:541.

8. Livingston-Little, Economic History of North Idaho, 75.

9. George Bird Grinnell, "Building the Northern Pacific," 11.

10. Ibid., 11-13.

11. Merrill Beal, Snake River Fork Country, 22-23. This is Beal's summary of the letter.

12. Athearn, "The Oregon Short Line," 11.

Digitized by Google

13. Quoted in Gilbert C. Fite, *The Farmers' Frontier*, 1865–1900 (New York: Holt, Rinehart and Winston, 1966), 188.

#### CHAPTER 15

1. Paul, The Far West and the Great Plains Transition, 252-82.

2. Hawley, History of Idaho, 1:486-87.

3. Idaho Tri-Weekly Statesman, December 14, 1880, as quoted in Spence, "Boom in the Wood River Mines," Idaho Yesterdays 23 (Summer 1979): 4.

4. Ibid., 8; Beal and Wells, History of Idaho, 1:572.

5. Strahorn, Fifteen Thousand Miles by Stage, 2:49.

6. Beal and Wells, History of Idaho, 1:574.

7. Spence, "Boom of the Wood River Mines," 9-12.

8. Quoted in Livingston-Little, Economic History of North Idaho,

84-85.

9. Ibid., 85.

10. Ibid., 85-86; Rickard, History of American Mining, 320.

11. Livingston-Little, Economic History of North Idaho, 86-88.

12. Ibid., 87.

13. Ibid., 90-93.

14. Rickard, History of American Mining, 321–22. A similar story, ostensibly told by Kellogg, is given in *The Autobiography of John Hays Hammond*, 2 vols. (New York: Farrar Rinehart, 1935), 1:187–88.

15. Rickard, History of American Mining, 322.

16. Spence, Mining Engineers and the American West, 1-2.

17. Ibid., 155.

18. Ibid., 170-71.

19. Ibid., 10-11; Rickard, History of American Mining, 337.

20. Beal and Wells, History of Idaho, 2:75-78.

21. Livingston-Little, Economic History of North Idaho, 82.

#### CHAPTER 16

1. Beal and Wells, History of Idaho, 1:440.

2. Ibid., 440-42.

3. Limbaugh, Rocky Mountain Carpetbaggers, 165.

4. Beal and Wells, History of Idaho, 1:568-70.

5. Idaho World (Idaho City), as quoted in Owens, "Pierce City Incident," 9 and passim.

6. Ibid., 12-13.

7. Beal and Wells, History of Idaho, 1:594.

8. Ibid.

9. Ibid., 1:596.

10. Rafe Gibbs, Beacon for Mountain and Plain: Story of the University of Idaho (Moscow: University of Idaho, 1962), 16-17.

#### CHAPTER 17

1. Arthur Hart, "Community Identity," 34.

2. Victoria Croft, "Saturday Specials on Jordan Creek," *Idaho Yesterdays* 5 (Winter 1961-62):17. The following paragraphs are based on this source.

3. Ibid., 18.

4. Hicks, "The Significance of the Small Town," 159.

5. Leonard J. Arrington, "The Promise of Eagle Rock: Idaho Falls, Idaho, 1863–1980," *Rendezvous: Idaho State University Journal of Arts and Letters* 18 (Spring 1983):2–17.

6. Agnew, "Idaho Pioneer of 1864," 45.

7. West, The Saloon on the Rocky Mountain Frontier, xiv.

8. Ibid., 148-49.

9. Ibid., 12, 95.

10. Ibid., 61; Donaldson, Idaho of Yesterday, 113-20.

11. Agnew, "Idaho Pioneer of 1864," 44.

12. Hawley, History of Idaho, 1:594.

13. Ibid.

14. Ibid., 1:594-95.

15. Ibid., 1:596-97.

16. Donaldson, Idaho of Yesterday, 203.

17. Quoted in Ezra J. Poulsen, Joseph C. Rich, Versatile Pioneer on the Mormon Frontier (Salt Lake City: Granite Publishing Co., 1958), 301-2.

18. Donaldson, Idaho of Yesterday, 211-13.

Generated on 2013-11-19 17:41 GMT / http://hdl.handle.net/2027/mdp.39015032840459

19. Ibid., 214-20.

20. Mark Wyman, "Frontier Journalism," Idaho Yesterdays 17 (Spring 1973):30-36. See also Oliver Knight, "The Owyhee Avalanche: The Frontier Newspaper as a Catalyst in Social Change," Pacific Northwest Quarterly, 58 (1967):74-81.

21. These paragraphs are based on Sherilyn Cox Bennion, "Ada Chase Merritt and the Recorder: A Pioneer Idaho Editor and Her Newspaper," *Idaho Yesterdays* 25 (Winter 1982):22-30. See also Bennion's Equal to the Occasion: Women Editors of the Nineteenth-Century West (Reno and Las Vegas: University of Nevada Press, 1990).

22. This section borrows heavily from Attebery, Building Idaho, passim.

23. Ezra J. Poulsen, "Parisian Life... Western Style," Idaho Yesterdays 8 (Spring 1964):2-9.

24. Based on Arthur Hart, "Community Identity in Small Town Idaho," 34-35.

25. Attebery, Building Idaho, 41-42.

26. Ibid., 71.

27. Hine, The American West: An Interpretive History, 254. See also Thomas Bender, Community and Social Change in America (New Brunswick, N.J.: Rutgers University Press, 1978); Don Harrison Doyle, The Social Order of Frontier Community: Jacksonville, Illinois, 1825–1870 (Urbana: University of Illinois Press, 1978); and Dean L. May and Jenny Cornell, "Middleton's Agriminers: The Beginnings of an Agricultural Town," Idaho Yesterdays 28 (Winter 1985):2–11.

28. Beal and Wells, History of Idaho, 2:45.

29. William Henry Gibbs, Personal Journal, 1886–1904, manuscript, LDS Church Archives, Salt Lake City, Utah, 49.

#### CHAPTER 18

1. Dubois, The Making of a State, 180.

2. Quoted in Lauterbach, "A Plentitude of Senators."

3. Wallace Press, February 21, 1891, quoted in Lauterbach, "A Plenitude of Senators," 8.

4. In 1890 neither Lewiston nor Moscow was as large as Mont-

pelier, Idaho's only town besides Boise with a population of more than 1,000.

5. A copy of the act is given in McConnell, Early History of Idaho, 318-24.

6. Emma Edwards Green, "Description of the Idaho State Seal," Idaho Historical Society Reference Series No. 61.

7. William Budge, leading Mormon in Bear Lake Valley, estimated 25,000 persons of Mormon antecedents in Idaho, which would have been about 28 percent of Idaho's 1890 population. A church membership compilation of that year listed 15,167 active Mormons in Idaho's four southeastern counties. Of course there were others scattered throughout the state. The 20,000 figure seems reasonable.

8. Codman in the National Democrat, September 17, 1890, as published in Deseret Weekly 41 (July 5, 1890):37-38.

9. Sandpoint News, October 21, 1904.

10. Lewiston Tribune, October 25-26, 1904.

11. Hawley, History of Idaho, 1:237.

12. Duniway's address, given July 16, 1889, is published in her autobiography, *Path Breaking*, 130–43, and in *Idaho Yesterdays* 34 (Summer 1990):21–27.

13. Minute Book, Equal Suffrage Association, 21; also Beeton, Women Vote in the West, 127.

14. Cited in Beeton, Women Vote in the West, 132.

15. Ibid. See also Emmeline B. Wells, Diary, January 19, 1897, Brigham Young University Library.

16. Larson, "Woman's Rights in Idaho," 19; Rebecca Brown Mitchell, "Glimpses From My Life," *Snake River Echoes* 3 (1974): 63-65.

17. Quoted in Beal and Wells, History of Idaho, 2:98.

18. Quoted in ibid., 2:103-4, and Hawley, History of Idaho, 1:572.

#### CHAPTER 19

1. Ketchum Keystone, July 15, 1893, as quoted in Gaboury, "The Stubborn Defense," 5.

Digitized by Google

NOTES

2. Idaho World, September 19, 1893, as quoted in Gaboury, "The Stubborn Defense." 7.

3. Schwantes, "Law and Disorder," 11.

4. Ibid., 12.

5. In this and the following paragraphs I am relying heavily on Schwantes, "Law and Disorder," 10-15, 18-26.

6. Gaboury, Dissension in the Rockies, passim.

7. Beal and Wells, History of Idaho, 2:221.

8. I have closely followed the recitation given in Hawley, History of Idaho, 1:244-56. An excellent treatment is Jensen, Heritage of Conflict, 72-87.

9. See "The Idaho Trials," in Jensen, Heritage of Conflict, 197-218.

#### CHAPTER 20

1. The U.S. Census definition at the time classified as urban people living in towns of 2,500 or more inhabitants. Thus rural included not only those living in country towns and on scattered farms, but also those in small mining camps.

2. See Wanda Ricks Wyler, Thomas E. Ricks: Colonizer and Founder (Provo, Utah: M. C. Printing, 1989).

3. Louise Morgan Sill, "The Largest Irrigated Tract in the World," *Harper's Weekly* 52 (October 17, 1908):11; Kingsbury, *Bucking the Tide*, 45-115.

4. Carter, ed., Pioneer Irrigation, 262-65.

5. Lovin, "The Carey Act in Idaho," 127, 132-33.

6. Quoted in Perry, "Arrowrock Dam is Built," 16.

7. John A. Widtsoe, Dry Farming: A System of Agriculture for Countries Under a Low Rainfall (New York: The Macmillan Co., 1910).

8. James W. Davis and Nikki Balch Stilwell, Aristocrat in Burlap: A History of the Potato in Idaho (Idaho Falls: Idaho Potato Commission, 1975), especially 1-43.

9. George Yost and Dick d'Easum, *Idaho: The Fruitful Land* (Boise: Syms-York, 1980), 1-8.

10. Luther Burbank, Harvest of the Years, 1927.

11. John Gunther, Inside U.S.A. (New York: Harper & Brothers, 1947), 114.

12. Charles F. Saylor, Methods and Benefits of Growing Sugar Beets, U.S. Department of Agriculture Circular 11 (Washington, D.C.: Government Printing Office, 1904), 24; Charles F. Saylor in U.S. Department of Agriculture, Special Report on the Beet-Sugar Industry in the United States (Washington: Government Printing Office, 1898), 169, 184.

13. See Leonard J. Arrington, "Science, Government, and Enterprise in Economic Development: The Western Beet Sugar Industry," Agricultural History 41 (January 1967):6-13.

14. Beal and Wells, History of Idaho, 1:422-39.

15. The story of the race is told in Hidy, et al., Timber and Men, 250-51.

16. Quoted in ibid., 254.

17. Ibid., 258.

Digitized by Google

532

### INDEX

Aberdeen-Springfield Canal, 479 Aberdeen Valley Land Development Company, 485 Ada County: founding of, 220, 426; farms in, 332 Ada Elmore Corporation, 237 Adams, Charles Francis, 329, 331 Adams, John, 328 Adams, William, 328 Admission movement, 375-77, 379, 420 Adventures of Captain Bonneville, The (Irving), 106 African-Americans, 397-98 Agnew, Frances, 391, 392 Agnew, James D., 391-92 Agriculture: crop, 472-76; depression and, 450; exporting, 332; growth of, 286, 419, 471-73, 485; missionaries and, 135; railroads and, 323, 419; research in, 428, 460; state seal and, 427 Ainslie, George, 370, 396 Ainsworth, John C., 243

Alder, Alfred, 264 Alder Gulch, 249; gold discovery at, 194 Altithermal Period, 31 Alturas Lake, 12 Amalgamated Sugar Company, 492 American Board of Commissioners for Foreign Missions, 124, 129 American Falls Canal and Power Company, 480 American Falls Dam, 12, 480; building, 483 American Fur Company, 72, 91, 96, 106; Astor and, 90; Charbonneau and, 80; Ogden and, 98 American Sugar Refining Company (ASR), 489, 492 American Water Works and Guarantee Company, 478 Anderson Ranch Reservoir, 12 Andrus, Cecil, xvi, 171 Andrus, Milo, 171 Annexation, 375, 376; opposition to, 370-71 Anthony, Susan B., 435

533

Digitized by Google

Bannock County, 396

Anti-Mormonism, 174-75, 367-72, 379-80, 419, 421, 440, 459; end of, 431, 432; support for, 375 Applegate, Jesse, 149; emigration journal of, 147 Archaic Period, 26, 31; peoples of, 28, 29 - 30Architecture, 386, 401-7 Arikaras, 91, 99 Arrapeen, 172 Arrastras, 236, 237-38 Arrington, Ken, xix Arrowrock Dam, 12, 482, 483, 500 Ashley, William Henry, 87, 90, 101, 102; rendezvous and, 99, 100 ASR. See American Sugar Refining Company Astor, John Jacob, 92-94, 98; American Fur Company and, 90; Pacific Fur Company and, 91 Astoria (Irving), 91 Athey, Eunice Pond: women suffrage and, 436 Atlanta District, quartz mining in, 249 Attebery, Jennifer Eastman, 401 Aulbach, Adam: on senatorial elections, 424 - 25Austin, Judith, xix Austin, Mark, 490 Balderston, William: women suffrage and, 434, 436 Ballard, David, W., 247-48, 288, 290, 393; as territorial governor, 294 Bancroft, Hubert Howe, xviii; on Lyon, 223 Bank of California, failure of, 291 Banks: closing of, 291, 450, 453; regulating, 209 Bannack City: founding of, 194, 329; hospital in, 394 Banner District, quartz mining in, 249 Bannock, 100, 305, 347, 514n4, 524n4; ancestors of, 26; Bonneville and, 107; description of, 45-46; early references to, 514n4; emigrants and, 150, 167, 168, 297; massacre by, 159; missionaries to, 169; Mormons and,

Bannock Stake Academy, 390 Baptiste the Iroquois, 103 Baptists, 388 Barber Lumber Company, organization of, 499-500 Baring Brothers, failure of, 449 Barnard, Ezra, 176, 278 Barrett, Gwynn (Glen), xix Bartleson, John, 151; biography of, 145 Barton, C. A., 500 Barton, Louise L., 428 Basin and Range region, xvi Bassett, Wilbur F.: gold discovery by, 186 Battle of Bear River, 159, 267-68; justification of, 270 Battle of Santa Ana, First Idaho Regiment and, 438-40 Beachy, Hill, 189, 217-20, 247 Beal, Merrill D., 108; on vigilantes, 224 Bear Hunter, 267, 268 Bear Lake, 12; Mormon settlement at, 272 Bear Lake Cooperative, 292 Bear Lake County, 396; founding of, 261, 426; Mormon control of, 379 Bear Lake Democrat, 396 Bear Lake Stake Academy, 390 Bear Lake Valley: culture in, 390-91; economy of, 293; settlement of, 271-75, 277 Bear River, 11, 277; Frémont at, 142 Bear River Massacre, 267-68, 271; justification of, 270 Bear River Range, 9 Beatty, E. T., 241 Beatty, James H.: Coxey's Army and, 455 Beaverhead County, Mont., 214 Bellamy Nationalist Clubs, 456 Bellevue: culture in, 350; telephones for, 349 Bellevue Herald, 399 Bennett, Thomas W., 369, 370; as territorial governor, 294-95 Bennington, founding of, 273 Benson, Ezra T., 275 Benton, Thomas Hart, 142 Bernard, Reuben F., 304, 305

and, 105. See also Shoshoni-Bannock Bickel, Paul, 477

### Digitized by Google

175, 176, 177; religion for, 122;

skirmishes with, 303-4; trappers

Bidwell, John, 151; biography of, 145 **Big Camas Prairie**, 13 Big-Game Hunters, 26, 30-31, 32; campsite of, 25; migration of, 27-28; projectile points of, 28 Big Hole Range, 9 Bighorn Crags, 9 Big Lost River, 13, 16 **Big Salmon Forest**, 172 Billings, Frederick, 325 Bingham County, 396; canals in, 476; founding of, 426; reclamation in, 480 Birds, types of, 15 Bison drives, remains of, 28 Bitterroot Range, 8, 25 Bitton, Davis, xix Black Eagle, 122; death of, 123 Blackfeet, 49, 71, 81, 88, 104; Mackenzie and, 95; McDonald and, 96-97; threat from, 108; trappers and, 105, 106 Blackfoot, 103; beet sugar factory at, 491 Blackfoot Irrigation Ditch, 476 Blackfoot Range, 9 Blackfoot Reservoir, 12 Blackfoot River, 103 Blacks. See African-Americans Blaine, James G.: admission and, 422; Mormons and, 430 Blake, Dennis, 353 Blake, True, 353 Bland-Allison Silver Purchase Act, 293, 294 Blockhouses, 402 Bloc voting, discontinuation of, 429-30 Bloomington, founding of, 273 Blue Lakes, irrigation at, 477 Blue Sky laws, 459 Blue Springs Range, 9 Board of Regents, U of I and, 378 Bogus Basin, 202 Boise, 215-16; beginnings of, 196-97; as state capital, 421 Boise Anti-Chinese League, 374 Boise Basin, 209, 220, 223; Chinese in, 253, 374; emigrants in, 297; gold discovery in, 194, 197-98, 200; growth of, 210; mining in, 195, 203, 231-35, 240, 249, 473; population of, 196, 210; sawmills in, 495

Boise City Assay Office, 405-6 Boise County, founding of, 214, 426 Boise County Courthouse, 406 Boise Land and Water Company, irrigation by, 474 Boise Market, 406 Boise, Nampa, and Owyhee Railroad, 491 Boise News(Idaho City): on Boonville, 241-42; publication of, 196 Boise Payette Lumber Company, 500 Boise Project, 481, 482-83 Boise Range, 9 Boise River, 11, 197; irrigation from, 473. 482 Bonners Ferry Lumber Company, problems for, 498 Bonneville, Benjamin Louis Eulalie de, 87, 109, 110; exploration by, 106-8; Native Americans and, 107 Boonville, development of, 241-42 Booth, J. E., 400 Booth, John Wilkes, 222 Borah, William E., 425, 430-33, 460, 500; Davis trial and, 494; direct elections and, 459; on Dubois, 432; labor dispute and, 462; Steunenberg prosecution and, 464; women suffrage and, 436, 437 Boundaries, setting, 367-68, 374-75 Bowen, Thomas W.: as territorial governor, 294 Boyce, Edward, 460 Bradley, Frederick W., 357, 358 Brady, James H., 480 Brady Canal, 480 Brayman, Mason: as territorial governor, 295-96, 331 Bridger, Jim, 99, 100, 112, 128 Brigham, John Warren, 377, 378 Brisbin, J. S., 351 Brosnan, Cornelius J., xviii Brown, Charles O., 496-97 Brown, Nat, 496-97 Browning, Jonathan, 170 Brumback, Jeremiah, 395 Bruneau River, water from, 473 Bruneaus, 297 Bruneau Treaty, signing of, 298 Bryan, D. C., 244 Bryan, William Jennings, 331, 396, 457

Buchan, William, 393 Buchanan, James, 173, 178, 214 Budge, William, 431, 530n7 Buffalo Horn, 304 Buhl, growth of, 478 Buhl, Frank, 477 Bullion: culture in, 350; telephones for, 349 Bullion Beck and Champion Mine, 358 Bunker Hill and Sullivan Mining Company, 242, 353-56; decline of, 450; mining engineers at, 356-58; Spanish-American War and, 439; strike against, 460-62 Bunn, William M., 371, 372 Burbank, Luther: potatoes and, 486-87 Burch, Albert, 357 Bureau of Indian Affairs, 300 Bureau of Reclamation, 478. See also **Reclamation Service** Burley, beet sugar factory at, 492 Burnett, Peter H., 146 Burns, John H.: irrigation and, 473 Burnzell, Fred, 386-87 Butler, Isabelle, 399 Byron, William, 397-98 Cabinet Gorge, 6 Cache Valley, 166, 260, 368; dividing, 261; economy of, 293; Mormons in, 330; Native Americans in, 266, 270; settlement of, 180, 262-65, 274-75, 277; supplies from, 315 Cache Valley Tithing Office, 269-70 Caetani, Gelasio, 358 Caldwell Tribune, 461 California and Montana Transportation Company, 318 California Trail, 11, 151, 153, 157; emigrants on, 152; shortcuts on, 155 California Volunteers, 266, 268 Call, Chester, 330 Callahan, Warren: Wood River mines and, 347 Camas Prairie, 47, 105, 235; Bannock on, 304; Clark at, 75; description of, 13, 14; opening of, 472 Cameahwait, 71, 72, 73, 172, 515n7 Camels, 314; story about, 250-52 Campbell, Clara: election of, 438 Camp Chopunnish, 78

Camp Connor, 152 Camp Douglas, 266, 267 Camp Floyd, 179, 261 Camp Stevenson, 438 Canals, 332; digging, 474-75, 476, 481. See also Ditches; Irrigation Canton, John, 353 Cantonment Loring, 152 Carey Act: Idaho and, 476-80; sugar beet cultivation and, 488 Cariboo Trail, camels on, 251-52 Caribou Mountain: gold on, 346; mining at, 291 Caribou Range, 9 Carson, Kit, 128, 142 Cartee, Lafayette, 237, 238 Carter, George P., 353 Cascade group, precursors of the Nez Perce. 32 Cascade Reservoir, 12 Cass, Lewis, 324 Cassia County: founding of, 426; irrigation in, 477; Mormon settlements in, 330 Cassia Stake Academy, 390 Castle Peak, 9 Cataldo, Joseph M.: mission work of, 133 Catholic missionaries, 131, 133-35, 165 Catley, Henry, 305 Catt, Carrie Chapman, 246; women suffrage and, 436 Cattle industry, 465, 492-94 Cayuses, 96; diseases of, 128-29; mission to, 125, 165 Centennial Range, 9 Center Branch Ditch, 476 Chadwick, Joseph, 277 Charbonneau, Jean Baptiste (Pomp, Pompey), 67, 73, 81; American Fur Company and, 80 Charbonneau, Toussaint, 67, 71, 72, 80 Chicago, Milwaukee, and St. Paul Railroad, 499; electrification of, 334; Mullan Road and, 156 Child labor, laws regulating, 438, 458 Child rearing, Native American, 40-43, 51-52 Chinese: campaign against, 373-74; disenfranchisement of, 421; mining

by, 252-54, 285, 350; population of, 294; railroad building by, 326 Chittenden, J. A., 245 Christianity, spread of, 121-23, 388 Churches, 386, 405; frontier, 388-89 Church of Jesus Christ of Latter-day Saints. See Mormon Church; Mormons Church of Jesus Christ of Latter-day Saints Public Works, 263 Citizens' groups, 223-24 City of Rocks, 12-13, 152, 153 Civil War, 209, 237; impact of, 225, 285-86 Clagett, William H., 420, 424; Yellowstone National Park and, 395 Clark, George Rogers, 65-66 Clark, John, 370 Clark, S. H. H., 319 Clark, William, 80, 122, 123, 515n3; biography of, 65-66; death of, 81; exploration by, 8, 71, 73-74, 78 Clark Fork Valley, 11; formation of, 6 Classen, James, 233 Clay, H. H., 378 Clayton Antitrust Act, 459 Clearwater District, 190, 191, 200-201, 209-11; growth of, 210 Clearwater Mission, 263 Clearwater Mountains, 8, 9 Clearwater Plateau, 14 Clearwater River, 10, 11 Clearwater Timber Company, 497, 498 Clement, Victor, 357 Clements, Louis, xix Cleveland, Grover, 351, 376, 429, 457, 462; Sherman Act and, 450-51 Clifton, founding of, 275 Coates, Larry, xix Codman, John, 429 Coeur d'Alene (steamer), 354 Coeur d'Alene Lake. See Lake Coeur d'Alene Coeur d'Alene mines: discovery of, 351-60; labor dispute at, 458, 460-64 Coeur d'Alene Mining War, 351, 360 Coeur d'Alene Mission of the Sacred Heart, 132, 133; building of, 402 Coeur d'Alene Nugget, 399 Coeur d'Alene Range, 8 Coeur d'Alene Record, 399

Coeur d'Alene Reservation, Sacred Heart Mission and, 133 Coeur d'Alene River, 11; mining at, 345 Coeur d'Alenes, 38, 54, 184; ancestors of, 26; living conditions for, 39; marriage among, 43; mission to, 122, 131, 132, 165; population of, 37 Coffin, Frank R.: election of, 423 Colonel Wright (steamer), 188 Colter, John, 76, 81, 90, 91 Columbian Exposition, Idaho exhibit at, 428-29, 440, 496 Columbia Plateau, 6, 8, 14 Columbia River, 6, 10, 11, 210; British decline along, 113; exploration of, 92; fur traders on, xvii Columbia River Fishing and Trading Company, 109 Columbia Territory, 221; proposal for, 369 Colville Reservation, 38, 303 Comish, Hannah, 264 Community, 385-86; assistance from, 291-92; symbols of, 407-8 Compromise of 1850, 166 Comstock, Henry Thomas Page, 235, 236, 237; recovery methods of, 240 Confederates, 193; influence of, 287, 290; Radical Republicans and, 288 Confederate Star mine, 237; production at, 236, 238-39 Connor, Patrick E., 266, 269, 279; Bear River Massacre and, 267-68 Constitutional conventions, 420 Constitutional amendments, 460 Continental Divide, 314; exploration of, 67, 68 Cook, James, 95 Cooke, Philip St. George, 80 Cooper, J. T., 353, 354 Cooperatives, Mormon, 291-93 Corbett Slough, 476 Corbin, D. C., 333, 354 Corbridge, Charles, 479 Corcoran, Paul: arrest of, 463 Corinne, Utah, 314; supplies from, 315 Corps of Discovery. See Lewis and Clark expedition Counties, founding of, 425-27 County courthouses, 406

Cowen, Israel Burr, 192

### Digitized by Google

Cox, Emma, 398 Coxey, Jacob S., 452-55 Coxey's Army, 452-55, 458; imprisonment of, 456, 457 Craig, William, 112, 128, 259, 260 Crampton, Charlotte, 246 Craters of the Moon, 12, 25 Crazy Horse, 302 Creighton, Edward, 318 Crime of '73, 287, 451 Crook, George, 298-99, 304 Crow Indians, 49 Crowder, David, xix Crystal Falls Cave, 13 Crystal Ice Cave, 13 Cub River and Worm Creek Canal, 474 Culture, 350, 390-91; development of, 407-8; Mormon, xv Cumming, Alfred, 173 Cunningham, Thomas, 178 Curtis, Edward J., 351, 396; women suffrage and, 433 Curtis, Edward L., 351 Custer, George Armstrong, 304 Custer County: founding of, 426; gold rush to, 370 Dams, building, 478, 479, 482. See also Reservoirs; Various dams by name Dancing, 407-8 Daniels, William B., 217 Darrow, Clarence: Steunenberg murder and, 464 Davis, Jackson Lee "Diamond Field Jack": trial of, 494 Davis, Jefferson: camels and, 250 Day, Eugene, 355 Day, Harry, 355 Day, Henry L., 355 Dayton, founding of, 277 Deadwood, quartz mining at, 249 Deary, William, 498, 499, 500 Deep Creek Range, 9 Defenbach, Byron, xviii Democrats: Mormons and, 430; Populists and, 457; silver issue and, 452, 456; statehood and, 419 Denkmann, F. C. A., 495 Dent, F. T., 158 Depression, 334, 440, 449, 453, 456; agriculture and, 450; banks and, 450

Dernham, Henry, 377, 378 Deseret News, 261 Desert Culture, hallmarks of, 31 Desert Land Act, 472 De Smet, Pierre Jean, 141, 145; mission work of, 131-34 DeVoe, Emma Smith: women suffrage and, 436 DeVoto, Bernard: Lewis and Clark expedition and, 82; on Sacajawea, 515-16n10 Dewey, Edward Henry, 491 Dewey, William Henry, 198, 491 Dewey Palace Hotel, Nampa, 491 Diamond Peak, 9 **Diamond R Fast Freight and Express** Company, 318 Dillon, Sidney, 318-21; Oregon Short Line and, 322 Dinosaurs, 5 Disciples of Christ, 388 Discovery Bar, gold at, 198 Disenfranchisement, 420-21, 430-31, 433. See also Women suffrage Ditches, digging, 476. See also Canals; Irrigation Divorce, 296-97, 390 Doctors, 386, 388, 392-94 Domestic Medicine (Buchan), 393 Donaldson, Thomas C., xviii, 391, 395, 397-99 Doniphan, mining at, 348 Dorion, Marie Aiowe, 91, 92, 93 Dorion, Pierre, 91, 92, 93 Dorsey, Peter, 305 Doty, James Duane, 269 Drama clubs, 408 Drips, Andrew, 112 Drouillard, George, 66, 68, 71, 90 Drugstores, 387, 393 Dry farming, 485 Dubois, Fred T., 225, 324, 371, 373, 375, 376; admission and, 379, 420, 421, 422-23; anti-Mormonism of. 431, 459; Borah on, 432; Idaho election act and, 430; senatorial election and, 424; Smoot and, 431-32, 433 Duffus, Alexander, 491 Duniway, Abigail Scott, 421; women suffrage and, 434-35, 436 DuRell and Moore general store, 386

### Digitized by Google

Dutch John, execution of, 223 Dutch Reformed Church, 388 Dworshak Dam, 12 Eagle Rock and Willow Creek Canal Company, 474 Earle, C. C. A., 353 Early Big-Game Hunting period, 26 East Bannack District: miners at, 193; population of, 210, 221 Easton, Stanly A., 358 Eaton, John H., 113 Eccles, David: beet sugar factories and, 492; Wood River mines and, 349 Edgerton, Sidney, 217 Edmunds Anti-Polygamy Act, 371 Education, improvement of, 459. See also Schools; Teachers Edward Rutledge Timber Company, 498 Egin, founding of, 328 Elk City, decline of, 221 Elk Horn, gold production at, 233 Elk Horn Meat Market, 400 Elks Lodges, 406 Elmore, mining at, 235-36, 239 Elmore, Ida, 247 Elmore County, founding of, 426 Emigrants' Guide to Oregon and California, The (Hastings), 146 Emigrants: estimated numbers of, 151, 152; massacres and, 160; Native Americans and, 148, 150-51, 157-59, 297; provocations by, 55. See also Migration Empire State Company, 461 Engineers, 392, 481; mining, 356-58 Ensign, Francis E., 394-95 Environment, concern for, 12 Episcopalians, 388 Equal Suffrage Association, 434, 436 Ermatinger, Francis, 112 Etulain, Richard W., xix Evening Capital News, on American Falls Dam, 483 Evolution mine, quartz mining at, 352 Extended families: Native American, 40-41, 45-46; prehistoric, 29-30

Fairview Miners' Union, 247 Fallon, Martin, 296–97 Fallon, Mary, 296–97

Farmers' Cooperative Ditch, 474 Farmers: loans for, 457; Mormon, 331-32, 380; water for, 473 Farming, 392; development of, 291, 331-33, 486-87; dry, 485 Farnham, S. B., 237, 238, 239 Farnham, Thomas Jefferson: on Payette, 103 - 4Farnum, Mrs. A. E. M., 428 Farrow, E. S., 305 Federal Reserve Act, 459 Federal Trade Commission Act, 459 Fenn, Stephen S., 396; Columbia Territory and, 369; election of, 370 Ferries, 156, 250 Festivals, 386, 408 Fielding Academy, Paris, 390 Figgins, Daniel W., 439 Filer, growth of, 478 Fink, Mike, 99 First Idaho Regiment of Infantry Volunteers, 438-40 Fisher, Joseph C., 328 Fisher, Vardis, 328 Fish Haven, founding of, 273 Fishing, 15-16; early, 29, 32; missionaries and, 170; Native American, 40-42, 47, 48, 50 Fitzpatrick, Thomas "Broken Hand," 109, 145, 146; scouting by, 142 Flathead Reservation, Mont., 37, 172 Flatheads, 38; Bonneville and, 107; emigrants and, 167; mission to, 122, 123, 131, 132, 165 Floods: ancient, 25; prehistoric, 6-7 Florence, 216, 221 Florence District, promise of, 193 Fogus, D. H.: mining by, 242-48 Fohl, Theodore, 496 Foote, R. E., 396 Ford, Pat, 189 Ford, Thomas, 296 Foresters, buildings by, 406 Forest fires, 501 Forestry, growth in, 471, 472 Forests: ancient, 4, 5, 14-17; debate over, 10 Forest Service, 9-10, 501 Forney, J. H.: labor dispute and, 462 Fort Baker, building, 245 Fort Boise, 143, 144, 518n23;

description of, 106, 109, 110, 402; Hudson's Bay Company and, 196; McKay and, 112; Oregon Trail and, 111 Fort Boise, US Army post, 152, 247, 248, 289, 305, 455 Fort Bridger, 155, 178 Fort Hall, 143, 149, 152, 168, 518n23; abandonment of, 153; description of, 106, 110-11, 402; Oregon Trail and, 111, 112; Wyeth and, 109; Brigham Young at, 172 Fort Hall Indian Reservation, 45, 306, 324; Bannock at, 303; establishment of, 269: Utah and Northern across, 319-20 Fort Henry, 90, 91, 92, 99, 100 Fort Lemhi, 179 Fort Limhi, 278; missionaries at, 170-71; Mormons at, 260; problems at, 168-72, 174-75, 177-79 Fort Walla Walla, 155 Fourth of July celebrations, popularity of, 408 Fox-Whitten Ditch, 476 Franklin, 272, 274, 277, 314, 329; Mormons in, 260; as mother settlement, 275; near disaster at, 269; potato growing in, 486; railroad to, 316, 318; settlement of, 261, 263-65, 270 Franklin Tithing Office, 264 Fraser, D. M., 373 Fraternal lodges, 406 Frederickson, Lars: on settlement, 275 - 76Free Silver Republicans, Populists and, 457 Freighting, 314-16; charges for, 318, 350, 358, 359 Frémont, Jessie Benton, 142 Frémont, John C., 153, 277; Bannacks and, 514n4; exploration by, 142-45 Fremont County, 396; canals in, 476; water for, 479 Fremont County Sugar Company, 490 French, Hiram T., xviii French, Permeal J.: election of, 438 Fruit, growing, 486 Funerals, Native American, 44-45 Fur trade, 66, 79, 80; development of,

88-90, 93, 95-97, 99, 105; Native Americans and, 54 Gallatin, Albert, 67 Gambling, laws against, 438 Gambrinus mill, 233 Garden City, founding of, 273 Gem mine, dynamiting, 359 Gem union, 461 General Custer mine, 346 General Land Office, 496 General stores, cooperative, 292 Gentile Valley, 368 Geologic history, 2-8, 17 German Reformed Church, 388 Geronimo, 298 Gibson, John P., 250 Glacier Peak, eruption of, 25 Glaciers, 5-6, 24 Goetzmann, William: on mountain men, 101. 113 Gold dust, spending, 201-2 Golden Age, The, 189 Golden Chariot, 247, 248 Gold Hill, mining at, 233, 234 Gold Road, 250, 314 Gold rush, 152, 166, 183, 191, 201, 220, 327, 458; changes from, 213; Native Americans and, 55 Gold standard, 286-87, 450-51, 452, 456 Gonzaga College, 133 Good, G. S., 353 Goodale, Tim, 155 Gooding, Frank R., 493 Good Templars' Hall, 404 Gould, Jav. 318, 331; Utah and Northern and, 319 Goulder, W. A., 201; on Clearwater region, 190, 192 Grangers (Patrons of Husbandry), 369, 456; buildings by, 406 Grant, Richard, 492 Grant, Ulysses S., 129, 287, 294, 296, 327; anti-Mormonism and, 368-69; Indian policy of, 299-300 Grasshopper Creek, gold discovery at, 193, 314 Grasshoppers, infestation of, 169, 171, 173, 274, 276, 278 Gray, John S., 394

Gray, William H., 124 Grazing policy, development of, 494 Great Basin, xvii, 8; prehistoric peoples of, 26, 31 Great Feeder Dam, 475-76 Great Migration, 31, 146 Great Northern Railway, 334 Great Rogue, The. See Rock-i-kae Great Salt Lake, 7, 11, 166; Frémont at, 142 Great Western Canal Company, 476 Great Western Sugar Company, 490 Green, Emma Edwards: state seal by, 427-28 Green, James S., 214 Greenbacks, 201, 202, 203, 246, 286, 452 Grimes, George, 194, 297 Grinnell, George Bird: Northern Pacific and, 326 Gruhn, Ruth, 25 Gunn, John C.: medical book by, 393 Gunn's Domestic Medicine (Gunn), 393 Gunther, John, 487 Haight, Horton D., 178, 179 Hailey: culture in, 350; mining at, 348; telephones for, 349 Hailey, John, 195, 348, 367, 371, 375-77, 423; election of, 369; on Howlett, 289; Mormon support for, 368; stagecoach line of, 156-57 Hailey Gold Belt, 249 Hall, Henry, 109 Hall, S. M., 250 Hammond, John Hays, 358 Hammond, Milton D., 174 Hannon, James, 327 Hansen, growth of, 478 Hansen, John, 477 Harper, F. H., 355 Harriman, W. Averell, 331 Harriman, Edward H., 331 Harriman State Park, birds at, 15 Harrison, Benjamin, 359, 429; admission and, 420, 422 Harroun, Joseph E.: election of, 423 Hart, Eliza. See Spalding, Eliza Hart Hastings, Lansford, 146 Hatch, Lorenzo Hill, 369 Hatzenbeuhler, Ron, xix

Hauser, S. T., 354 Havemeyer, Henry, 489, 490, 492 Hawley, James H., 196, 394, 395; Davis trial and, 494; labor dispute and, 462; mine list by, 346; women suffrage and, 437 Hayden Lake, 12 Hayes, John E., 477 Hayes, Rutherford B., 287-88, 294, 371 Hays, Charles M., 395 Hays and Ray lode, 244-45 Haywood, William D., 460, 463; IWW and, 501; trial of, 464-65 Heal, Israel, 328 Hearst, George, 234; Wood River mines and, 349 Hearst, William Randolph, 234 Heed, Albert, 396 Heitfeld, Henry, 457 Helena Journal, 423 Hells Canyon, 10, 12 Hemingway, Ernest, 1-2, 16 Hemingway, Mary: quote of, 16-17 Hendricks, William D., 320 Henley, John C., 395-96 Henry, Andrew, 87, 90, 99, 100 Henry's Lake, 12, 90 Henry's Lake Range, 9 Hercules Mine, 355, 358, 464 Hevburn, W. B., 353 Hickman, William A., 250 Highwaymen, 189–90 Hill, George Washington, 167; mission work and, 169 Hill, James J., 334 Hine, Robert: on community spirit, 407 History of Idaho (Hailey), 195 History of Idaho (Hawley), 196, 394 History of Idaho Territory, 293 Hog-Em District, 194 Holbrook, Edward D., 225 Holladay, Ben, 195, 250, 278, 314 Homestead Act, 209, 472, 480 Homesteading, 330, 481; railroads and, 335 Hometown spirit, 385-86, 407 Hong Kee & Company, 400 Horses: Cayuse, 129; introduction of, 38, 47, 55, 121

Horsley, Albert E. See Orchard, Harry



Hot Springs Resort, 396 House Committee on Territories, Idaho and, 376-77 Howard, David. See Renton, David Howard, Oliver Otis, 304, 305; campaign of, 300, 302-3 Howell house, 404 How It Was (Hemingway), quote from, 16-17 Howlett, Solomon R., 289, 290 Hudson's Bay Company, 87, 88, 96, 112, 121, 134; expeditions by, 97, 98; Fort Boise and, 196; liquor and, 54; McKay and, 112; Ogden and, 98; Payette and, 103, 104; profit motive of, 113; reorganization by, 106; Snake River brigade of, 109; Thompson and, 88; work and, 105 Hudspeth, Benoni M., 153 Hudspeth's Cutoff, 151 Humbird, John A., 496, 497 Humbird Lumber Company, 498; organization of, 497 Hunt, Frank W.: Diamond Field Jack and. 494 Hunt, Wilson Price, 87, 91, 92, 93 Hunter, J. G., 353 Hunting: migration for, 39; Native American, 38, 41, 47, 48, 50, 52; prehistoric, 24, 28, 30 Huston, Joseph W., 367, 368, 395 Hydraulic mining, 234, 346, 356-57 Hydroelectric power, 10, 481 Ice ages, 6, 25-26 Ice caves, 13 Idaho, meaning of, 214 Idaho (steamer), 189, 215 Idaho Act, passage of, 215 Idaho and Montana fire, 501 Idaho and Oregon Land Improvement Company, 322 Idaho Building (Columbian Exposition), 428 - 29Idaho Canal and Improvement Company, 476 Idaho Canal Company, 476 Idaho City, 211, 215, 235; commercial buildings in, 406; description of,

194, 195–96, 242; hospital in, 394 Idaho City Masonic Hall, 404 Idaho City Odd Fellows Hall, 404 Idaho Company, 237-38 Idaho County, 214; founding of, 213, 215, 426; population of, 472 Idaho Falls, beet sugar factory at, 490, 491, 492 Idaho Free Press, 399 Idaho Land Board, 480 Idaho ledge, discovery of, 235 Idaho Mining and Development Company, 461 Idaho Mining and Irrigation Company, 473, 474 Idaho News, 439 Idaho Populist Party, women suffrage and, 435 Idaho Primitive Area, 9 Idaho Recorder, 399, 400 Idaho State Historical Society, 195 Idaho Statesman, 319, 332; decline of, 450; women suffrage and, 434 Idaho Sugar Company, 490 Idaho Supreme Court: travels of, 421; women suffrage and, 437 Idaho Territory, 223; boundaries of, 368; founding of, 183, 211, 212-15; division of, 217 Idaho Wool Growers Association, 493 Idaho World, The, 399, 407; on Cleveland, 452 Idaho World Building, 406 Idaho Yesterdays, 350 Immigration, railroads and, 334 Independent Order of Odd Fellows, 406-7 Indians. See Native Americans Indian Valley Irrigation Company, 474 Industrial armies. See Coxey's Army Industrial Workers of the World (IWW), 501 Ingram, Elizabeth: women suffrage and, 435-36 Inland Empire, xv Irrigation, 10, 127, 169, 173, 259, 263, 481-82; development of, 331, 332, 471-75; sugar beet, 488, 489. See also Canals; Ditches Irrigation and Colonization Company, 474 Irving, Washington, 91; Bonneville and, 106, 107-8

### Digitized by Google

Irwin, John Nichol, 351, 371 Island Park, birds at, 15 IWW. See Industrial Workers of the World Jackson, David E., 100, 113 Jackson, Nettie Idaho, 215 Jackson Lake, 478, 479 Jane. See Silcott, Jane Jardine, Richard F., 476 Jay Cooke and Company, 290, 324 Jefferson, Thomas, 81; Lewis and Clark and, 65, 82 Jehus, 314 Jennings, Jesse: Danger Cave and, 31 Jesuits, 131, 133; architectural design and, 402; arrival of, 54 Jews, 388 Johns, Laura M.: NAWSA and, 436 Johnson, Andrew, 247; Ballard and, 290 Johnson, Hugh, 305 Johnson, Richard Z., 379, 394 Johnson, Robert E., 141 Johnston, Albert Sidney, 179 Jones, John W., 439 Jordan, Michael, 198, 241, 298 Jordan Creek, gold at, 198 Joseph. See Joseph, Chief; Old Joseph Joseph, Chief, 130, 299, 300; death of, 303; surrender of, 302-3, 526n12 Juliaetta's "Castle," 404 Kalispels, 38, 88; population of, 37 Kaufman, William, 377, 378 Keating-Owen Act, 460 Kelley, Hall Jackson, 108 Kellogg, founding of, 354 Kellogg, Noah S., 353; Bunker Hill and Sullivan Mine and, 355-56 Kellogg Evening News, 399 Kelly, Milton: women suffrage and, 434 Kelly, Mrs. Milton: women suffrage and, 434 Kelton Road, 156-57 Kenney, George A., 392 Ketchum: culture in, 350; mining at, 348; telephones for, 349 Ketchum, David, 347 Kimberly, growth of, 478 Kimberly, Peter, 477 King, Charles, 439-40

King Hill Project, 485 "King of the White Pines, The" (famous tree). 499 Kingsley store, 406 Kinney, John F., 267 Kittemere, 262 Knights of Columbus, buildings of, 406 Knights of Labor, formation of, 456 Kootenai County, founding of, 426 Kootenai River, 11 Kootenay (Kootenai) House, 88 Kuhn, James S., 478, 479 Kuhn, William S., 478, 479 Kullyspell House, 88, 89, 402 Kutenais, 88; ancestors of, 26; living conditions for, 37-38, 39; marriage among, 43; population of, 37; religion for, 121; Thompson and, 89 Labor. See Unions Labor laws, 457, 458 Ladies' Mite, The, 399 Lake Bonneville, 24 Lake Bonneville Flood, 6, 7, 25 Lake Coeur d'Alene, 7, 11, 12; fur trade on, 89; mission to, 131; Native Americans at, 38 Lake Lahontan, 24 Lake Missoula, 6, 24 Lake Pend Oreille, 6, 11; fur trade on, 88 Lakes, 6-7, 10-12 Laketown, founding of, 273 Lake Walcott, 481 Lander, Frederick W.: South Pass and, 155 Lander Emigrant Road, 155, 315 Lane, Clubfoot George: execution of, 223 Lane, Joseph A., 346 Lapwai Mission, 259, 260, 303, 402; closing of, 129, 135 Lapwai Reservation, 300 Last Chance Gulch, gold discovery at, 194 Latah County: agriculture in, 472, 486; founding of, 426-27; population of, 472 Late Period, 26, 31; peoples of, 30 Latter-day Saints. See Mormons Lava Hot Springs, 153

Lawyer (Nez Perce), 216, 299, 516n16 Lawyers, 386, 388, 392, 394-99 Leatherman Peak, 9 Lee, Daniel, 123 Lee, Jason, 103, 110, 123 Lee, Light Horse Harry, 346 Lee Kee Nam, hanging of, 373 Lee Kee Nam and Company, 373 Leesburg, placer mining in, 291 Le Grand Coquin. See Rock-i-kae Leland, Alonzo, 189, 376 Lemhi City, 165 Lemhi County, 165, 396; founding of, 426; gold rush to, 370 Lemhi Drug Company, 400 Lemhi Indian Reservation, 70, 179; Kenney at, 392 Lemhi Pass, 68, 165 Lemhi Range, 9, 68 Lemhi River, 70, 73, 165 Lemhi Shoshoni, 74, 166, 172, 524n4 Lent, William, 233 Lester, Lisle, 246 Lewis, Meriwether, 88, 189; death of, 81; exploration by, 8, 65, 70, 71, 73-74, 75; journal of, 68 Lewis and Clark expedition, 66-67, 72, 74-80, 82, 87 Lewiston, 211, 216; decline of, 221; founding of, 189; as temporary capital, 215 Lewiston Protective Association, 223 Lewiston Teller, 399 Lewisville, founding of, 328 Liberty, founding of, 273, 274 Liberty Lake, 7 Liljeblad, Sven, 37, 306, 514n4 Limhi. See Fort Limhi Lincoln, Abraham, 222, 266, 271, 287, 288, 346, 368, 452; Idaho Territory and, 212, 213, 215, 216 Lindsay, Lute, 397 Lisa, Manuel, 90 Little Lost River, 13, 16 Little Smoky District, quartz mining in, 249 Little Soldier, 266 Livingston-Little, D. E., 131; on gold production, 203 Local-option law, 459 Lode mining, 232, 234, 249, 346

Lolo Creek, 80 Lolo Trail, 8, 73, 74, 78, 79, 88, 122, 302 Looking Glass, 303 Loon Creek, placer mining at, 291 Lost River Range, 9 Louisiana Purchase, 66, 68 Louisville, founding of, 328 Lovin, Hugh T., xix, 480 Lowry, G. C., 218 Loyalty oath. See Test Oath Lucky Peak Reservoir, 12 Lumber industry. See Timber industry Lumber Workers Union (IWW), 501 Luna House, 189 Lutherans, 388 Lyman, founding of, 329 Lynchings, 219, 224 Lyon, Caleb, 247, 321; Bruneau Treaty and, 298; as territorial governor, 217, 220 - 23McBride, George, 176 McBride, John R., 395, 398 McConnell, William J., 222, 224-25, 424, 438, 450, 455; on divorce, 296-97; Test Oath and, 430, 431 McConnell-Maguire Company, failure of. 450 McConville, Edward, 440 McCord, W. E., 496 McDonald, Finan, 89, 103, 113; expedition by, 96-97; on Snake Country, 96-97 McDonald, Scott, 353 McKay, Thomas, 103, 109, 518n23; Fort Boise and, 112 McKenzie, Alexander, 197 McKenzie, John, 197 McKenzie, Robert, 197 McKinley, William, 438, 462; Mormons and, 430 McLoughlin, John, 109, 126, 151 McNear, Tom, 251-52 McParland, James, 463 McPherson, M. M.: on vigilantes, 224 McQuaid, Hugh: camels and, 251-52 Mack, James: gristmill of, 276 Mackay, mining at, 360 Mackenzie, Donald, 87, 92, 103, 113;

Original from UNIVERSITY OF MICHIGAN

career of, 93-95

Maclay, E. G.: Diamond R and, 318 Madison, James, 67 Madison County, 214 Madsen, Brigham, 177, 514n4; on Shoshoni, 266-67 Magic Valley: ancient, 7; water for, 478 Magruder, Lloyd, 217-18; murder of, 219 Malad City, 314; founding of, 275, 279 Malad Range, 9 Malad River, 95 Malad Valley: economy of, 293; Mormons in, 278; settlement of, 180, 277-78 Malheur River, 144 Malheurs, 297 Mammals: early, 5-6, 23, 25-26; modern, 16 Mandans, 67, 81 Manning, George, 428 Marias River, 80 Marriage, Native American, 43-44, 53 Marshall, James, 183 Martin, William, 149 Martineau, James H., 271, 275 Masons, 404; buildings by, 406 Massacre Rocks, 144 Massacres, emigrant, 157-59, 160 Maughan, Mary Ann Weston, 275 Maughan, Peter, 262, 270, 275; Cache Valley and, 261 Medicine, 392-94 Meek, Joseph, 112, 128, 145, 250 Memoirs of the West (Warren), 130 Memorie and Rime (Miller), 193 Menan, founding of, 328 Menan District, irrigation of, 474-75 Mengarini, Gregory, 133 Merchants, 386-87 Merrill, Marriner W., 275, 320 Merritt, Ada Chase, 399-400 Merritt, Henry Clay, 399-400 Merritt, Samuel A., 396 Methodists, 388 Middleton, layout of, 402 Migration: Native American, 39; patterns of, 37; prehistoric, 23-24, 25, 145-47. See also Emigrants Migratory Hunters and Gatherers, 26 Miles, Nelson A., 304; Nez Perce

surrender and, 302-3

Miller, James, 177 Miller, Joaquin (Cincinnatus Heine Miller), 193 Miller, Susanne, 28 Milner, Stanley, 477 Milner Dam, 477, 478, 479, 481 Minear, A. P., 243 Mine Owners Association, 358, 359 Miners, buildings by, 406 Miners Exchange block, 406 Miners Provision Friend, 387 Minidoka Dam, hydroelectric generation at, 481 Mining, 10, 235-36, 285; decline of, 293, 449, 465; gold, 231, 285, 451; growth of, 225-26, 286, 345-47, 356, 419, 472; hydraulic, 234, 346, 356-57; placer, 199-200, 231-35, 241, 291, 345-46, 352; quartz, 231-42, 249, 252, 291, 346, 352; railroads and, 345, 348, 349, 352, 419; state seal and, 427 Mining districts, 194, 261; life in, 191-93, 200-202; rules of, 186-87; supplying, 314 Minnetarees, 67, 71, 72 Minnie Moore mine, 347, 350 Mintzer, O. W., 400 Missionaries: arrival of, 54; Catholic, 131, 133-35, 165; Mormon, 165-80; problems for, 128; Protestant, 134, 135, 165; work of, 79, 80, 126-28 Missions, 131, 401-2 Missouri Fur Company, 90 Mitchell, Rebecca Brown, 389, 438; suffrage work of, 435 Mitchill, Samuel: Lewis and, 82 Monetary policy, 288, 293 Monida Pass, 314 Montana Territory, 211, 217, 221 Montpelier, founding of, 273, 274 Moody, Silas W.: election of, 423 Moore, David, 266 Moose, buildings by, 406 More, J. Marion, 187-88, 520-21n3; Bannack and, 194; death of, 248; mining by, 242, 243, 244, 245, 246 Moreland-Thomas District, water for, 479 Morgan, Dale: on Smith, 102

Digitized by Google

Original from UNIVERSITY OF MICHIGAN 545

Morgan, J. Pierpont, 452 Morgan, Joseph William: women suffrage and, 433 Mormon Church, disincorporation of, 368 Mormons, 70, 135; bloc voting by, 429-30; communities of, 292, 385-86, 403; cooperatives of, 291-93; disenfranchisement of, 372, 379-80, 421, 430-31, 433; farming by, 291, 331-32, 485; in Idaho, 165-80, 368, 530n7; irrigation by, 259; Native Americans and, 262, 265, 267, 269-70; railroads and, 315-16, 323; settlement by, 165-80, 249, 260-63, 270-71, 329-31; Shoshoni and, 265-66, 274. See also Anti-Mormonism; **Reorganized Latter Day Saints** Mormon stakes, 389-90 Morning Star and Oro Fino Gold and Silver Mining Company, 246 Morning Star mine, 241, 242, 243, 245 Morrill Act, 368 Mountain men, 112; legends of, 99, 101; Mormons and, 176 Mountain ranges, 4, 8-10 Mount Borah, 9 Mount Hyndman, 9 Mourning, Native American, 44-45, 53-54 Moyer, Charles A., 460, 463, 464 Muldoon, mining at, 348 Mule-skinners, 314 Mullan, John: military road by, 156, 351-52; at Old Mission, 132-33 Mullan Road, 314; completion of, 155-56 Mullett, Alfred B., 405-6 Murphy, John M., 290 Murray, architecture of, 404-5 Myers, Elijah E., 406 Myers, John J., 153

Nampa, beet sugar factory at, 491, 492 National American Woman Suffrage Association (NAWSA), 435-36 National Banking Act, 209 National Cordage Company, 449 National Grange. See Grangers

National Irrigation Congress, 475 National Progressive Republican League, 459 National Woman's Suffrage Association, 437 Native Americans: living conditions for, 38-43; migration of, 37; white control of, 55 Natural environment, 8-10, 12-13 NAWSA. See National American Woman Suffrage Association Neil, John B., 371 Neilson-Hansen Ditch, 476 Newberg, Julius, 237 Newell, Frederick H., 481 Newell, Robert, 112, 260 Newlands Act, 480, 488 New Northwest, The: women suffrage and, 434 Newspapers, 386, 388, 399-401 New York and Idaho Gold and Silver Mining Company, 237, 239 New York and Owyhee Mill Company, 245 New York Canal, 474 New York Christian Advocate and Journal, 123 Nez Perce, 8, 49, 54, 73, 259, 305; ancestors of, 26, 32; battle with, 133, 300, 302-4; Bonneville and, 107; Clark and, 75-76; education for, 122, 123, 126, 128; emigrants and, 168, 297; gold rush and, 191, 192; Lewis and Clark and, 79; living conditions for, 39, 40-43; Mackenzie and, 95; missionaries to, 78, 123, 132, 165, 169, 519n19; Mormons and, 174, 175, 176, 177; population of, 37, 130-31; relations with, 299; Spaldings and, 124-25, 130; territory of, 38; treaty with, 184, 216, 223 Nez Perce County, 214; agriculture in, 472; division of, 426; founding of, 213, 426; population of, 472 Nez Perce News, 399 Nez Perce Prairie, 14 Nez Perce Reservation, 130 Nez Perce Trail, 194

Nez Perce War, 302-4; Cataldo and, 133

## Digitized by Google

Nicollet, Joseph N., 142 Oneida Stake Academy, 390 Noble, G. A., 130 Noble, Hattie: election of, 438 Noh, Laird, xvii No Horns on His Head, 123 Nonpartisan leagues, 458 Normal schools, 428, 440 Northern Fremont peoples, 31, 32 Northern Pacific, 290, 313, 316, 321, 333, 334, 457; agriculture and, 472; bankruptcy of, 450; building of, 324-27; Coxey's Army and, 453; mining and, 345, 352, 461; Mullan Road and, 156; timber and, 495-98; Utah and Northern and, 320 Northern Paiute, 32, 45, 304, 524n4; ancestors of, 27; culture of, 46, 49-53, 54; emigrants and, 150; population of, 37. See also Paiute Northern Shoshoni, 32, 265 North Idaho: boundary reform for, 367-68; population of, 360, 472-73 Northland Pine Company, 498, 500 North Side Land and Water Company, 478 North Side Project, 478, 479, 481 North West Company, 72, 91, 93, 94, 96, 112, 121, 402; Ogden and, 98; Payette and, 102; Thompson and, 88 Northwestern Shoshoni, 265, 267, 524n4; massacre of. 267-69 Northwestern Stage Company, 398 Nyssa, beet sugar factory at, 492 Oakley, architecture of, 404 **Oakley Cooperative Mercantile** Institution, 179 Oakley Dam, 479 Odd Fellows, 404; buildings by, 407 Ogden, Peter Skene, 87, 100, 103, 108, 113; Bannacks and, 514n4; expeditions by, 98-99, 105 Old Fort Boise, 95 Old Joseph, 130, 299; death of, 300 Old Mission, 132-33 Oliver, John, 246 Omnibus bill, 419, 420 Oneida County, 261, 396; founding of, 220, 260, 279, 368, 426 **Oneida Salt Works Company**, 155

Opera houses, 408 OR&N. See Oregon Railway and Navigation Company Orchard, Harry, 461, 463-64 Orchard projects, 486-87 Oregon and California Railroad, 321 Oregon City Argus, 130 Oregon City Statesman, on Oro Fino, 190 Oregon Lumber Company, 349, 492 **Oregon Railway and Navigation** Company (OR&N), 321-22, 325-26 Oregon Short Line (OSL), 235, 292, 313, 370, 483, 492; branch lines of, 333; building, 152-53, 157, 320, 321-24; impact of, 334; mining and, 345, 347, 348, 349; potato market and, 486; settlements along, 329-30; sheep and cattle industry and, 493; timber and, 495 Oregon Short Line and Utah Northern Railway Company, 322-23 Oregon Steam Navigation Company, 191, 242, 243, 245, 321 Oregon Steamship Company, 321 Oregon Territory, xvi; Idaho and, 210; migration to, 151, 167 Oregon Trail, 11, 92, 113, 148, 157; emigrants on, 151; forts along, 111; shortcuts on, 155; using, 152-53 **Oregon-Washington Railway and** Navigation Company, Mullan Road and, 156 Organic Act, 212, 216, 260 Oro Fino, 188, 242, 243; life in, 190, 191, 200 Oro Fino Lyceum and Debating Club, 192 Oro Fino Mining District, 186-87, 188, 241 OSL. See Oregon Short Line Otter-Van Orman train, massacre of, 158 - 59Overland Stage Line, 195 Ovid, founding of, 273 Owen, John, 176; on emigrant massacre, 159 Owyhee Avalanche, 399; on Chinese miners, 252-53

Owyhee County, founding of, 426 Owyhee District, 198-99, 223; growth of, 210; mining in, 249, 473; population of, 210; quartz ledges in, 239-40; wages in, 238 **Owyhee Mountains**, 9 Owyhee River, water from, 473 Owyhees (Hawaiians), 94, 95 Owyhee Semi-Weekly Tidal Wave, 399 Owyhee War, 247, 248 Pacific Fur Company, 91, 93, 102 Pacific Northwest Quarterly, xviii Page, William, 218, 219, 220 Paiute, 51; religion of, 122. See also Northern Paiute Palisades Lake, 12 Palouse Country, 29 Palouse Hills, 8, 14; gold claims in, 472 Palouse River Lumber Company, 499 Panhandle. See North Idaho Panic of 1873, 291, 292, 294, 318, 324, 472 Panic of 1893, 449 Paris, 329; architecture of, 404; layout of, 402; opera house in, 408; settling of. 272 Park, John W., 187 Parker, founding of, 328 Parker, Samuel: mission work of, 123 - 24Parkinson, Samuel R., 262, 264 Parks, Samuel C., 217 Parsons, John, 479 Parsons Ditch. 476 Patrons of Husbandry. See Grangers Paul, beet sugar factory at, 492 Paul, Almarin B.: mining by, 240-41 Paul of Wurttemberg, Prince, 80 Payette, Francois, 87, 102-4, 144 Payette-Boise Project, 482-83 Payette Lake, 12 **Payette Lumber and Manufacturing** Company, 500 Payette River, 11, 103; water from, 473 Pearlman, J. M., 387 Peck, Henry, 278 Peck, O. O., 353, 354 Pend d'Oreilles, 38, 54, 88; ancestors of, 26; living conditions for, 39, 43;

population of, 37; religion for, 121 - 22Pend Oreille-Kootenai District, timber in. 497 Pend Oreille River, 11 People's Party, 430, 456 Perrine, Ira B., 331; financial support from, 477, 478, 479 Perris, Frederick, 272 Peterson, F. Ross, xix Peterson, Jack, xix Pettibone, George A., 463 Philadelphia and Reading Railroad Company, 449 Philadelphia Mining and Smelting Company, 348, 349 P. H. Michael's cigar factory, 450 Phyllis Canal, 474 Pierce, Elias Davidson: gold discovery by, 130, 183-84, 186, 191 Pierce City, 186, 190, 191, 260; anti-Chinese incident in, 373-74; decline of, 221; miners in, 188 Pinkham, A. J.: election of, 423 Pinkham, Joseph, 454 Pinney's bookstore, 406 Pioneer Day, 408 Pioneer mill, 233 Pittsburgh and Idaho Gold and Silver Mining Company, 238, 239 Placerville, mining at, 194-95 Plummer, Henry, 189-90, 224, 522n12 Pocatello, Chief, 278, 324; attack by, 159 Pocatello Herald, 450 Poe, James W., 395 Point, Nicolas, 131; churches by, 132 Polygamy, 53, 373, 379, 433; amnesty for, 431; cessation of, 429; disenfranchisement for, 371, 421; opposition to, 379-80 Pomeroy, Francis, 274 Poole, John R., 328 Poorman mine, 244-45, 246, 353, 354-55, 356 Population, growth of, 2, 313, 335, 419, 471 Populists: reforms by, 456-57; silver and, 451; strength of, 458; weakening

Original from UNIVERSITY OF MICHIGAN

of, 458; women suffrage and, 435

Portneuf (Frenchman), 98 Portneuf Range, 9 Portneuf River, Frémont at, 143 Potatoes: growing, 471, 486-87; railroads and, 335; research on, 485-87 Potlatch Forests, Inc., 498 Potlatch Lumber Company, 498-99 Pound, Ezra, 331, 350 Pound, Homer, 331, 350 Power County, reclamation in, 480 Prehistoric residents, 7, 8; adaptation by, 32; migration of, 23-24, 25, 26 Prentiss, Narcissa. See Whitman, Narcissa Prentiss Presbyterians, 134, 165, 388 Preston, William B., 316, 328, 396 Prichard, A. J., 352 Prickett, Henry E., 396, 397 Priest Lake, 7, 12 Progressive movement, xvii, 458-60 Prohibition, 435; local-option, 459; WCTU and, 434 Prospecting. See Mining Protestant missionaries, 134, 135, 165 Providence Mission, 389 Public utilities, regulation of, 459 Purnell, Shem, 264 Purvine, William, 194 Quartz, mining, 231-42, 249, 252, 291, 346, 352 Rabbit Skin Leggins, death of, 123 Radical Republicans, 287-89, 294, 368, 371, 379, 420-21; Confederate Democrats and, 288. See also Republicans Radical Utah anti-Mormon Ring, 371 Railroads, 313-14, 319; agriculture and, 323, 419; decline of, 452; immigration and, 327, 334, 335, 403; mining and, 345, 348, 349, 352, 419; Mormons and, 315-16, 323; transcontinental, 313, 314, 315, 321. See also Various railroads by name Range warfare, 494

Rathdrum, churches in, 405

- Rathdrum Prairie, 6
- Ravalli, Antonio: architectural design and, 132, 402

Raymond, Rossiter W.: on Chinese, 253 Reclamation, 459, 465, 476-80; federal, 480-85 Reclamation Act. 485 Reclamation Service, 332, 478, 479, 481-83, 485, 500. See also Bureau of Reclamation Redfish Lake, 12, 25 Red River Settlement, Canada, school at. 122 **Red Warrior properties**, 237 Reece, William, 479 Reed, John, 93, 266, 520n3 Reed, Simeon G., 242, 354, 357, 358 Rendezvous, 80, 112, 123, 124, 517n18; description of, 99, 100, 101, 105, 109; end of, 106 Renton, David, 218 Reorganized Latter Day Saints (RLDS), 278-79. See also Mormons Republicans, 370; election of, 423; Mormons and, 430, 431; split in, 456; statehood and, 419. See also **Radical Republicans; Silver** Republicans **Reservation Canal**, 476 Reservations. See Various reservations by name Reservoirs, 12; building, 480. See also Dams Reuben (Nez Perce), 188 Rexburg, founding of, 180, 329 Riblett, Frank, 477 Rich, Charles C., 261, 271-74, 396 Rich, Joseph C., 261, 396-97, 431 Richards, Emily S., 435; women suffrage and, 436 Richards, Franklin D., 263, 328 Richards, Harry, 250 Richardson, Albert D.: on Owyhee District, 239; on War Eagle, 242 Richardson, Benjamin, 316 Richardson, Joseph, 316, 319; Utah Northern and, 318 Rickard, T. A., 356-57 Ricks, Thomas E., 179, 270, 320, 329, 475 Ricks Academy, 390

Rigby: beet sugar factory at, 491; founding of, 329

River of No Return. See Salmon River Rivers, 10-12, 13 **Riverside Canal**, 474 **RLDS.** See Reorganized Latter Day Saints Road agents, 218, 224-25 Robbins, George C., 233, 245 Robbins, Orlando, 248 Roberts, Edward, 331 Roberts, George H.: election of, 423 Robertson, Frank, 330 Robertson, William, 330 Robidoux fur brigade, 80 Robie, Albert H., 259-60 Rock-i-kae, 168 Rocky Bar, 209, 245 Rocky Mountain Fur Company, 96, 106, 109, 145, 260 Rocky Mountain Missions, 133, 134 Rocky Mountains, xv, xvi, 4, 8 Rodeos, 408 Roosevelt, Theodore, 331, 439; grazing policy and, 494; National Progressive Republican League and, 459 Rose, Orson, 176 Ross, Alexander, 100, 113, 514n4; expedition by, 97-98; on Snake Country, 94 Rossi, Alexander, 260 Roumain (Romain), James, 218 Round Valley, settlement of, 275 Ruby City, 241, 242, 244; life in, 245-46, 387-88 Rupert, electric heat in, 482 Rushville, founding of, 275 Russell, Osborne, 112 Rutledge, Edward, 497, 498. See also Edward Rutledge Timber Company Sacagawea, 67, 77, 80, 81, 172, 515n9, 515-16n10; biography of, 71-72, 73, 74 Sacramento Daily Union, 290 Sacred Heart Mission, 131, 132, 133; building, 402 Sagwitch, 267, 268, 270 St. Charles, founding of, 273, 274

St. Mary's Mission, 133; founding of, 131 St. Michael's Episcopal Church, 405 Saleesh (Salish) House, 89 Salem, founding of, 329 Salish Indians, 133 Salmon District, growth of, 210 Salmon Odd Fellows Hall, 404 Salmon River, 10, 11; prehistoric residents of, 26 Salmon River Mission, 165-80; closing of, 179, 278; growth of, 174; Ricks and, 475 Salmon River Range, 9 Saloons, 391-92; Sunday closing for, 438 Samaria, settlement of, 279 Sanderson, James, 262 Sandpitch, 267 Sandpoint Lumber Company, 497-98 Save Idaho forces, 375 Sawmills, 495, 498. See also Timber industry Sawtooth City, mining at, 346 Sawtooth National Recreation Area, 12 Sawtooths, 6, 9; prehistoric, 25 Sawtooth Wilderness Area, 11 Scheffler, S. L.: arrest of, 455; Coxey's Army and, 453, 454 Schools, 386, 388-90; dances at, 407; normal, 428, 440. See also Education; Taxes Schwantes, Carlos, xix Scranton, John H., 189 Seavy, John, 397 Sebree, Howard: canal by, 474 Second Ward building (Rexburg), 405 Senate Committee on Territories, Idaho and, 375 Senators, election of, 423-25, 459, 460 Settlements, 385-86, 401-2; expansion of, 327-55, 480; missionaries and, 135; Mormon, 179-80; railroads and, 327 Seven Devils mines, 9, 333, 360 Seven Devils Volcanoes, 2 Seymour, Almeda, 353

Saint Maries River (St. Maries), 11

Shaffer, Lyman, 194

Digitized by Google

St. John, settlement of, 279

Saint Joe (St. Joe) River, 11

Original from UNIVERSITY OF MICHIGAN

Generated on 2013-11-19 17:41 GMT / http://hdl.handle.net/2027/mdp.39015032840459

Sheepeaters, 347, 514n4, 524n4; fight Silver City Amateur Theatrical with US Army, 305-6; Mackenzie and, 95 Sheep industry, 465, 492-94 Shelley, beet sugar factory at, 491 Sherman Silver Purchase Act. 450-51. 452 Shields, M. J., 377 Shoshonean culture, end of, 32 Shoshone County: elections in, 212, 213; founding of, 190, 212, 214, 426; population of, 360 Shoshone County District Court, labor dispute and, 462-63 Shoshone Falls, 10, 29, 330-31 Shoshone Falls and Other Western Wonders (Adams), 331 Shoshone Ice Cave, 13 Shoshoni, 79, 265, 272, 305, 514n4; ancestors of, 26, 30-31; attacks by, 159, 278; description of, 45-47; emigrants and, 150, 167, 168, 297; Lewis and Clark and, 70-71, 73; Mackenzie and, 95; marriage among, 53; massacre of, 267-68, 271; missionaries to, 122, 169; Mormons and, 175, 176, 177, 265-66, 274; treaty with, 223. See also Various Shoshoni tribes by name Shoshoni-Bannock, 51, 52, 135, 324, 524n4; attack by, 267; culture of, 46-49; Mormons and, 174; mourning rituals among, 53-54; population of, 37; territory of, 45-46. See also Bannock Shoup, George L., 421, 424; appointment of, 420; election of, 423; as senator, 425 Shoup's Rangers, 439 Shriners, buildings by, 406 Silcott, Jane, 184, 186, 520n1 Silent City of Rocks. See City of Rocks Silver, 293-94; free coinage of, 451, 452; price of, 286-87; recovery of, 240-41, 243 Silver City, 241, 244, 245-46; Chinese in, 253, 254; growth of, 386-87; mining at, 360; Owyhee War and, 248

Association, 246 Silver City Masonic Hall, 404 Silver City Meat Market, 386 Silver City Restaurant, 387 Silver rallies, 451-52 Silver Republicans, 431, 456. See also Republicans Simmonds, A. J., xix, 271 Simpson, G. F., 250 Simpson, George, 113; mission school by, 122 Sims, Dean Robert, xix Singiser, Theodore Frelinghuysen, 370-71 Single-Tax Clubs, 456 Skelton, Henrietta: WCTU and, 435 Small and Colby Lumber Company, 450 Smart, Thomas S., 262 Smith, Aleck C., 217 Smith, Asa B.: on Spalding, 128 Smith, C. DeWitt, 222 Smith, Harvey Walker "Kentucky," 372 Smith, Jedediah S., 87, 97-100, 113; career of, 102, 103 Smith, John Calhoun, 186, 188 Smith, Joseph, III, 279 Smith, Nathan: gold discovery by, 345 Smith, Thomas S., 168, 175-79; colonization by, 167 Smith-Lever Act, 460 Smith Prairie, 47 Smoky Range, 9 Smoot, Reed, 431-32, 433 Snag. See Tio-van-du-ah Snake Indians, 104, 297, 524n4; attack by, 157; missionaries for, 123 Snake River, 10, 13; ancient, 7; irrigation from, 474, 477-78; pioneer description of, 149-50 Snake River brigade, 109 Snake River Plain, 14, 31; environment of, 10-11; Frémont on, 143-44; Native Americans on, 45; prehistoric residents of, 26, 27, 28, 29; transportation on, xvii Snake River Range, 9 Snake River Valley, 14; agricultural boom in, 473; emigrants in, 150; fur

trade in, 93; population of, 10; irrigation in, 474 Snake River Valley Ditch, 476 Snake River Valley Sugar Company, 490 Snake War of 1866-68, 298 Soda Springs, 279 South Boise, 245; arrastras in, 237-38; quartz mining, 236, 240, 249; stamp mills in, 237, 239; wages in, 238 Southern Pacific, Coxey's Army and, 453 South Pass, 100, 102, 113; Frémont at, 142; Lander and, 155 South Side Project, 479, 482 Sow-woo-koo. See Rock-i-kae Spalding, Eliza (daughter), 126, 127 Spalding, Eliza Hart, 184, 402; character of, 127; death of, 129; diary entry of, 124-25 Spalding, Henry Harmon, 111, 112, 134, 141, 184, 402; anti-Catholicism of, 135; character of, 127; criticism of, 128; death of, 129; mission work of, 124-26; potato growing by, 486; quote of, 126-27; sawmill of, 495 Spalding Mission, 130, 166 Spanish-American War, 439, 440, 458 Spanish Frank, execution of, 223 Spear, James P., 239 Spence, Clark, xix, 350 Splawn, Moses, 194 Spokane Chronicle, 453 Spokane Floods, 6, 25 Spokane Garry, 122 Spokane House, 89, 105 Spokane River, 11 Spokanes, 38, 122 Stage service, 195 Stalker, Alexander, 369 Stamp mills, 232-33, 235-45, 248, 291; state seal and, 427 Standifer, Jefferson J., 297 Stanley Lake, 12 Stansbury, Howard, 278 State Board of Land Commissioners, irrigation and, 479 State Board of Pardons, "Diamond Field Jack" and, 494 State flower, 429 Statehood, 376-77; applying for, 380,

419, 420; identity and, 408

State legislature, first, 423 State of Deseret, 166 State seal, 427-28 Stearns, John A., 428 Stephens-Murphy party, 152 Steunenberg, Frank, 438, 440, 494, 500; death of, 463; miners strike and, 461-63 Stevens, Isaac I., 299, 324; at Old Mission, 132-33 Stevens, Thaddeus, 287 Stevenson, Edward A., 380, 421; anti-Chinese agitation and, 373-74; constitutional convention and, 420; olive branch bill and, 378 Stewart, William Drummond, 80, 109 Stewart, William M.: Save Idaho and, 375 Stockraising, 492–94 Stoddard, Judson, 278 Stories of Idaho, xviii Stout, Hosea, 396 Strahorn, Carrie: on culture, 350 Straughan, Mrs. Joseph C., 428 Strikes, miners, 246-47, 350-51 Stuart, William Drummond. See Stewart, William Drummond Sublette, Milton, 109 Sublette, William L., 100, 105, 109, 113 Sublette Cutoff, 153 Sublette Range, 9 Suffragists. See Women suffrage Sugar beet blight, 492 Sugar beet manufacture, 487-92 Sugar City, 490; beet sugar factory at, 491; founding of, 329 Sullivan, Cornelius, 354 Sullivan, John L., 354 Sullivan mine, 353-55. See also Bunker Hill and Sullivan Mining Company Summit District, organization of, 191 Sunshine Mine, 353 Sun Valley, 14, 331 Swanson, Ken, xix Sweet, Lon D., 487 Sweet, Willis, 377; Council Bill No. 20 and, 378; election of, 423 Swinton, Heidi, xix

### Tabernacles, 404

Creative Commons Attribution-NonCommercial-ShareAlike / http://www.hathitrust.org/access\_use#cc-by-nc-sa

Digitized by Google

Taft, William Howard, 459 Tagi, 272 Tarbet, T., 270 Taxes, 502; income, 457, 459, 460 Taylor, John, 328 Taylor Grazing Act, 494 T. C. Early firm, failure of, 450 Teachers, 392. See also Education; Schools Teachers colleges. See Normal schools Telephones, 349 Teller, Henry, 327 Territorial capital, 406 Territorial enabling act, 420 Territorial legislature, 214 Test Oath, 288, 289, 372, 379, 433; enforcement of, 421, 430; repeal of, 429, 431; Supreme Court and, 290, 422 Teton, founding of, 329 Tetons, xv, 91 Tevanitagon, "Old Pierre," 97 Thatcher, Moses, 316 Theater groups, 408 Thomas, Preston, 264 Thompson, David P., 113, 121; career of, 87-88; liquor traffic and, 89; as territorial governor, 295 Thousand Springs, 13 Three Island Crossing, 144; problems at, 149 Threshing, 173 Tiger mine, 353, 354, 356 Timber industry, 14-17; economic importance of, 494-502; growth of, 465, 471-72; state seal and, 427 Timothy, 184, 216 Tio-van-du-ah (Snag), 172, 178 Tithinghouses, 291, 292 Too-hul-hul-suit, 300, 303 Toponce, Alexander, 315, 330 Town-and-country relationship, 386-92 Towns, 385-86; growth of, 502; life in, 392 Townsend, John K .: on Fort Hall, 111 Trappers, 99, 100-105, 107 Treaty of 1846, 210 Treaty of Box Elder, 270, 271 Tuekakas. See Old Joseph Tukuarika, 305

Turrish, Henry, 498, 499, 500

Twain, Mark: on silver recovery, 241 Twin Falls, beet sugar factory at, 492 Twin Falls Land and Water Company, 477 Twisted Hair, 76, 78, 516n16 U&I. See Utah-Idaho Sugar Company U&N. See Utah and Northern Railway Uinta Mountains, 11 Umatilla Indian Agency, 158, 304, 305 Umatillas, 306 Union Pacific, 316, 319, 321, 322, 323, 329; bankruptcy of, 450; Coxey's Army and, 453, 454, 455; mergers with, 318 Unions: buildings by, 406; miners', 460-61; organizing, 457 United Orders, 292 United States Corps of Topographical Engineers, 142 **United States Department of Agriculture** (USDA), on sugar beet manufacture, 488-89 United States Department of Labor, Borah and, 460 United States House of Representatives, Idaho and, 214, 376-77 United States Supreme Court, Test Oath and, 290, 422 University of Idaho (U of I): agricultural experiment station of, 485; establishing, 378, 440, 428 Unruh, John, 148 U of I. See University of Idaho Updyke, David: lynching of, 224 Upper Snake River Valley, irrigation in, 474 Upper Wood River Mining District, 451 USDA. See United States Department of Agriculture Utah and Northern Railway (U&N), 250, 315-20, 323, 325, 328, 329, 370, 475; impact of, 334; mining and, 345; Native Americans and, 319-20 Utah Central Railroad, 315-16, 318 Utah Expedition, 173-74, 175 Utah-Idaho Sugar Company (U&I), 490, 491, 492 Utah Northern Railroad, 313, 316, 318 Utah Southern Railroad, 316, 318 Utah Sugar Company, 489, 490

Original from UNIVERSITY OF MICHIGAN 553

1

Utah Territory, 166; women suffrage in, 435 Utility companies, cooperative, 482

Vanderwood, A. W., 278 Victor, founding of, 329 Victor, Frances Fuller, 223 Victor Company, 237, 239 Vienna, mining at, 346 Vigilantes, 190, 223-25 Village Improvement Society, 389 Village life, 390-92 Villard, Henry, 243, 321, 325, 327, 333; railroad building by, 326 Virginia City, 218, 220; gold discovery at, 194; population of, 210, 221 Volcano District, quartz mining in, 249 Volcanoes, 5-6 Vollmer, John, 352 Waddingham, Wilson, 237, 238, 239 Wade, R. H., 241 Wagon trains, 145-50, 153, 155, 157 Waiilatpu mission, 125, 166, 260 Walgamott, Charles S., 331 Walker, Joseph Reddeford, 152 Walker, William, 123 Wall, Enos, 348-49

Wall, Ellos, 348-49
Wallace, David, 222
Wallace, Lew, 222
Wallace, William H., 220, 222, 225; Magruder murder and, 219; as territorial governor, 215, 216, 217
Walla Walla, 211; Native American assembly at, 299
Wallowa, 300

Ward, Alexander, 157-58

Wardner, Jim, 353; on Bunker Hill and Sullivan Mine, 355–56

War Eagle Mountain, 241, 242; ledges on, 243; mining on, 240, 248

Warren, Eliza Spalding: on Spalding Mission, 130

Warren, James, 193

- Warrens District, 193; Chinese in, 253; quartz mining in, 249
- Washakie, 270, 272, 524n4; treaty with, 269
- Washington County, founding of, 426 Washington, Idaho, and Montana Railway Company, 499

Washington Territory, 184, 211, 215; founding of, 210; Idaho and, 210, 426; problems for, 203; supplies from, 314 Waterfowl migration, 15 Water rights, 476-80 Watson Slough, 476 Wayne, Anthony, 66 WCTU. See Women's Christian Temperance Union Weber, John, 100 Weber Jack, 270 Weir, Hugh W., 421-22 Weiser River, 11; water from, 473 Weisers, 297 Welch, Fountain, 176 Wells, Emmeline B.: women suffrage and, 435 Wells, Merle, xviii-xix, 108, 376; on Dubois, 459; on vigilantes, 224 Wells Fargo, 314, 387 West, John, 397 West Coast Lumberman's Association, 501 Western Emigration Society, 145 Western Federation of Miners (WFM), 460; Coeur d'Alene labor dispute and, 462-63; discrediting of, 464 Western Idaho Sugar Company, 490 Western Shoshoni, 32, 524n4 Weston, 276; founding of, 275 Weyerhaeuser, Charles, 499 Weyerhaeuser, Frederick, 497, 498, 499; lumber interests of, 495, 496 WFM. See Western Federation of Miners Whiskey Bill, execution of, 223 White, Elijah, 146 White Bird, 300, 302 White Cloud peaks, 9 White Indians, attacks by, 159-60 White Knob, 9 Whitman, Blanche, 436 Whitman, Marcus, 111, 112, 128, 141, 145, 146, 260; emigrants and, 149; mission work of, 123-24, 125; murder of, 129 Whitman, Narcissa Prentiss: mission work of, 124, 125; murder of, 129, 135

Whitney: beet sugar factory at, 492; Fourth of July in, 408

Digitized by Google

#### INDEX

Whitney, Asa, 321 Widtsoe, John A., 485 Wiley Ophir Company, 236 Wilford, founding of, 329 Wilkes, Charles: expedition by, 141-42; on Spalding, 127 Willey, Norman B., 423, 425 Willing, George M., 214 Wilson, Charles, 352 Wilson, "Doc": gold discovery by, 345 Wilson, James H., 479 Wilson, Woodrow, 459 Wilson Butte Cave, 25 Wisconsin Log and Lumber Company, 498-99, 500 Wislanaeqa, 184 Wobblies. See Industrial Workers of the World Women: election of, 438; exploitation of, 458 Women's Christian Temperance Union (WCTU), 389; prohibition and, 435; women suffrage and, 434 Women's Relief Society, 403, 435 Women suffrage, 421, 427, 433-38, 440; adoption of, 433; WCTU and, 434. See also Disenfranchisement Woodmansee, Charles, 249 Woodmansee, Joseph. 249 Wood River District, 345, 451, 477; discovery of, 347-51; Eccles and, 349; growth of, 370; Hearst and, 349; strike at, 351

Woodruff, Wilford, 429

Woods, Melvina, 435, 436, 437-38 Work, John, 113; Bannacks and, 514n4; career of, 105-6 World War I, 483-84; progressives and, 460 Wright, Mary A.: election of, 438 W. W. Cole's Colossal Shows, 350 Wyeth, Nathaniel J., 87, 112, 123, 518n23; career of, 108-11 Yakimas, 305; relations with, 299 Yankee Fork, quartz mining on, 346 Yankee Lode, 353 Yellowstone Park, 10, 81, 395; Nez Perce in, 302 Yellowstone River, 80 York (Clark slave), 81 Young, Brigham, 166, 177-79, 271, 272, 316; Bear Lake Valley and, 274; Cache Valley and, 261; at Fort Limhi, 171-72; in Franklin, 263-64; Indian policy of, 265-66; mission work of, 135; railroads and, 315; Utah Expedition and, 173-74 Young, Helen, 436 Young, John W.: Utah Northern and, 316 ZCMI. See Zion's Cooperative **Mercantile Institution** Zion's Cooperative Mercantile Institution (ZCMI), 292

Ziph, Herman, 392

Generated on 2013-11-19 17:41 GMT / http://hdl.handle.net/2027/mdp.39015032840459 Creative Commons Attribution-NonCommercial-ShareAlike / http://www.hathitrust.org/access\_use#cc-by-nc-sa

Original from UNIVERSITY OF MICHIGAN 555

Digitized by Google

#### **ABOUT THE AUTHOR**

LEONARD J. ARRINGTON was born on a farm in Twin Falls County, Idaho, about two miles south of Shoshone Falls, and attended public school in Twin Falls. At Twin Falls High School he majored in agriculture, was national first vice president of the Future Farmers of America, earned the American Farmer degree with a project that featured Rhode Island Red chickens, and was a member of the state-champion debate team.

Arrington did his undergraduate work at the University of Idaho, where he majored in economics, was a member of the student government, and continued as a debater. He graduated with high honors in 1939 and was elected to Phi Beta Kappa. He later earned the Ph.D. in economics from the University of North Carolina.

As a professor of economics at Utah State University, he maintained enormous interest in Idaho history. An active member of the Idaho State Historical Society, he has written several articles for its journal, *Idaho Yesterdays*, and has often spoken to groups on aspects of Idaho history. In addition to prizewinning biographies of David Eccles, Charles C. Rich, Brigham Young, and others, he has written more than a dozen books on western American history.

Arrington owns an irrigated farm east of Twin Falls. He received an honorary Doctor of Humanities degree from the University of Idaho in 1977 and is an honorary alumnus of that institution. He has served as president of the Western History Association, Agricultural History Society, and Pacific Coast Branch of the American Historical Association. He is a fellow of the Society of American Historians.

Digitized by Google

Original from UNIVERSITY OF MICHIGAN

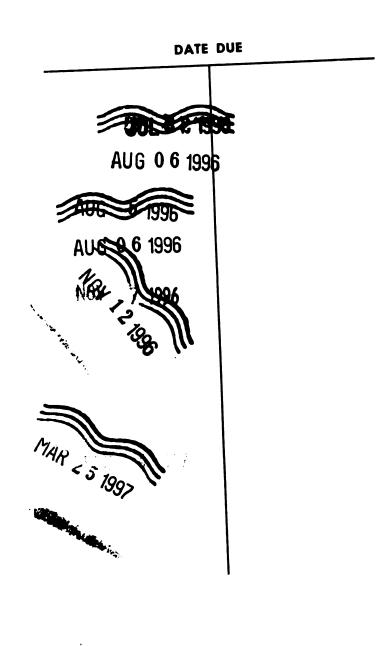
\_

·

Digitized by Google

.

# THE UNIVERSITY OF MICHIGAN



Digitized by Google